Rezoning Application: 23-0902

Zoning Hearing Master Date: 12/18/2023

BOCC Land Use Meeting Date: 2/13/2024



Development Services Department

1.0 APPLICATION SUMMARY

Applicant: Noralva Santosa

FLU Category: R-6

Service Area: Urban

Site Acreage: +/- 1.61 acres

Community Plan Area: Wimauma

Overlay: Wimauma Downtown Overlay

Request: Rezone from AS -1 to RSC-6.



Introduction Summary:

The owner of the property is requesting a rezoning to permit a subdivision of the property into two residential lots. The current zoning district Agricultural – Single Family (AS-1) requires a minimum lot size of 43,560 square feet, whereas the proposed zoning district Residential – Single Family Conventional – 6 (RSC-6) permits a minimum lot size of 7,000 square feet. Single-family residential development is not required to comply with the Wimauma Downtown Overlay requirements.

Zoning:	Existing	Proposed	
District(s)	AS-1	RSC-6	
Typical General Use(s)	Single-Family Residential/Agricultural	Single-Family Residential (Conventional Only)	
Acreage	+/- 1.61 acres	+/- 1.61 acres	
Density/Intensity	1 dwelling unit (du) / gross acre	6 du / gross acre	
Mathematical Maximum*	1 dwelling unit	9 dwelling units	

^{*}number represents a pre-development approximation

Development Standards:	Existing	Proposed	
District(s)	AS-1	RSC-6	
Lot Size / Lot Width	43,560 sf / 150'	7,000 / 70'	
Setbacks/Buffering and Screening	50' Front	25' Front	
	50' Rear	25' Rear	
	15' Sides	7.5' Sides	
Height	50′	35'	

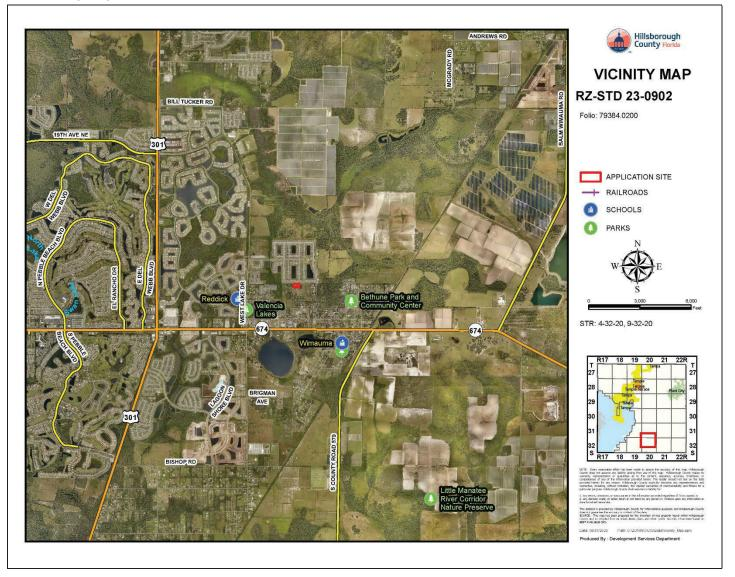
Additional Information:		
PD Variation(s)	None requested as part of this application.	
Waiver(s) to the Land Development Code	None requested as part of this application.	

Planning Commission Recommendation:	Development Services Recommendation:
Consistent	Approvable

Case Reviewer: Michelle Montalbano

2.0 LAND USE MAP SET AND SUMMARY DATA

2.1 Vicinity Map



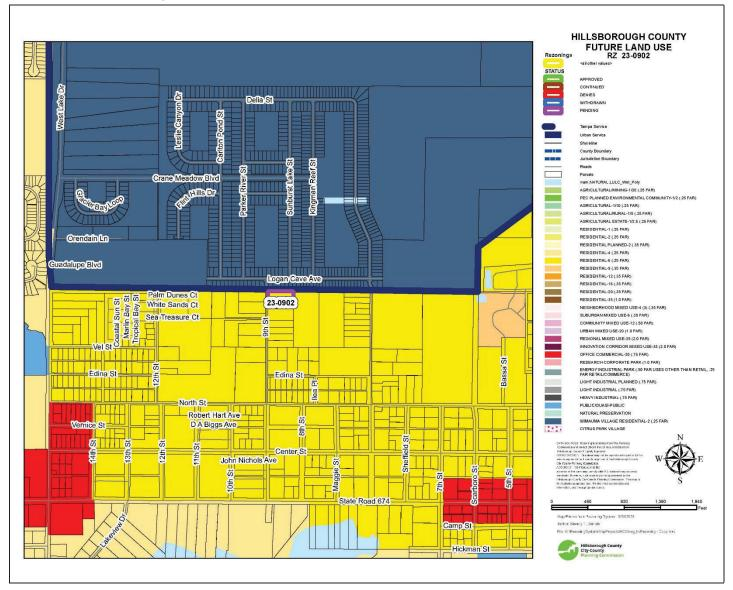
Context of Surrounding Area:

The project site is located in Wimauma, a suburban community in south Hillsborough County. The majority of the surrounding area consists of single-family residential uses with varying densities. Directly abutting the property to the east, and in several properties to the south, is a Planned Development approved for a churches, parks, and single-family development. Commercial activity is clustered to around a mile south of the site along State Road 674.

Case Reviewer: Michelle Montalbano

2.0 LAND USE MAP SET AND SUMMARY DATA

2.2 Future Land Use Map



Subject Site Future Land Use Category:	R-6
Maximum Density/F.A.R.:	6 DU per GA / 0.25 FAR
Typical Uses:	Residential, suburban commercial, offices, multi-purpose, mixed-use development

ZHM HEARING DATE: December 18th, 2023 BOCC LUM MEETING DATE: February 13th, 2024

Case Reviewer: Michelle Montalbano

2.0 LAND USE MAP SET AND SUMMARY DATA

2.3 Immediate Area Map



Adjacent Zonings and Uses				
Location:	Zoning:	Maximum Density/F.A.R. Permitted by Zoning District:	Allowable Use:	Existing Use:
North	PD 19-0093	2 DU / GA	Single-Family Residential	Single-Family Residential
South	RSC-2 MH	2 DU / GA	Single-Family Residential (Conventional/Mobile Home)	Single-Family Residential
East	PD 92-0367	6 DU / GA or maximum .25 FAR	Church, RV Park, Community Residential Home, Single-Family	Vacant
West	AS-1	1 DU / GA	Single-Family Residential, Agriculture	Single-Family Residential (Mobile Home)

ZHM HEARING DATE: BOCC LUM MEETING DATE:	December 18 th , 2023 February 13 th , 2024	Case Reviewer: Michelle Montalbano		
2.4 Proposed Site Plan	(partial provided below for size	e and orientation purposes. See Section 8.0 for full site plan)		
N/A				

APPLICATION NUMBER:

RZ-STD 23-0902

APPLICATION NUMBER:	RZ-STD 23-0902	
ZHM HEARING DATE:	December 18 th , 2023	
BOCC LUM MEETING DATE:	February 13 th , 2024	Case Reviewer: Michelle Montalbano

3.0 TRANSPORTATION SUMMARY (FULL TRANSPORTATION REPORT IN SECTION 9.0 OF STAFF REPORT)

Adjoining Roadways (check if applicable)				
Road Name	Classification	Current Conditions	Select Future Improvements	
9 th Street	County Local - Urban	2 Lanes ⊠ Substandard Road □ Sufficient ROW Width	☐ Corridor Preservation Plan☐ Site Access Improvements☐ Substandard Road Improvements☐ Other	

Project Trip Generation □ Not applicable for this request					
	Average Annual Daily Trips A.M. Peak Hour Trips P.M. Peak Hour Trips				
Existing	15	3	1		
Proposed	110	8	10		
Difference (+/-)	+95	+5	+9		

^{*}Trips reported are based on net new external trips unless otherwise noted.

Connectivity and Cross Access Not applicable for this request				
Project Boundary	Primary Access	Additional Connectivity/Access	Cross Access	Finding
North		Choose an item.	Choose an item.	Choose an item.
South		Choose an item.	Choose an item.	Choose an item.
East		Choose an item.	Choose an item.	Choose an item.
West		Choose an item.	Choose an item.	Choose an item.
Notes:				

Design Exception/Administrative Variance ⊠Not applicable for this request				
Road Name/Nature of Request Type Finding				
	Choose an item.	Choose an item.		
	Choose an item.	Choose an item.		
Notes:				

4.0 Additional Site Information & Agency Comments Summary			
Transportation	Objections	Conditions Requested	Additional Information/Comments
☐ Design Exception/Adm. Variance Requested☐ Off-Site Improvements Provided☒ N/A	☐ Yes ☐ N/A ⊠ No	☐ Yes ⊠N/A ☐ No	

APPLICATION NUMBER:	RZ-STD 23-0902	
ZHM HEARING DATE:	December 18 th , 2023	
BOCC LUM MEETING DATE:	February 13 th , 2024	Case Reviewer: Michelle Montalbano

4.0 ADDITIONAL SITE INFORMATION & AGENCY COMMENTS SUMMARY

INFORMATION/REVIEWING AGENCY				
Environmental:	Comments Received	Objections	Conditions Requested	Additional Information/Comments
	⊠ Yes	☐ Yes	☐ Yes	information/ comments
Environmental Protection Commission	□ No	⊠ No	⊠ No	
Natural Resources	☐ Yes ⊠ No	☐ Yes ☐ No	☐ Yes ☐ No	
Conservation & Environ. Lands Mgmt.	⊠ Yes □ No	☐ Yes ⊠ No	☐ Yes ⊠ No	
Check if Applicable:	☐ Potable W	ater Wellfield Pro	tection Area	
☐ Wetlands/Other Surface Waters	☐ Significant	t Wildlife Habitat		
\square Use of Environmentally Sensitive Land	☐ Coastal Hi	gh Hazard Area		
Credit	☐ Urban/Sub	ourban/Rural Scen	ic Corridor	
☐ Wellhead Protection Area	☐ Adjacent t	to ELAPP property		
☐ Surface Water Resource Protection Area	☐ Other			
Public Facilities:	Comments Received	Objections	Conditions Requested	Additional Information/Comments
Transportation	☐ Yes	☐ Yes	□ Yes	
☐ Design Exc./Adm. Variance Requested	□ No	□ No	□ res	
☐ Off-site Improvements Provided				
Service Area/ Water & Wastewater	⊠ Yes	П У	□Vaa	Connection to County
⊠Urban □ City of Tampa	□ No	☐ Yes ⊠ No	☐ Yes ⊠ No	Connection to County wastewater required.
☐Rural ☐ City of Temple Terrace	LI NO	△ NO		wastewater required.
Hillsborough County School Board				
Adequate □ K-5 □6-8 □9-12 図N/A	☐ Yes	□ Yes	☐ Yes	
Inadequate ☐ K-5 ☐6-8 ☐9-12 ☒N/A	⊠ No	□ No	□ No	
Impact/Mobility Fees				
Comprehensive Plan:	Comments Received	Findings	Conditions Requested	Additional Information/Comments
Planning Commission				
☐ Meets Locational Criteria ☐ N/A	⊠ Yes	☐ Inconsistent	□ Yes	
☐ Locational Criteria Waiver Requested	□No		⊠ No	
\square Minimum Density Met \square N/A				

APPLICATION NUMBER: RZ-STD 23-0902
ZHM HEARING DATE: December 18th, 2023

BOCC LUM MEETING DATE: February 13th, 2024 Case Reviewer: Michelle Montalbano

5.0 IMPLEMENTATION RECOMMENDATIONS

5.1 Compatibility

The property located at 102 9th Street in Wimauma, is requesting a rezoning from AS-1 to RSC-6 in order to subdivide the property into two residential lots. The surrounding area consists of single-family conventional, mobile homes, and agricultural properties with varying densities. In the vicinity are several lots zoned for a Planned Development allowing churches, RV parks, community residential homes, or single-family residences.

The majority of the area surrounding the site is of residential uses, and thus, the proposed rezoning will keep the parcel consistent with the surrounding uses. The proposed size of the subject parcel in relation to other adjacent residential uses is in line with the development trends in the area.

5.2 Recommendation

Based on the above considerations, staff finds the proposed rezoning to the RSC-6 district **Approvable**.

6.0 PROPOSED CONDITIONS

None proposed as part of this application.

Zoning Administrator Sign Off:

́J. Brian Grady Fri Dec 8 2023 16:25:37

SITE, SUBDIVISION AND BUILDING CONSTRUCTION IN ACCORDANCE WITH HILLSBOROUGH COUNTY SITE DEVELOPMENT PLAN & BUILDING REVIEW AND APPROVAL.

Approval of this re-zoning petition by Hillsborough County does not constitute a guarantee that the project will receive approvals/permits necessary for site development as proposed will be issued, nor does it imply that other required permits needed for site development or building construction are being waived or otherwise approved. The project will be required to comply with the Site Development Plan Review approval process in addition to obtain all necessary building permits for on-site structures.

APPLICATION NUMBER:	RZ-STD 23-0902		
ZHM HEARING DATE:	December 18 th , 2023		
BOCC LUM MEETING DATE:	February 13 th , 2024	Case Reviewer: Michelle Montalbano	
7.0 ADDITIONAL INFORM	NATION AND/OR GRAPHICS		
N/A			
8.0 PROPOSED SITE PLAN (FULL)			
NI/A			
14//1			

APPLICATION NUMBER: RZ-STD 23-0902

ZHM HEARING DATE: December 18th, 2023

BOCC LUM MEETING DATE: February 13th, 2024

Case Reviewer: Michelle Montalbano

9.0 FULL TRANSPORTATION REPORT (see following pages)

AGENCY REVIEW COMMENT SHEET

TO: Zoning Technician, Development Services Department REVIEWER: Alex Steady, AICP PLANNING AREA/SECTOR: Wimauma/South		DATE: 12/06/2023 AGENCY/DEPT: Transportation PETITION NO.: STD 23-0902
	This agency has no comments.	
X	This agency has no objection.	
	This agency objects for the reasons set forth below.	

PROJECT SUMMARY AND ANALYSIS

The applicant is requesting to rezone one parcel totaling \pm /- 1.5 acres from Agricultural Single Faily \pm 1 (AS-1) to Residential Single Family Conventional \pm 6 (RSC-6). The site is located on the east side of 9th street \pm /- 160 feet south of the intersection of Logan Cave Ave and 9th Street. The Future Land Use designation of the site is Residential \pm 6 (R-6).

SITE ACCESS

Generally, for projects with a Euclidean zoning designation, a project's potential transportation impacts, site access requirements, substandard road issues, site layout and design, other issues related to project access, and compliance with other applicable Hillsborough County Comprehensive Plan, Hillsborough County Land Development Code (LDC) and Hillsborough County Transportation Technical Manual (TTM) requirements are evaluated at the time of plat/site/construction plan review. Given the limited information available as is typical of all Euclidean zoned properties and/or non-regulatory nature of any conceptual plans provided, Transportation Review Section staff did review the proposed rezoning to determine (to the best of our ability) whether the zoning is generally consistent with applicable policies of the Hillsborough County Comprehensive Plan, LDC and TTM (e.g. to ensure that the proposed rezoning would not result in a violation of the requirement whereby access to commercial properties cannot be taken through residentially or agriculturally zoned properties), and/or whether, in staff's opinion, some reasonable level of development under the proposed zoning designation could be supported based on current access management standards (e.g. to ensure that a project was not seeking an intensification of a parcel which cannot meet minimum access spacing requirements).

Staff notes that, regardless of this review, the developer/property owner will be required to comply will all Comprehensive Plan, LDC, TTM and other applicable rules and regulations at the time of plat/site/construction plan review. As such, staff has no objection to this request.

Staff notes that any plans or graphics presented as a part of a Euclidean zoning case is non-binding and will have no regulatory value at the time of plat/site/construction plan review.

Trip Generation Analysis

In accordance with the Development Review Procedures Manual (DRPM), no transportation analysis was required to process the proposed rezoning. Staff has prepared a comparison of the trips potentially generated under the existing and proposed zoning designations, utilizing a generalized worst-case scenario. Data presented below is based on the Institute of Transportation Engineer's <u>Trip Generation Manual</u>, 11th Edition.

Approved Zoning:

Zoning, Land Use/Size	24 Hour Two-	Total Peak Hour Trips	
	Way Volume	AM	PM
AS-1, 1 Single Family Dwelling Unit (ITE Code 210)	15	3	1

Proposed Zoning:

Zoning, Land Use/Size	24 Hour Two-	Total Peak Hour Trips	
	Way Volume	AM	PM
RSC-6, 9 Single Family Dwelling Units (ITE Code 210)	110	8	10

Trip Generation Difference:

Zoning, Land Use/Size	24 Hour Two- Way Volume	Total Hour AM	
Difference	+95	+5	+9

TRANSPORTATION INFRASTRUCTURE SERVING THE SITE

The site has frontage on 9th Street. 9th Street is a 2-lane, undivided, substandard, Hillsborough County maintained, local roadway. 9th Street does not have sidewalks on either side of the roadway within the vicinity of the project. 9th Street lies within +/- 32 feet of Right of Way in the vicinity of the project.

ROADWAY LEVEL OF SERVICE

9th Street is not a regulated roadway and as such was not included in the Hillsborough County Level of Service Report.

COUNTY OF HILLSBOROUGH

RECOMMENDATION OF THE LAND USE HEARING OFFICER

SERVICE AREA:

APPLICATION NUMBER:	RZ STD 23-0902
DATE OF HEARING:	December 18, 2023
APPLICANT:	Noralva Santos
PETITION REQUEST:	The request is to rezone a parcel of land from AS-1 to RSC-6
LOCATION:	102 9 th Street
SIZE OF PROPERTY:	1.61 acres m.o.l.
EXISTING ZONING DISTRICT:	AS-1
FUTURE LAND USE CATEGORY:	RES-6

Urban

DEVELOPMENT REVIEW STAFF REPORT

*Note: Formatting issues prevented the entire Development Services
Department staff report from being copied into the Hearing Master's
Recommendation. Therefore, please refer to the Development Services
Department web site for the complete staff report.

1.0 APPLICATION SUMMARY

Applicant: Noralva Santos

FLU Category: R-6 Service Area: Urban

Site Acreage: +/- 1.61 acres

Community Plan Area: Wimauma

Overlay: Wimauma Downtown Overlay

Request: Rezone from AS -1 to RSC-6.



Introduction Summary:

The owner of the property is requesting a rezoning to permit a subdivision of the property into two residential lots. The current zoning district Agricultural – Single Family (AS-1) requires a minimum lot size of 43,560 square feet, whereas the proposed zoning district Residential – Single Family Conventional – 6 (RSC-6) permits a minimum lot size of 7,000 square feet. Single-family residential development is not required to comply with the Wimauma Downtown Overlay requirements.

Additional Information:

PD Variation(s): None requested as part of this application.

Waiver(s) to the Land Development Code: None requested as part of this application.

Planning Commission Recommendation: Consistent

Development Services Recommendation: Approvable

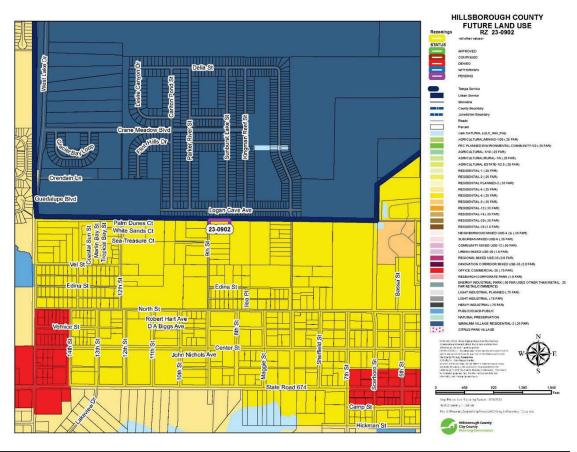
2.0 LAND USE MAP SET AND SUMMARY DATA 2.1 Vicinity Map



Context of Surrounding Area:

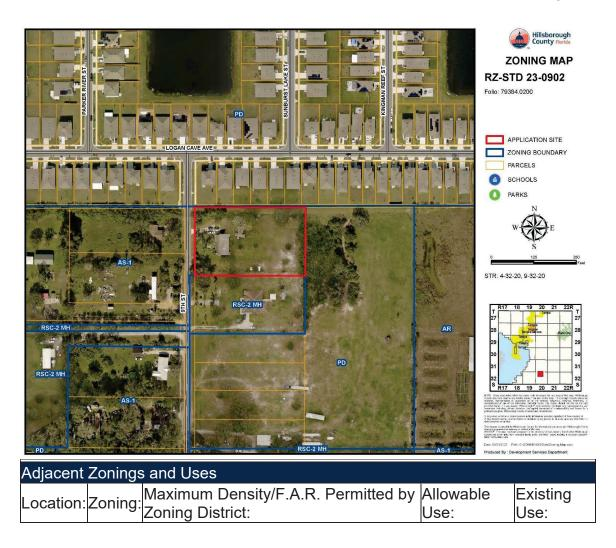
The project site is located in Wimauma, a suburban community in south Hillsborough County. The majority of the surrounding area consists of single-family residential uses with varying densities. Directly abutting the property to the east, and in several properties to the south, is a Planned Development approved for a churches, parks, and single-family development. Commercial activity is clustered to around a mile south of the site along State Road 674.

2.0 LAND USE MAP SET AND SUMMARY DATA 2.2 Future Land Use Map



Subject Site Future Land Use Category:	R-6
Maximum Density/F.A.R.:	6 DU per GA / 0.25 FAR
II Abical Liebe.	Residential, suburban commercial, offices, multi- purpose, mixed-use development

2.0 LAND USE MAP SET AND SUMMARY DATA 2.3 Immediate Area Map



South	RSC-2 MH	2 DU / GA		Single-Family Residential
East	PD 92- 0367		Church, RV Park, Community Residential Home, Single-Family	Vacant

2.4 Proposed Site Plan (partial provided below for size and orientation purposes. See Section 8.0 for full site plan)

N/A

3.0 TRANSPORTATION SUMMARY (FULL TRANSPORTATION REPORT IN SECTION 9.0 OF STAFF REPORT)

Adjoining Roadways (check if applicable)

₉ th Street	County Local - Urban	2 Lanes ⊠Substandard Road □Sufficient ROW Width	 □ Corridor Preservation Plan □ Site Access Improvements □ Substandard Road Improvements □ Other 		
Connec	tivity and Gre	Acces Materalizable	for this request		
		oss Access ⊠Not applicable Iministrative Variance ⊠No	·		
_	gn Exception/A provements Pro	dm. Variance Requested □ ovided	Off- □ Yes □N/A □Yes ⊠N/A □No		
4.0 ADE	DITIONAL SITI	E INFORMATION & AGENC	CY COMMENTS SUMMARY		
	[:] Applicable: ands/Other Sur	face Waters			
□ Use c	of Environment	ally Sensitive Land Credit			
	□ Wellhead Protection Area □ Surface Water Resource Protection Area				
□ Coas	tal High Hazar	field Protection Area □ Signi d Area ıral Scenic Corridor □ Adjace			
□ Other	-				

Service Area/ Water & Wastewater □ Urban □ City of Tampa □ Rural □ City of Temple Terrace Conditions Requested Connection to County wastewater required. Hillsborough County School Board Adequate □ K-5 □ 6-8 □ 9-12 ☑ N/A Inadequate □ K-5 □ 6-8 □ 9-12 ☑ N/A 5.0 IMPLEMENTATION RECOMMENDATIONS

5.1 Compatibility

The property located at 102 9th Street in Wimauma, is requesting a rezoning from AS-1 to RSC-6 in order to subdivide the property into two residential lots. The surrounding area consists of single-family conventional, mobile homes, and agricultural properties with varying densities. In the vicinity are several lots zoned for a Planned Development allowing churches, RV parks, community residential homes, or single-family residences.

The majority of the area surrounding the site is of residential uses, and thus, the proposed rezoning will keep the parcel consistent with the surrounding uses. The proposed size of the subject parcel in relation to other adjacent residential uses is in line with the development trends in the area.

5.2 Recommendation

Based on the above considerations, staff finds the proposed rezoning to the RSC-6 district **Approvable**.

SUMMARY OF HEARING

THIS CAUSE came on for hearing before the Hillsborough County Land Use Hearing Officer on December 18, 2023. Ms. Michelle Heinrich of the Hillsborough County Development Services Department introduced the petition.

Ms. Noralva Santos 102 9th Street testified as the property owner. Ms. Santos stated that she would like to divide her 1.61 acre parcel into two parcels. She stated that she has an existing mobile home in the front and she would like to build a home on the second lot.

Ms. Michelle Montalbano, Development Services staff, testified regarding the County's staff report. Ms. Montalbano stated that the applicant is requesting a

rezoning of 1.61 acres from AS-1 to RSC-6 which requires a minimum lot size of 7,000 square feet. She described the surrounding parcels and concluded her presentation by stating that the rezoning is consistent with the development pattern in the area and that staff finds the request approvable.

Ms. Andrea Papandrew, Planning Commission staff testified regarding the Planning Commission staff report. Ms. Papandrew stated that the subject property is within the Residential-6 Future Land Use classification, the Urban Service Area and the Wimauma Village Community Plan. She described the request and stated that it is consistent with the existing development pattern in the area. Ms. Papandrew cited numerous policies that support the rezoning and testified that staff found the proposed rezoning consistent with the Wimauma Village Community Plan and the Future of Hillsborough Comprehensive Plan.

Hearing Master Finch asked for members of the audience in support of the application. No one replied.

Hearing Master Finch asked for members of the audience in opposition to the application. No one replied.

County staff and Ms. Santos did not have additional comments.

The hearing was then concluded.

EVIDENCE SUBMITTED

No documents were submitted into the record.

PREFACE

All matters that precede the Summary of Hearing section of this Decision are hereby incorporated into and shall constitute a part of the ensuing Findings of Fact and Conclusions of Law.

FINDINGS OF FACT

- 1. The subject property is 1.61 acres in size and is currently Agriculture Single-Family-1 (AS-1) and is designated Residential-6 (RES-6) by the Comprehensive Plan. The property is located within the Urban Service Area and the Wimauma Village Community Plan.
- 2. The applicant is requesting a rezoning to the Residential Single-Family Conventional-6 (RSC-6) zoning district. The applicant testified that they are rezoning the property to subdivide it into two parcels.

- 3. The Planning Commission staff supports the rezoning request. The Planning Commission found that the request is consistent with numerous policies under Objective 16 regarding the protection of existing neighborhoods and testified that the rezoning to RSC-6 is consistent with the existing development pattern. The Planning Commission found that the application to be consistent with both the Wimauma Village Community Plan and the Comprehensive Plan.
- 4. No testimony in support or opposition was provided at the Zoning Hearing Master hearing.
- 5. The subject property is located in an area developed with mobile homes, single-family dwelling units and agricultural properties.
- 6. The proposed rezoning to RSC-6 is compatible with the surrounding area and development pattern. The request is consistent with the Land Development Code, Comprehensive Plan and Wimauma Village Community Plan.

FINDINGS OF COMPLIANCE/NON-COMPLIANCE WITH THE HILLSBOROUGH COUNTY COMPREHENSIVE PLAN

The rezoning request is in compliance with and does further the intent of the Goals, Objectives and the Policies of the Future of Hillsborough Comprehensive Plan.

CONCLUSIONS OF LAW

Based on the Findings of Fact cited above, there is substantial competent evidence to demonstrate that the requested rezoning is in conformance with the applicable requirements of the Land Development Code and with applicable zoning and established principles of zoning law.

SUMMARY

The applicant is requesting a rezoning to the RSC-6 zoning district. The property is 1.61 acres in size and is currently zoned AS-1 and designated RES-6 by the Comprehensive Plan. The parcel is located within the Urban Service Area and the Wimauma Village Community Plan.

The Planning Commission staff supports the rezoning request. The Planning Commission found that the request is consistent with Objective 16 regarding the protection of existing neighborhoods as well as the Wimauma Village Community Plan and the Comprehensive Plan.

No testimony in support or opposition was provided at the Zoning Hearing Master hearing.

The proposed rezoning to RSC-6 is compatible with the surrounding area and development pattern. The request is consistent with the Land Development Code, Comprehensive Plan and Wimauma Village Community Plan.

RECOMMENDATION

Based on the foregoing, this recommendation is for <u>APPROVAL</u> of the RSC-6 rezoning request as indicated by the Findings of Fact and Conclusions of Law stated above.

January 11, 2024

Susan M. Finch, AICP Land Use Hearing Officer

Sum M. Fine

Date



Unincorporated Hillsborough (Unincorporated Hillsborough County Rezoning			
Hearing Date: December 18, 2023 Report Prepared: December 6, 2023	Petition: RZ 23-0902 Folio 79384.0200 North of State Road 674, east of West Lake Drive, and 9th Street, and north of Edina Street			
Summary Data:				
Comprehensive Plan Finding	CONSISTENT			
Adopted Future Land Use	Residential-6 (6 du/ga; 0.25 FAR)			
Service Area	Urban			
Community Plan	SouthShore Areawide Systems Plan, and Wimauma Village			
Request	Rezoning from Agricultural Single Family-1 (AS-1) to Residential Single Family Conventional-6 (RSC-6) to allow for single-family residential development			
Parcel Size	1.51 ± acres			
Street Functional Classification	9 th Street - Local Edina Street – Local State Road 674- Principal Arterial West Lake Drive- Collector			
Locational Criteria	N/A			
Evacuation Zone	None			



Plan Hillsborough planhillsborough.org planner@plancom.org 813 - 272 - 5940 601 E Kennedy Blvd 18th floor Tampa, FL, 33602

Context

- The approximately ± 1.51 acre subject site is located on the north of State Road 674, east
 of West Lake Drive, and east of 9th Street, and north of Edina Street. The subject site is
 located within the Urban Service Area and is within the limits of the Southshore Areawide
 Systems Plan and the Wimauma Village Community Plan.
- The subject property is located within the Residential-6 (RES-6) Future Land Use category, which can be considered for a maximum density of 6 dwelling units per gross acre and a maximum intensity of a 0.25 Floor Area Ratio (FAR). The RES-6 Future Land Use category is intended to designate areas that are suitable for low density residential development. Typical uses of RES-6 include residential, suburban scale neighborhood commercial, office uses, multi-purpose projects, and mixed-use development. Non-residential uses are required to meet established locational criteria for specific land uses.
- The RES-6 Future Land Use category surrounds the subject site to the east, west, and south. To the north is Wimauma Village Residential-2 (WVR-2). A pocket of the Residential-9 (RES-9) Future Land Use category is located further east.
- There is a single-family residential use on the subject site. Single family residential uses
 are also located directly to the north, south, and west. Vacant land is located east and
 further south of the subject site. Further north are existing HOA land uses and further west
 are multi-family land uses.
- The subject site is currently zoned as Agricultural Single Family-1 (AS-1). AS-1 is located to the west and southwest of the subject site. Residential Single Family Conventional-2 (RSC-2) zoning exists to the south and southwest of the subject site. To the north, east, and southeast of the subject site is the Planned Development (PD) zoning district.
- The applicant is requesting to rezone the subject site from Agricultural Single Family-1
 (AS-1) to Residential Single Family Conventional-6 (RSC-6) to allow for single-family
 residential development.

Compliance with Comprehensive Plan:

The following Goals, Objectives and Policies apply to this rezoning request and are used as a basis for a consistency finding.

FUTURE LAND USE ELEMENT

Urban Service Area (USA)

Objective 1: Hillsborough County shall pro-actively direct new growth into the urban service area with the goal that at least 80% of all population growth will occur within the USA during the planning horizon of this Plan. Within the Urban Service Area, Hillsborough County will not impede agriculture. Building permit activity and other similar measures will be used to evaluate this objective.

Policy 1.2: Minimum Density

All new residential or mixed use land use categories within the USA shall have a density of 4 du/ga or greater unless environmental features or existing development patterns do not support those densities.

Within the USA and in categories allowing 4 units per acre or greater, new development or redevelopment shall occur at a density of at least 75% of the allowable density of the land use category, unless the development meets the criteria of Policy 1.3.

Policy 1.4: Compatibility is defined as the characteristics of different uses or activities or design which allow them to be located near or adjacent to each other in harmony. Some elements affecting compatibility include the following: height, scale, mass and bulk of structures, pedestrian or vehicular traffic, circulation, access and parking impacts, landscaping, lighting, noise, odor and architecture. Compatibility does not mean "the same as." Rather, it refers to the sensitivity of development proposals in maintaining the character of existing development.

Land Use Categories

Objective 8: The Future Land Use Map will include Land Use Categories which outline the maximum level of intensity or density and range of permitted land uses allowed and planned for an area. A table of the land use categories and description of each category can be found in Appendix A.

Policy 8.1: The character of each land use category is defined by building type, residential density, functional use, and the physical composition of the land. The integration of these factors sets the general atmosphere and character of each land use category. Each category has a range of potentially permissible uses which are not exhaustive, but are intended to be illustrative of the character of uses permitted within the land use designation. Not all of those potential uses are routinely acceptable anywhere within that land use category.

Relationship To Land Development Regulations

Objective 9: All existing and future land development regulations shall be made consistent with the Comprehensive Plan, and all development approvals shall be consistent with those development regulations as per the timeframe provided for within Chapter 163, Florida Statutes. Whenever feasible and consistent with Comprehensive Plan policies, land development regulations shall be designed to provide flexible, alternative solutions to problems.

Policy 9.1: Each land use plan category shall have a set of zoning districts that may be permitted within that land use plan category, and development shall not be approved for zoning that is inconsistent with the plan.

Policy 9.2: Developments must meet or exceed the requirements of all land development regulations as established and adopted by Hillsborough County, the state of Florida and the federal government unless such requirements have been previously waived by those governmental bodies.

Neighborhood/Community Development

Objective 16: Neighborhood Protection The neighborhood is a functional unit of community development. There is a need to protect existing neighborhoods and communities and those that will emerge in the future. To preserve, protect and enhance neighborhoods and communities, all new development must conform to the following policies.

Policy 16.1: Established and planned neighborhoods and communities shall be protected by restricting incompatible land uses through mechanisms such as: locational criteria for the

placement of non-residential uses as identified in this Plan, limiting commercial development in residential land use categories to neighborhood scale; requiring buffer areas and screening devices between unlike land uses.

Policy 16.2: Gradual transitions of intensities between different land uses shall be provided for as new development is proposed and approved, through the use of professional site planning, buffering and screening techniques and control of specific land uses.

Policy 16.3: Development and redevelopment shall be integrated with the adjacent land uses through:

- a) the creation of like uses; or
- b) creation of complementary uses; or
- c) mitigation of adverse impacts; and
- d) transportation/pedestrian connections

Policy 16.8: The overall density and lot sizes of new residential projects shall reflect the character of the surrounding area, recognizing the choice of lifestyles described in this Plan.

Policy 16.10: Any density increase shall be compatible with existing, proposed or planned surrounding development. Compatibility is defined as the characteristics of different uses or activities or design which allow them to be located near or adjacent to each other in harmony. Some elements affecting compatibility include the following: height, scale, mass and bulk of structures, pedestrian or vehicular traffic, circulation, access and parking impacts, landscaping, lighting, noise, odor and architecture. Compatibility does not mean "the same as". Rather, it refers to the sensitivity of development proposals in maintaining the character of existing development.

Community Design Component

4.2 SUBURBAN RESIDENTIAL CHARACTER

GOAL 8: Preserve existing suburban uses as viable residential alternatives to urban and rural areas

5.1 COMPATIBILITY

GOAL 12: Design neighborhoods which are related to the predominant character of the surroundings.

OBJECTIVE 12-1: New developments should recognize the existing community and be designed in a way that is compatible (as defined in FLUE policy 1.4) with the established character of the surrounding neighborhood.

LIVABLE COMMUNITIES ELEMENT: Southshore Areawide Systems Plan

Cultural/Historic Objective – The SouthShore region of Hillsborough County supports a diverse population with people living in unique communities, interspersed with farms, natural areas, open spaces and greenways that preserve and enhance the natural and cultural heritage.

 Promote sustainable growth and development that is clustered and well planned to preserve the area's environment, cultural identity and livability.

- Support the principles of Livable Neighborhood Guidelines established in adopted community plans in SouthShore
- Maintain housing opportunities for all income groups
- Explore and implement development incentives throughout SouthShore that will increase the housing opportunities for all income groups, consistent with and furthering the goals, objectives and policies within the Comprehensive Plan Housing Element.

LIVABLE COMMUNITIES ELEMENT: Wimauma Village Community Plan

Wimauma Downtown Overlay Districts

Downtown Center

- The Downtown Center encourages higher density residential with some retail services and office uses meeting locational criteria. This functions as a transition between Downtown Residential and suburban residential neighborhoods, and Main Street uses.
 - o Live-work units and mixed-use buildings are encouraged
 - o Includes the Wimauma Downtown TDR Receiving Zone

Staff Analysis of Goals, Objectives, and Policies:

The approximately \pm 1.51 acre subject site is located north of State Road 674, east of West Lake Drive, 9th Street and north of Edina Street. The subject site is located in the Urban Service Area. It is located within the limits of the SouthShore Areawide Systems Plan and the Wimauma Village Community Plan. The subject site's Future Land Use category is Residential-6 (RES-6). The applicant is requesting to rezone the subject site from Agricultural Single Family-1 (AS-1) to Residential Single Family Conventional-6 (RSC-6) to allow two residential lots.

The subject site is within the Urban Service Area, where according to Objective 1 of the Future Land Use Element (FLUE), 80 percent of the county's growth is to be directed. FLUE Policy 1.4 requires all new developments to be compatible with the surrounding area, noting that "Compatibility does not mean "the same as." Rather, it refers to the sensitivity of development proposals in maintaining the character of existing development." The subject site is proposing compatible growth within the Urban Service Area, and the request is consistent with Comprehensive Plan policy 1.4.

The subject site is currently zoned AS-1. The applicant is proposing to rezone the subject site to RSC-6 to allow for residential development. The subject site is within the Residential-6 (RES-6) Future Land Use category, which allows for consideration of up to 6 dwelling units per acre. The proposed rezoning meets FLUE Objective 16 and Policies 16.1, 16.2, 16.3, 16.5, 16.8, and 16.10 which relate to neighborhood protection. Policy 16.10 states that any density increase shall be compatible with existing, proposed or planned surrounding development. The subject site is within the Residential-6 (RES-6) Future Land Use category. RES-6 surrounds the property to the east, west, and south. Wimauma Village Residential-2 (WVR-2) exists to the north of the subject site. The proposed change is compatible with the existing development pattern of the surrounding area, due to existing single-family homes to the north, west, southwest, and further south of the subject site, along 9th Street. A rezoning to RSC-6 would complement the residential development pattern for the area and is consistent with FLUE Objective 16 and Policies 16.1, 16.2, 16.3, 16.5, 16.8, and 16.10.

The subject site is within the limits of the Wimauma Village Community Plan and SouthShore Areawide Systems Plan. The subject site is specifically within the Downtown Center area designated on the Wimauma Downtown Boundary map. According to the Wimauma Village Community Plan's Downtown Center, higher density residential is encouraged as it serves as a transition of uses between Downtown Residential, suburban residential neighborhoods, and Main Street uses. Additionally, the SouthShore Areawide Systems Plan seeks to increase housing opportunities for all income groups. A rezoning to RSC-6 is consistent with the vision of the Southshore Areawide Systems Plan and the Wimauma Village Community Plan.

Overall, the proposed rezoning is consistent with the Goals, Objectives and Policies of the *Unincorporated Hillsborough County Comprehensive Plan* and is compatible with the existing and planned development pattern found in the surrounding area.

Recommendation

Based upon the above considerations, the Planning Commission staff finds the proposed rezoning **CONSISTENT** with the *Unincorporated Hillsborough County Comprehensive Plan*.

AGENCY COMMENTS

AGENCY REVIEW COMMENT SHEET

TO: Zoning Technician, Development Services Department REVIEWER: Alex Steady, AICP PLANNING AREA/SECTOR: Wimauma/South		DATE: 12/06/2023 AGENCY/DEPT: Transportation PETITION NO.: STD 23-0902
	This agency has no comments.	
X	This agency has no objection.	
	This agency objects for the reasons set forth below.	

PROJECT SUMMARY AND ANALYSIS

The applicant is requesting to rezone one parcel totaling \pm /- 1.5 acres from Agricultural Single Faily \pm 1 (AS-1) to Residential Single Family Conventional \pm 6 (RSC-6). The site is located on the east side of 9th street \pm /- 160 feet south of the intersection of Logan Cave Ave and 9th Street. The Future Land Use designation of the site is Residential \pm 6 (R-6).

SITE ACCESS

Generally, for projects with a Euclidean zoning designation, a project's potential transportation impacts, site access requirements, substandard road issues, site layout and design, other issues related to project access, and compliance with other applicable Hillsborough County Comprehensive Plan, Hillsborough County Land Development Code (LDC) and Hillsborough County Transportation Technical Manual (TTM) requirements are evaluated at the time of plat/site/construction plan review. Given the limited information available as is typical of all Euclidean zoned properties and/or non-regulatory nature of any conceptual plans provided, Transportation Review Section staff did review the proposed rezoning to determine (to the best of our ability) whether the zoning is generally consistent with applicable policies of the Hillsborough County Comprehensive Plan, LDC and TTM (e.g. to ensure that the proposed rezoning would not result in a violation of the requirement whereby access to commercial properties cannot be taken through residentially or agriculturally zoned properties), and/or whether, in staff's opinion, some reasonable level of development under the proposed zoning designation could be supported based on current access management standards (e.g. to ensure that a project was not seeking an intensification of a parcel which cannot meet minimum access spacing requirements).

Staff notes that, regardless of this review, the developer/property owner will be required to comply will all Comprehensive Plan, LDC, TTM and other applicable rules and regulations at the time of plat/site/construction plan review. As such, staff has no objection to this request.

Staff notes that any plans or graphics presented as a part of a Euclidean zoning case is non-binding and will have no regulatory value at the time of plat/site/construction plan review.

Trip Generation Analysis

In accordance with the Development Review Procedures Manual (DRPM), no transportation analysis was required to process the proposed rezoning. Staff has prepared a comparison of the trips potentially generated under the existing and proposed zoning designations, utilizing a generalized worst-case scenario. Data presented below is based on the Institute of Transportation Engineer's <u>Trip Generation Manual</u>, 11th Edition.

Approved Zoning:

Zoning, Land Use/Size	24 Hour Two- Way Volume	Total Hour AM	
AS-1, 1 Single Family Dwelling Unit (ITE Code 210)	15	3	1

Proposed Zoning:

Zoning, Land Use/Size	24 Hour Two- Way Volume	Total Hour AM	
RSC-6, 9 Single Family Dwelling Units (ITE Code 210)	110	8	10

Trip Generation Difference:

Zoning, Land Use/Size	24 Hour Two- Way Volume	Total Hour AM	
Difference	+95	+5	+9

TRANSPORTATION INFRASTRUCTURE SERVING THE SITE

The site has frontage on 9th Street. 9th Street is a 2-lane, undivided, substandard, Hillsborough County maintained, local roadway. 9th Street does not have sidewalks on either side of the roadway within the vicinity of the project. 9th Street lies within +/- 32 feet of Right of Way in the vicinity of the project.

ROADWAY LEVEL OF SERVICE

9th Street is not a regulated roadway and as such was not included in the Hillsborough County Level of Service Report.

Transportation Comment Sheet

3.0 TRANSPORTATION SUMMARY (FULL TRANSPORTATION REPORT IN SECTION 9 OF STAFF REPORT)

Adjoining Roadways (check if applicable)					
Road Name	Classification	Current Conditions	Select Future Improvements		
9 th Street	County Local - Urban	2 Lanes ⊠Substandard Road □Sufficient ROW Width	☐ Corridor Preservation Plan ☐ Site Access Improvements ☐ Substandard Road Improvements ☐ Other		

Project Trip Generation ☐ Not applicable for this request					
	Average Annual Daily Trips A.M. Peak Hour Trips P.M. Peak Hour Trip				
Existing	15	3	1		
Proposed	110	8	10		
Difference (+/-)	+95	+5	+9		

^{*}Trips reported are based on net new external trips unless otherwise noted.

Connectivity and Cross Access Not applicable for this request				
Project Boundary	Primary Access	Additional Connectivity/Access	Cross Access	Finding
North		Choose an item.	Choose an item.	Choose an item.
South		Choose an item.	Choose an item.	Choose an item.
East		Choose an item.	Choose an item.	Choose an item.
West		Choose an item.	Choose an item.	Choose an item.
Notes:				

Design Exception/Administrative Variance ⊠Not applicable for this request			
Road Name/Nature of Request Type Finding			
	Choose an item.	Choose an item.	
Choose an item. Choose an item.			
Notes:			

4.0 Additional Site Information & Agency Comments Summary			
Transportation	Objections	Conditions Requested	Additional Information/Comments
 □ Design Exception/Adm. Variance Requested □ Off-Site Improvements Provided ⋈ N/A 	☐ Yes ☐N/A ☒ No	☐ Yes ⊠N/A ☐ No	

COMMISSION

Joshua Wostal CHAIR Harry Cohen VICE-CHAIR Donna Cameron Cepeda Ken Hagan Pat Kemp Gwendolyn "Gwen" W. Myers Michael Owen



DIRECTORS

Janet D. Lorton EXECUTIVE DIRECTOR Elaine S. DeLeeuw ADMIN DIVISION Sam Elrabi, P.E. WATER DIVISION Diana M. Lee, P.E. AIR DIVISION Michael Lynch WETLANDS DIVISION Rick Muratti, Esq. LEGAL DEPT Steffanie L. Wickham WASTE DIVISION

AGENCY COMMENT SHEET

REZONING			
HEARING DATE: October 16, 2023	COMMENT DATE: September 13, 2023		
PETITION NO.: STD 23-0902	PROPERTY ADDRESS: 102 9th Street, Wimauma		
EPC REVIEWER: Kelly M. Holland	FOLIO #: 0793840200		
CONTACT INFORMATION: (813) 627-2600 X 1222	STR: 09-32S-20E		
EMAIL: hollandk@epchc.org			
REQUESTED ZONING: Standard Rezoning			

FINDINGS		
WETLANDS PRESENT	NO	
SITE INSPECTION DATE	NA	
WETLAND LINE VALIDITY	NA	
WETLANDS VERIFICATION (AERIAL PHOTO,	September 13, 2023	
SOILS SURVEY, EPC FILES)		

INFORMATIONAL COMMENTS:

Wetlands Division staff of the Environmental Protection Commission of Hillsborough County (EPC) inspected the above referenced site in order to determine the extent of any wetlands and other surface waters pursuant to Chapter 1-11, Rules of the EPC. This determination was performed using the methodology described within Chapter 62-340, Florida Administrative Code, and adopted into Chapter 1-11. The site inspection revealed that no wetlands or other surface waters exist within the above referenced parcel.

Please be advised this wetland determination is informal and non-binding. A formal wetland delineation may be applied for by submitting a "WDR30 - Delineation Request Application". Once approved, the formal wetland delineation would be binding for five years.

kmh / app

Noralva Santos, Property Owner - santosnora@aol.com ec:

WATER RESOURCE SERVICES REZONING REVIEW COMMENT SHEET: WATER & WASTEWATER

PETIT	ION NO.:	RZ-STD 23-0902	REVIEWED BY:	Clay Walker, E.I.	DATE: <u>9/12/2023</u>	
FOLIC) NO.:	79384.0200				
WATER						
	The proper should con	rty lies within the tact the provider to	determine the ava	Nater Service Area. ilability of water serv	The applicant vice.	
	A <u>6</u> inch water main exists (adjacent to the site), (approximately <u>feet from the site</u>) and is located west of the subject property within the east Right-of-Way of 9 th Street. This will be the likely point-of-connection, however there could be additional and/or different points-of-connection determined at the time of the application for service. This is not a reservation of capacity.					
	Water distribution system improvements will need to be completed prior to connection to the County's water system. The improvements include and will need to be completed by the prior to issuance of any building permits that will create additional demand on the system.					
WASTEWATER						
	The proper should con	rty lies within the tact the provider to	Wa determine the ava	stewater Service Are ilability of wastewate	ea. The applicant er service.	
	A <u>3</u> inch wastewater force main exists <u>(adjacent to the site)</u> , <u>(approximately 45)</u> feet from the site) <u>and is located west of the subject property within the west Right-of-Way of 9th Street. This will be the likely point-of-connection, however there could be additional and/or different points-of-connection determined at the time of the application for service. This is not a reservation of capacity.</u>					
	connection and will ne	to the County's wa	astewater system. by the	The improvements prior to issuance of	completed prior to includeany building permits	
COMM	and would The subject and will be developmed exceed the address the flow to the the following have, but	require connection of area is located very end by the Sent commitments for existing reserve care capacity prior to referenced facility, and language noted	to the County's partition the Hillsbord South County Was a the referenced fapacity of the facilial of the existing As such, an indicate on the permits: The placing the properties of the proper	ootable water and wough County Waste stewater Treatment facility are added to ty. However, there commitments connuity permit will be referenced facility osed project into contact the contact of the con	Urban Service Area vastewater systems. ewater Service Area Plant. If all of the ogether, they would is a plan in place to necting and sending e required based on y currently does not operation, adequate	

ENVIRONMENTAL SERVICES DIVISION



PO Box 1110 Tampa, FL 33601-1110

Agency Review Comment Sheet

NOTE: Wellhead Resource Protection Areas (WRPA), Potable Water Wellfield Protection Areas (PWWPA), and Surface Water Resource Protection Areas (SWRPA) reviews are based on the most current available data on the Hillsborough County maps, as set forth in Part 3.05.00 of the Land Development Code.

TO: Zoning Review, Development Services REQUEST DATE: 8/28/2023

REVIEWER: Kim Cruz, Environmental Supervisor **REVIEW DATE:** 8/30/2023

APPLICANT: Noralva Santos PID: 23-0902

LOCATION: 102 9th Street Wimauma, FL 33598

FOLIO NO.: 79384.0200

AGENCY REVIEW COMMENTS:

Based on the most current data, the proposed project is not located within Wellhead Resource Protection Area (WRPA), Surface Water Resource Protection Area (SWRPA), and/or a Potable Water Wellfield Protection Area (PWWPA), as defined in Part 3.05.00 of the Land Development Code. Hillsborough County Environmental Services Division (EVSD) has no objection.

AGENCY REVIEW COMMENT SHEET

TO: Z	ZONING TECHNICIAN, Planning Growth Mana	agement	DATE: <u>30 Aug. 2023</u>				
REVIEWER: Bernard W. Kaiser, Conservation and Environmental Lands Management							
APPL	ICANT: Noralva Santos	PETITION NO:	RZ-STD 23-0902				
LOCA	ATION: <u>102 9th St., Wimauma, FL 33598</u>						
FOLIC	O NO: <u>79384.0200</u>	SEC: <u>09</u> TWN:	32 RNG: 20				
	This agency has no comments.						
	This agency has no objection.						
	This agency has no objection, subject to listed	or attached condit	ions.				
	This agency objects, based on the listed or atta	ached conditions.					
COMMENTS:							

VERBATIM TRANSCRIPT

Decen	mber 18, 2023
	SBOROUGH COUNTY, FLORIDA OF COUNTY COMMISSIONERS
IN RE:	X))
ZONE HEARING MASTER HEARINGS)))
	G HEARING MASTER HEARING OF TESTIMONY AND PROCEEDINGS
BEFORE:	SUSAN FINCH Land Use Hearing Master
DATE:	Monday, December 18, 2023

LOCATION: Hillsborough County BOCC

601 East Kennedy Boulevard

26th Floor Boardroom Tampa, Florida 33601

Commencing at 6:00 p.m.

Concluding at 8:18 p.m.

Reported by: Diane DeMarsh, AAERT No. 1654

TIME:

- 1 MS. HEINRICH: Our next item is Agenda Item C.2,
- 2 Standard Rezoning 23-0902. The applicant is requesting to
- 3 rezone property from AS-1 to RSC-6. Michelle Montalbano with
- 4 Development Services will provide Staff findings after the
- 5 applicant's presentation. And I believe they may be virtual.
- 6 HEARING MASTER: Yes. I understand the applicant is
- 7 virtual. Is that right?
- 8 MS. MARSON: Noralva, can you hear us?
- 9 MS. SANTOS: Yes. Yes. Yes, I can. Hi. Good
- 10 evening.
- 11 HEARING MASTER: Good evening. We don't see -- is
- 12 your camera on? We don't see you yet.
- MS. SANTOS: I thought I was.
- MS. MARSON: Madam Chair, can I have permission to
- 15 walk her through turning her camera on?
- 16 HEARING MASTER: Of course.
- MS. MARSON: All right. So, Noralva, if you'll see
- 18 the link that I emailed you, you can just click on the green
- 19 button in that -- in that email.
- MS. SANTOS: Okay. I see. I see. Okay.
- 21 HEARING MASTER: For anybody watching, if you do
- 22 participate virtually in this hearing, we do require that you be
- 23 on camera to verify that it is you and not someone else. So it
- 24 is a County requirement. That's why we're waiting.
- MS. SANTOS: Okay. It's going. Okay. It should let

```
me in.
 1
 2
              MS. MARSON: Can you tell me what's on the screen?
              MS. SANTOS: It's meeting number.
 3
              MS. MARSON: Okay. Is it asking for the meeting
    access code?
 6
              MS. SANTOS:
                           It just says meeting number or URL.
              HEARING MASTER: Ms. Santos, we need to move along,
   but let me do this. Let me hold your application, and we'll
    take one -- we'll take the next application up and then we'll
10
    come back to you and give you a moment to work out the technical
11
    issue. Would that be okay?
12
              MS. SANTOS: Okay. Yes, that's fine. Thank you.
13
              HEARING MASTER: All right. So -- yes, absolutely.
14
    So let's hold application 23-0902 and go to the next case.
15
16
17
18
19
20
21
22
23
24
25
```

- 1 MS. HEINRICH: Sure. This is Standard application
- 2 23-0902, and the applicant is requesting to zone property from
- 3 AS-1 to RSC-6.
- 4 HEARING MASTER: All right. Thank you so much.
- 5 All right. Is the applicant available? Good evening.
- 6 MS. SANTOS: Yes. Good evening. Yes. I'm Noralva
- 7 Santos.
- 8 HEARING MASTER: We see you. Oh, I saw you. There
- 9 you qo.
- 10 MS. SANTOS: We can finally, yes.
- 11 HEARING MASTER: Go ahead. If you could give us your
- 12 address, please.
- MS. SANTOS: Yes. My address is 102 Ninth Street,
- 14 Limona, Florida 33598.
- 15 HEARING MASTER: Okay. And if you could just tell us
- 16 a little bit about the reasons for your rezoning request.
- MS. SANTOS: Yes. I live in a property about 1.61
- 18 acre, and I want to divide the property into two. I want to
- 19 build my house on the second lot. I do have an existing mobile
- 20 home in the front part of the land. So I'm hoping I can get
- 21 approved to build my -- my home.
- 22 HEARING MASTER: All right. Thank you so much. I
- 23 appreciate it.
- Can we go now to Development Services? Good evening.
- MS. MONTALBANO: Good evening. This is Michelle from

- 1 Development Services -- Michelle Montalbano.
- 2 The request is to rezone an approximately 1.6 acre
- 3 property from AS-1 to RSC-6. The RSC-6 zoning district requires
- 4 a minimum lot size of 7000 square feet, while the AS-1 district
- 5 requires a minimum of one acre. The subject site is located in
- 6 a residential area in Wimauma along Ninth Street. The
- 7 surrounding area consists of single-family residential,
- 8 institutional, and agricultural uses.
- 9 The abutting properties to the north are occupied by
- 10 single-family conventional residences zoned in a Planned
- 11 Development. To the south is a single-family conventional home,
- 12 an RSC-2 district with a mobile home overlay. Abutting the
- 13 subject property to the east is a vacant property zoned for a
- 14 Planned Development allowing religious uses, parks,
- 15 single-family homes, and community residential homes. To the
- 16 east across Ninth Street are lots zoned AS-1 occupied by mobile
- 17 homes and single-family conventional residences.
- Rezoning the site from AS-1 to RSC-6 would keep the
- 19 property consistent with the existing and emerging development
- 20 patterns in the area. Development Services finds this request
- 21 approvable. Thank you.
- HEARING MASTER: Thank you so much. I appreciate it.
- 23 Planning Commission.
- MS. PAPANDREW: Andrea Papandrew, Planning Commission
- 25 Staff. The site is in the Residential-6 Future Land Use

- 1 category and within the Wimauma Village Community Plan and the
- 2 Southshore Areawide Systems Plan.
- The site is in the Urban Service Area, where 80% of
- 4 the County's growth is to be directed. The site is proposing
- 5 compatible growth within the Urban Service Area, and the request
- 6 is consistent with Comprehensive Plan Policy 1.4.
- 7 The applicant is proposing to rezone the site to allow
- 8 for residential development. The site is within the
- 9 Residential-6 Future Land Use category which surrounds the
- 10 property to the east, west, and south. Wimauma Village
- 11 Residential-2 exists to the north. The proposed change is
- 12 compatible with the existing development pattern of the
- 13 surrounding area due to existing single-family homes to the
- 14 north, west, southwest, and further south along Ninth Street.
- The rezoning would complement the residential
- 16 development pattern for the area and is consistent with Future
- 17 Land Use Element Objective 16 and Policies 16.1, 16.2, 16.3,
- 18 16.5, 16.8, and 16.10. The site is within the limits of the
- 19 Wimauma Village Community Plan, specifically within the Downtown
- 20 Center area designated on the Wimauma Downtown Boundary map.
- 21 According to the Wimauma Village Community Plan's
- 22 Downtown Center, higher density residential is encouraged as it
- 23 serves as a transition of uses between downtown residential,
- 24 suburban residential neighborhoods, and Main Street uses. The
- 25 site is also within the Southshore Areawide Systems Plan which

seeks to increase housing opportunities for all income groups. 1 A rezoning to RSC-6 is consistent with the vision of both Plans. 2 Based upon the above considerations, the Planning 3 Commission Staff finds the proposed rezoning consistent with the 5 Unincorporated Hillsborough County Comprehensive Plan. 6 HEARING MASTER: Thank you so much. I appreciate it. Is there anyone in the room or online that would like 8 to speak in support? Anyone in favor? Seeing no one. 9 Anyone in opposition? No one. 10 Ms. Heinrich, anything else? 11 MS. HEINRICH: No, ma'am. 12 HEARING MASTER: All right. 13 We'll go back to the applicant, who has the last word 14 if they'd like it. Ma'am, anything else? 15 MS. SANTOS: No. Just I appreciate your time and 16 hopefully I can get approved. 17 HEARING MASTER: All right. Thank you for that. appreciate it. Thank you so much. 18 19 With that, we'll close Rezoning 23-0902 and go to the 20 next case. 21 22 23 24 25

Zone Hearing Master Hearing --November 13, 2023

	10, 2020
	OROUGH COUNTY, FLORIDA F COUNTY COMMISSIONERS
IN RE: ZONE HEARING MASTER HEARINGS)))))))
ZONING HEARING MASTER HEARING TRANSCRIPT OF TESTIMONY AND PROCEEDINGS	
BEFORE:	PAMELA JO HATLEY Land Use Hearing Master
DATE:	Monday, November 13, 2023
TIME:	Commencing at 6:00 p.m. Concluding at 9:07 p.m.
LOCATION:	Hillsborough County BOCC 601 East Kennedy Boulevard Tampa, Florida 33601
Reported by: Diane DeMarsh, AAERT No.	1654

Zone Hearing Master Hearing ---November 13, 2023

December 18, 2023 ZHM hearing. 1 Item A.20, PD 23-0848. This application is out of 3 order to be heard and is being continued to the January 16, 2024 ZHM hearing. Item A.21, Major Mod 23-0881. This application is being continued by the applicant to the December 18, 2023 ZHM hearing. Item A.22, PD 23-0882. This application is out of 8 order to be heard and is being continued to the 9 December 18, 2023 ZHM hearing. 10 11 Item A.23, Major Mod 23-0883. This application is out of order to be heard and is being continued to the 12 13 December 18, 2023 ZHM hearing. Item A.24, Major Mod 23-0887. This application is out 14 of order to be heard and is being continued to the January 18, 2023 (sic) ZHM hearing. 16 Item A.25, Standard Rezoning 23-0902. 17 18 application is out of order to be heard and is being continued to the December 18, 2023 ZHM hearing. 19 And item A.26, PD 23-0918. This application is out of 20 21 order to be heard and is being continued to the 22 December 18, 2023 ZHM hearing. And that concludes our continuances. 23 2.4 HEARING MASTER: All right. Thank you, Ms. Heinrich. All right. The agenda tonight consists of items that 25

Zoning Master Hearing ---October 16, 2023

	300201 10, 1013
	OROUGH COUNTY, FLORIDA F COUNTY COMMISSIONERS
IN RE: ZONE HEARING MASTER HEARINGS)))))))
	HEARING MASTER HEARING F TESTIMONY AND PROCEEDINGS
BEFORE:	Susan Finch Land Use Hearing Master
DATE:	Monday, October 16, 2023
TIME:	Commencing at 6:00 p.m. Concluding at 10:13 p.m.
LOCATION:	Hillsborough County BOCC 601 East Kennedy Boulevard Tampa, Florida 33601
Reported by: Diane DeMarsh, AAERT No.	1654

Zoning Master Hearing ---October 16, 2023

Item A.27, Standard Rezoning 23-0902. 1 This application is out of order to be heard and is being continued 2 to the November 13, 2023 ZHM Hearing. 3 4 Item A.28, Standard Rezoning 23-0919. 5 application is being withdrawn from the ZHM process. 6 And that concludes all withdrawals and continuances. HEARING MASTER: All right. Thank you so much. appreciate it. 8 Let me start by going over our hearing procedures for 9 tonight's hearing. Our hearing today consists of agenda items 10 that require a public hearing by a zoning hearing master. 11 conduct a hearing on each agenda item and will file a 12 recommendation within 15 business days following tonight's 13 14 Those recommendations are then sent to the Board of 15 County Commissioners who will make the final decision. 16 Our hearing tonight is informal. I'll ask questions related to the scope of direct testimony. I may call and 17 question witnesses as I feel appropriate and I will decide all 18 questions of procedure. I'll take evidence, but will exclude 19 evidence that is irrelevant, immaterial or unduly repetitious. 20 21 Evidence may be presented in written form and all testimony must 22 be under oath. Hearsay evidence may be used to supplement or 23 explain other evidence, but shall not be sufficient alone to support a finding by me, unless it would be admissible over 24 25 objections in a civil action.

EXHIBITS SUBMITTED DURING THE ZHM HEARING

NONE

PARTY OF RECORD

NONE