Rezoning Application: MM 22-0452

Zoning Hearing Master Date:

May 16, 2022

BOCC Land Use Meeting Date: July 26, 2022



Development Services Department

1.0 APPLICATION SUMMARY

Applicant: Dallas Evans, P.E., AICP

FLU Category: RMU-35

Service Area: Urban

Site Acreage: Approx. 8.73 acres

Community

Plan Area:

Brandon

Overlay: None



Existing Approvals:

PD 02-0139; MM: 03-0251; 04-0277; 08-0789; PRS: 06-2175; 07-0500; 05-0287

The PD permits a mixture of 379,000-square-feet of retail, including single-tenant large-scale retail or big box, office or research corporate park uses, and 90 hotel rooms. Pursuant to conditions of approval, non-residential square footage may be converted to additional hotel rooms at a ratio of 190-sq.-ft. (non-residential) equal to one hotel room. **Recent Amendments: PRS 16-0746** modified the PD by increasing the allowable maximum building height from 65 ft. to 75 ft. in Pod A and B; removing a maximum 5 story-structure limit; and modification of condition 1 to clarify that the project is not subject to LDC Section 6.01.01, 2-to-1 setback requirement for structures over 20-feet in height.

Proposed Modifications:

The applicant is seeking a major modification to the existing Planned Development (PD) 02-0139, as modified by PRS 16-0746. The applicant is requesting to allow a second development option on the remaining undeveloped lots (identified in the proposed Option 2, PD site plan as "POD E") totaling approximately 8.73 acres. The applicant proposes two development options.

- Option 1 is the current plan, which allows a blending of uses, including retail and/or office/research park uses, and hotel rooms.
- Option 2 is to create an 8.73-acre Pod "E" from the existing 26.96-acre Pod "C" to allow up to 305-unit Multi-Family and 15,000 sq. ft. of retail uses.

Proposed Pod "E" comprises six (6) parcels, of approximately 8.73 acres and is identified by the Hillsborough County Property Appraiser with the following folio numbers: 72210.1316, 72210.1322, 72210.1308, 72210.1306, 72210.1304, 72210.1320.

Additional Information:	
PD Variation(s):	None Requested as part of this application
Waiver(s) to the Land Development Code:	There is an existing Waiver of additional setback of 2 feet for every foot over 20 feet in the conditions of approval for Option 1, which the applicant requests to also be applied to Option 2.

APPLICATION NUMBER: MM 22-0452

ZHM HEARING DATE: May 16, 2022

BOCC LUM MEETING DATE: July 26, 2022 Case Reviewer: Timothy Lampkin, AICP

Planning Commission Recommendation:

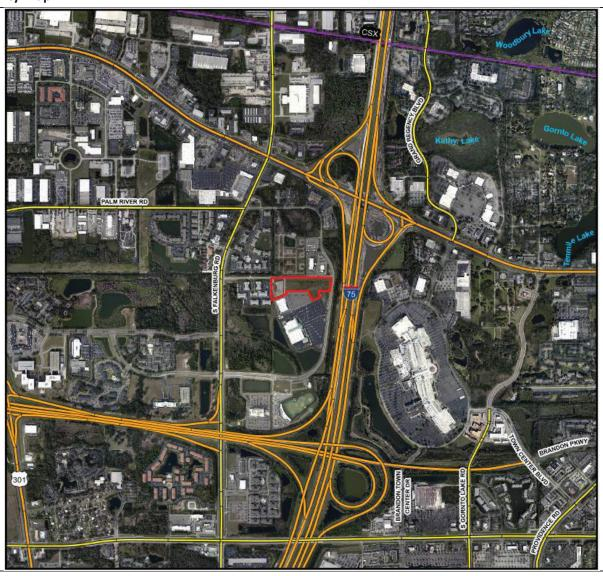
Consistent

Development Services Recommendation:

Approvable, subject to proposed conditions

2.0 LAND USE MAP SET AND SUMMARY DATA

2.1 Vicinity Map



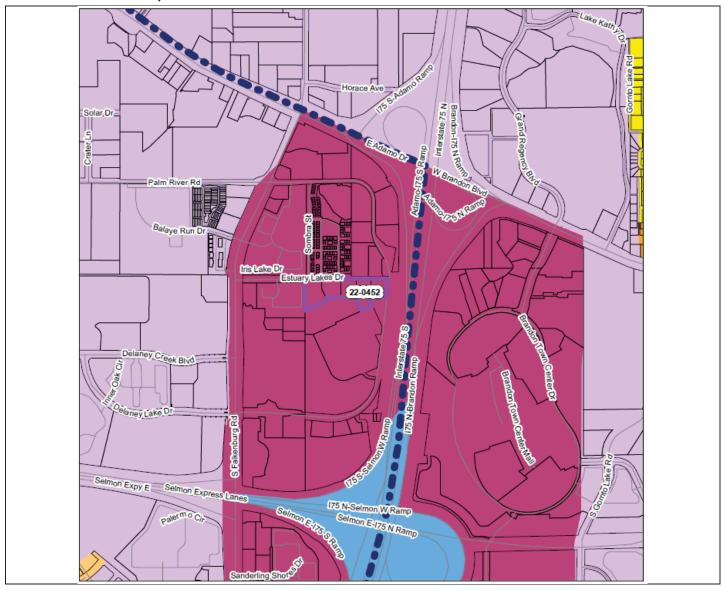
Context of Surrounding Area:

The subject property is located within approximately 8.73 acres within the 64.02-acre PD 02-0139/16-0746, on the south side of Estuary Lake Drive and west of Palm River Drive. The site is located within the Urban Service Area and located within the limits of the Brandon Community Planning Area. The I-75 and East Adamo interchange is approximately 4,500 feet away. Headed south approximately 4,200 ft. is the Leroy Selmon Expressway interchange.

- To the west is property located within PD 14-0157 and developed with a multi-family residential complex.
- To the north / northeast is Pod A and Pod B developed with office / retail, including a Carvana car dealership and Home 2 Suites Hilton, and located with PD 02-0139.
- To the northwest is an apartment complex.
- South is Pod "D" also located within the subject PD, and developed with retail, and big box type development including a Bass Pro Shop, a Tracker Marine Boating Center and Dave & Buster's.

2.0 LAND USE MAP SET AND SUMMARY DATA

2.2 Future Land Use Map



Subject Site Future Land Use Category:	Regional Mixed Use-35
Maximum Density/F.A.R.:	35 dwelling units per acre / 2.0 FAR
Typical Uses:	Residential, regional scale retail commercial, office and business park uses, research corporate park uses, light industrial, multi-purpose and clustered residential and / or mixed-use projects.

ZHM HEARING DATE: May 16, 2022 BOCC LUM MEETING DATE: July 26, 2022

Case Reviewer: Timothy Lampkin, AICP

2.0 LAND USE MAP SET AND SUMMARY DATA

2.3 Immediate Area Map



Adjacent Zonings and Uses								
Location:	Zoning:	Maximum Density/F.A.R. Permitted by Zoning District:	Allowable Use:	Existing Use:				
North	PD 02-0139/16-0746	0.5 FAR	Retail, office, corporate, hotel.	Retail, office, corporate, hotel.				
South	PD 02-0139/16-0746	0.5 FAR	Retail, office, corporate, hotel.	Retail, office.				
East	Palm River Road & I-75 Right-of-way	NA	Palmer River Rd. and Interstate 75 right-of-way	Palmer River Rd. and Interstate 75 right-of-way				
West	PD 14-0157	35 du/acre	MF residential	MF apartment/condo complex				

ZHM HEARING DATE: May 16, 2022 BOCC LUM MEETING DATE: July 26, 2022

2.0 LAND USE MAP SET AND SUMMARY DATA

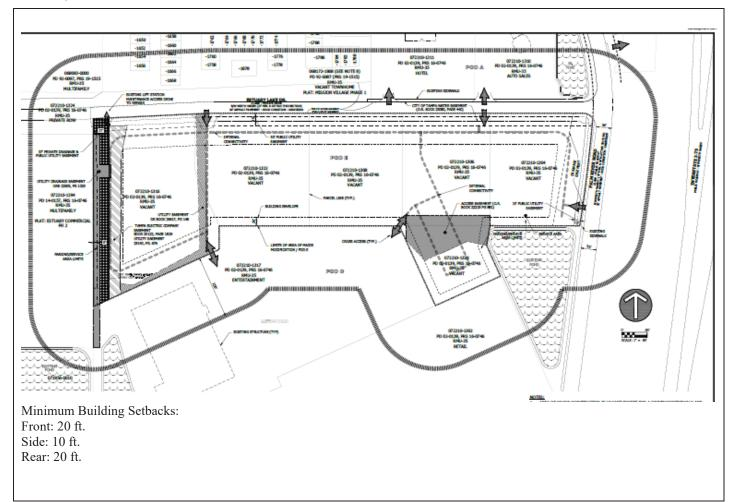
2.3 Existing Site Plan / Option 1 (partial provided below for size and orientation purposes. See Section 8.0 for full site plan)

Case Reviewer: Timothy Lampkin, AICP



2.0 LAND USE MAP SET AND SUMMARY DATA

2.3 Proposed Site Plan OPTION 2 (partial provided below for size and orientation purposes. See Section 8.0 for full site plan)



The majority of the original PD (PD 02-0139/PRS 16-0746) has been developed, with the exception of the subject properties. The proposed modifications include the following:

- Option 1 is the existing development option, which allows a blending of uses, including retail and/or office/research park uses, and hotel rooms.
- Option 2 is proposed to allow a second development option of 305-unit Multi-Family and 15,000 sq. ft. of retail
 uses on the remaining undeveloped lots (identified in the proposed PD site plan as "POD E") totaling
 approximately 8.73 acres.

The site is located at the southwest corner of Palm River Rd. and Estuary Lakes Dr. intersection. The overall 64.02-acre PD 02-0139/16-0746 is entitled to develop a maximum of 379,000-sq.-ft. of retail, corporate/research park and hotels. Per the applicant's calculations, 192,803 sq. ft. of retail uses and 125 hotel rooms have been constructed.

APPLICATION NUMBER:	MM 22-0452	
ZHM HEARING DATE:	May 16, 2022	
BOCC LUM MEETING DATE:	July 26, 2022	Case Reviewer: Timothy Lampkin, AICP

3.0 TRANSPORTATION SUMMARY (FULL TRANSPORTATION REPORT IN SECTION 9 OF STAFF REPORT)

Adjoining Roadways (check if applicable)								
Road Name	Classification	Current Conditions	Select Future Improvements					
Estuary Lakes Rd.	Private	4 Lanes ⊠ Substandard Road □ Sufficient ROW Width	 □ Corridor Preservation Plan ☒ Site Access Improvements ☒ Substandard Road Improvements □ Other 					
Palm River Rd.	County Local - Urban	4 Lanes ☐ Substandard Road ☐ Sufficient ROW Width	☐ Corridor Preservation Plan☐ Site Access Improvements☐ Substandard Road Improvements☐ Other					

Project Trip Generation ⊠ Not applicable for this request							
	Average Annual Daily Trips	A.M. Peak Hour Trips	P.M. Peak Hour Trips				
Existing	3,795	213	272				
Proposed	2,215	120	153				
Difference (+/-)	-1,580	-93	-153				

^{*}Trips reported are based on net new external trips unless otherwise noted.

Connectivity and Cross Access ⊠ Not applicable for this request								
Project Boundary	Primary Access	Additional Connectivity/Access	Cross Access	Finding				
North	Х	None	None	Meets LDC				
South		Vehicular &	Vehicular &	Meets LDC				
Jouth		Pedestrian	Pedestrian	MIEELS LDC				
East	Х	None	None	Meets LDC				
West		None	None	Meets LDC				
Notes:		•		<u> </u>				

4.0 Additional Site Information & Agency Comme	ents Summary		
Transportation	Objections	Conditions Requested	Additional Information/Comments
☐ Design Exception/Adm. Variance Requested	☐ Yes ☐N/A	⊠ Yes	See Staff Report.
☐ Off-Site Improvements Provided	⊠ No	□ No	See Stall Report.

APPLICATION NUMBER: MM 22-0452
ZHM HEARING DATE: May 16, 2022

BOCC LUM MEETING DATE: July 26, 2022 Case Reviewer: Timothy Lampkin, AICP

4.0 ADDITIONAL SITE INFORMATION & AGENCY COMMENTS SUMMARY

INFORMATION/REVIEWING AGENCY						
Environmental:	Comments Received	Objections	Conditions Requested	Additional Information/Comments		
Environmental Protection Commission	⊠ Yes □ No	☐ Yes ⊠ No	☐ Yes ⊠ No			
Natural Resources	☐ Yes ⊠ No	☐ Yes ☑ No	☐ Yes ⊠ No			
Conservation & Environ. Lands Mgmt.	☐ Yes ⊠ No	☐ Yes ☑ No	☐ Yes ⊠ No			
Check if Applicable:	☐ Potable W	Vater Wellfield Pro	tection Area			
☐ Wetlands/Other Surface Waters	☐ Significan	t Wildlife Habitat				
☐ Use of Environmentally Sensitive Land Credit		igh Hazard Area burban/Rural Scer	ic Corridor (Ca	auseway Blvd.)		
\square Wellhead Protection Area	☐ Other					
☐ Surface Water Resource Protection Area						
Public Facilities:	Comments Received	Objections	Conditions Requested	Additional Information/Comments		
Transportation ☑ Design Exc./Adm. Variance Requested	⊠ Yes	□ Yes	⊠ Yes	See Transportation		
☐ Off-site Improvements Provided	□ No	⊠ No	□ No	"Agency Review Comment Sheet".		
☐ Off-site Improvements Provided Service Area/ Water & Wastewater ☐ Urban ☐ City of Tampa ☐ Rural ☐ City of Temple Terrace	□ No ⊠ Yes □ No					

APPLICATION NUMBER: MM 22-0452 ZHM HEARING DATE: May 16, 2022 BOCC LUM MEETING DATE: July 26, 2022 Case Reviewer: Timothy Lampkin, AICP Impact/Mobility Fees: Option 1: Retail Center **General Office** (Per 1,000 s.f.) (Per 1,000 s.f.) Mobility: \$12,206 Mobility: \$7,502 Fire: \$313 Fire: \$158 Option 2: Retail (48,508 s.f.) (Fee estimate based on 1,200 s.f., MF Units 1-2 story) (Per 1,000 s.f.) (Per Unit) Mobility: \$12,206 * 48.508 = \$592,088.65 Mobility: \$5,995 * 305 = \$1,828,475 Fire: \$313 * 48.508 = \$15,183 Parks: \$1,555 * 305 = \$474,275 School: \$3,891 * 305 = \$1,186,755 Fire: \$249 * 305 = \$75,945 Total MF estimate: \$3,565,450 Urban Mobility, Central Parks/Fire - Option 1: 92,508 s.f. retail/office (not broken out); Option 2: 48,508 s.f. retail and 305 MF units

Comprehensive Plan:	Comments Received	Findings	Conditions Requested	Additional Information/Comments
Planning Commission				See Hillsborough County
☐ Meets Locational Criteria ☑N/A	⊠ Yes	☐ Inconsistent	□ Yes	City-County Planning Commission review
☐ Locational Criteria Waiver Requested	□No	⊠ Consistent	⊠ No	report for in-depth
☐ Minimum Density Met ☐ N/A				comments.

APPLICATION NUMBER: MM 22-0452
ZHM HEARING DATE: May 16, 2022

BOCC LUM MEETING DATE: July 26, 2022 Case Reviewer: Timothy Lampkin, AICP

5.0 IMPLEMENTATION RECOMMENDATIONS

5.1 Compatibility

The subject property is located on approximately 8.73 acres on the south side of U.S. Estuary Lakes Drive, between Palm River Drive and S. Falkenburg Road. The PD permits a mixture of retail, office, corporate, and hotel rooms. The subject area of this request is located within a newly proposed Pod "E" created from the existing Parcel "C", comprising six (6) parcels, of approximately 8.73 acres and is identified by the Hillsborough County Property Appraiser with the following folio numbers: 72210.1316, 72210.1322, 72210.1308, 72210.1306, 72210.1304, 72210.1320.

The applicant is requesting a Major Modification to previously approved PD 02-0139/PRS 16-0746 allow a second development Option 2, which the applicant proposes a development of up to 305 multifamily units and 15,000 square feet of retail uses. The lots which are subject to this application are the only remaining undeveloped lots within the PD.

EXISTING OPTION 1 PROPOSED OPTION 2

The existing (Option 1) allows the following:

1. Retail and/or office/research park, and hotel rooms:

The permitted non-residential square footage is allowed to be converted to additional hotel rooms at a ratio of 190 square feet to one hotel room.

The applicant is proposing to modify the existing PD zoning to accommodate future development. The modifications include the following in Option 2 (Pod E):

- 1. Up to 305 Multi-family units
- 2. Up to 15,000 sq. ft. of retail uses

The immediate area surrounding the subject property is predominantly located within the overall 64.02-acre PD 02-0139/16-0746. In the general vicinity, the entire site is surrounded by other properties within the subject PD zoning to the northeast and south. West is a multi-family development and east is Palm River Road and Interstate 75 right-of-way. The property is located within the Tampa Service Area and located within the limits of the Brandon Community Planning Area.

The property lies within the City of Tampa Wastewater Service Area and the applicant should contact the provider to determine the availability of wastewater service. EPC has determined that there are no wetlands present on the subject property.

The application does not request any variations to Land Development Code Parts 6.06.00 (Landscaping/Buffering). The site will comply with and conform to all other applicable policies and regulations, including but not limited to, the Hillsborough County Land Development Code. The site is not subject to the 2 to 1 additional setback requirement in Section 6.01.01 of the Land Development Code pursuant to the approved conditions of approval.

There is an existing Waiver of additional setback of 2 feet for every foot over 20 feet in the conditions of approval for Option 1, which the applicant requests to also be applied to the conditions for approval for Option 2. Staff finds the request supportable.

The proposed modifications to the PD are consistent with the subject property's underlying Future Land Use designation and are compatible with the surrounding development pattern. The site is within the limits of the Brandon Community Plan, specifically within the Urban Center district, which envisions this area as being developed with the most intense land uses and intended for regional shopping areas. The requested major modification supports the vision of the Brandon Community Plan. Overall, the proposed rezoning would allow for development that is consistent with the Goals, Objectives and Policies of the Future Land Use Element of the Unincorporated Hillsborough County Comprehensive Plan.

APPLICATION NUMBER: MM 22-0452

ZHM HEARING DATE: May 16, 2022

BOCC LUM MEETING DATE: July 26, 2022 Case Reviewer: Timothy Lampkin, AICP

5.2 Recommendation

The proposed project with the proposed development standards, existing scale and restrictions is found to be compatible with nearby development patterns. Based upon the above, staff finds the request **approvable**.

BOCC LUM MEETING DATE: July 26, 2022 Case Reviewer: Timothy Lampkin, AICP

6.0 PROPOSED CONDITIONS

Approval of the request, subject to the conditions listed below, is based on the general site plan submitted April 27, 2022.

1. The project shall be permitted the following maximum uses and subject to the development standards identified in the table below.

Option 1: 379,000 square feet of retail (including single-tenant large scale retail or big box), office or research corporate park uses, and/or 90-rooms hotel, as shown in the table below.

The permitted non-residential square footage may be converted to additional hotel rooms and vice versa at a ratio of 190 square feet = one (1) hotel room.

					D	evelopn	nent Sumn	nary							
Pods	Acres Net (Wetlands) Gross		Proposed Use	Minimu	n Building	Setbacks	Min. Bldg. ² Separation	Min. Lot Width	Min. Lot Area	Max. Non- Residential GLA ⁵	Max. ⁵ Units	Max. ⁶ Height	Max. Gross FAR/ Density	Max. Bldg. Coverage	Max. Impervious Surface Ratio
А	9.98± (0.5±) 10.48±	1	RETAIL AND / OR	Front 20'	Side	Rear 20'	20'	70'	7,000 SF	379,000 SF	N/A	<u>75'</u>	0.50	40%	75%
В	5.43± (<u>0.48±)</u> 5.91±	1	OFFICE / RESEARCH CORPORATE PARK								_	5 STORIES/ 65'			
С	26.96± (2.06±) 29.02±	1	HOTEL	20'	10'	20'	20'	70'	7,000 SF	N/A	90	6 STORIES/	0.50	40%	75%
D	18.42± (0.19±) 18.61±	1										70'			
TOTAL	60.79± (3.23±) 64.02±	1								379,000 SF ⁵	<u>90</u> HOTEL⁵		0.50 AND 17 UNITS / ACRE		

The site is not subject to the 2 to 1 additional setback requirement in Section 6.01.01 of the Land Development Code.

Option 2: That portion of the overall project that lies within the boundary of Option 2 may be developed with up to 305 multifamily units and 15,000 SF of CN uses subject to the criteria below:

- Minimum Building Setbacks:
 - o Front: 20'
 - o Side: 10'
 - o Rear: 20'
- Minimum Building Separation: 20' (retail uses may be contiguous and not required to comply with minimum building separation)
- Minimum Lot Width: 70'
- Minimum Lot Area: 7,000 SF
- Max Height: 6 Stories / 70'

APPLICATION NUMBER:	MM 22-0452
ZHM HEARING DATE:	May 16, 2022
DOCC LLINA NACETINIC DATE.	1

BOCC LUM MEETING DATE: July 26, 2022 Case Reviewer: Timothy Lampkin, AICP

Max Gross FAR: 0.50

• Max Building Coverage: 40%

The permitted non-residential square footage may be converted to additional hotel rooms and vice versa at a ratio of 190 square feet = one (1) hotel room.

FAR/Density, maximum building coverage, and maximum impervious surface ratio shall be calculated over the overall Option 2 consisting of folios 72210.1316, 72210.1322, 72210.1308, 72210.1306, 72210.1304, 72210.1320.

The site is not subject to the 2 to 1 additional setback requirement in Section 6.01.01 of the Land Development Code.

- 2. An Evaluation of the property identified a number of significantly mature trees. The stature of these trees would warrant every effort to minimize their removal. The applicant is encouraged prior to submittal of preliminary plans through the Land Development Code's Site Development or Subdivision process to consult with staff of the Natural Resources Unit for design input addressing these trees.
 - An evaluation of the property identified a number of existing trees qualifying as Grand Oaks as defined by the Land Development Code. The existence of these trees shall require identification of their location on the submitted preliminary plan/plat through the Site Development/Subdivision Review process. Design efforts are to be displayed on the submitted preliminary plan to avoid adverse impacts to these trees.
- 3. The applicant shall show the ability to provide both vehicular and pedestrian cross access to all Planned Developments to the west and south of the general site plan submitted for certification. The provision of said cross access points shall be subject to a determination by County staff during the preliminary construction plan approval process that cross access points are required pursuant to criteria set forth in Section 6.04.03.Q of the Land Development Code.
- 4. Approval of this zoning petition by Hillsborough County does not constitute a guarantee that the EPC approvals/permits necessary for the development as proposed will be issued, does not itself serve to justify any impact to wetlands, and does not grant any implied or vested right to environmental approvals.
 - 4.1 The total amount of project entitlements permitted on the site will be subject to formal delineation of on-site conservation areas, preservation areas and water bodies and final calculation of maximum density/intensity (FAR) permitted by the Comprehensive Plan in accordance with the Environmentally Sensitive Lands Credits requirement of the Comprehensive Plan. If the maximum number of units and/or maximum square footage for the project as permitted herein exceeds the maximum density/intensity (FAR) permitted by the Comprehensive Plan, per the Environmentally Sensitive Lands Credits requirement, the number of dwelling units and/or square footage allowed in the project shall decrease as necessary to conform to the Comprehensive Plan.
 - 4.2 In the event the EPC determines that the proposed wetland impacts depicted on the site plan, in whole or in part, are not necessary for reasonable use of the property pursuant to Chapter 1-11, Rules of the EPC, the applicant way be required to repetition Hillsborough County for

APPLICATION NUMBER:	MM 22-0452
ZHM HEARING DATE:	May 16, 2022
BOCCILIM MEETING DATE:	July 26, 2022

BOCC LUM MEETING DATE: July 26, 2022 Case Reviewer: Timothy Lampkin, AICP

modification of the site plan, subject to modification criteria as outlined within the Land Development Code.

- 5. The applicant may be permitted one right-in/right-out access onto Falkenburg Road. The general design shall be regulated by the Hillsborough County Access Management regulations.
- 6. The applicant shall be required to connect to Palm River Road north of the site.
- 7. The applicant shall extend Palm River Road from the applicant's current existing limits south to the applicant's southern property boundary (the "Palm River Road Extension"). Palm River Road Extension shall be constructed as a two lane collector roadway consistent with the Hillsborough County Corridor Preservation Plan. The applicant shall also dedicate and convey a minimum of sixty-four feet of the right-of-way for the construction of the Palm River Road Extension as a two lane collector roadway. The roadway shall be designed to meet Hiss borough County standards. Nothing in these conditions of approval shall be deemed to preclude the Developer from entering into a Development Agreement with the County to determine whether the construction and dedication of right-of-way for the Palm River Road Extension may be part of the concurrency mitigation for the project and/or may be eligible for impact fee offsets, consistent with the Hillsborough County Consolidated Impact Assessment Program Ordinance # 96-29, as amended.
- 8. The applicant shall be required to construct a northbound right turn lane at the project's driveway on Falkenburg Road. The turn lane shall be constructed to FDOT standard Index 301.
- 9. The applicant shall provide cross access to the southern parcel (MM 08-0787) via the Palm River Road extension.
- 10. The applicant shall provide pedestrian interconnectivity between uses and to adjacent parcels, where applicable.
- 11. Prior to Preliminary Site Plan approval, the applicant may be required to provide documentation at Preliminary Site Plan submittal regarding the existing pavement width and right-of-way along Palm River Road within the subject property. Subject to the results, the developer may be required to improve/widen Palm River Road adjacent to the site to Hillsborough County Transportation Technical Manual standards. If the Developer can provide signed and sealed documentation that the current standards for a two lane collector roadway, based on the Hillsborough County Transportation Technical Manual, then de Developer may not be required to dedicated right-of-way or upgrade a portion and/or widen the roadway.
- 12. Where applicable and as determined by County Staff the Developer shall construct sidewalks within the right-of-way along all roadways adjacent to the property boundaries and along both sides of all internal roadways. The sidewalks shall be a minimum of five (5) feet. Pedestrian interconnectivity shall be provided between uses and adjacent parcels. All internal sidewalks shall meet the accessibility requirements for the Americans with Disabilities Act and/or Florida Accessibility Code.
- 13. If the MM 22-0452 is approved, the County Engineer will approve the Design Exception (dated May 3, 2022 and found approvable on May 3, 2022), for Estuary Lakes Dr. substandard road improvements. As Estuary Lakes Dr. is a substandard urban collector roadway, the developer will be required to make

APPLICATION NUMBER: MM 22-0452
ZHM HEARING DATE: May 16, 2022

BOCC LUM MEETING DATE: July 26, 2022 Case Reviewer: Timothy Lampkin, AICP

certain improvements to Estuary Lakes Dr. between S. Falkenburg Rd. and Palm River Rd. consistent with the Design Exception including:

- a. No bike lanes; and,
- b. Provide a new 5-foot sidewalk along the project frontage.
- 14. The developer shall construct an eastbound right turn lane at the westernmost project full access connection on Estuary Lakes Dr. with the initial increment of development.
- 15. Cross access between the subject site (POD E) and foilo#72210.1317 (POD C) shall be provided as shown on the PD site plan.
- 16. Notwithstanding anything herein or shown on the PD site plan to the contrary, bicycle and pedestrian access may be permitted anywhere along PD boundaries.
- 1317. Construct a covered transit stop per the LDC and HARTline standards to serve future transit service. The transit stop shall have a sidewalk connection to all adjacent sidewalks and shall have a sidewalk connection to the edge of roadway pavement on Falkenburg Road.
- 1418. Billsboards and pole signs shall be prohibited.
- 15-19. Approval of this application does not ensure that water will be available at the time when the applicant seeks permits to actually develop.
 - 156.1 Any future modification to this site shall comply with the requirements of the Stormwater Technical Manual. No off-site runoff shall be blocked or increased.
- 1620. The development of the project shall proceed in strict accordance with the terms and conditions contained in the Development Order, the General Site Plan, the land use conditions contained herein, and all applicable rules, regulations, and ordinances of Hillsborough County.
- 1721. If the notes and/or graphic on the site plan are in conflict with specific zoning conditions and/or the Land Development Code (LDC) regulations, the more restrictive regulation shall apply, unless specifically conditioned otherwise. References to development standards of the LDC in the above stated condition shall be interpreted as the regulations in effect at the time of preliminary site plan/plat approval.
- 1822. Effective as of February 1, 1990, this development order/permit shall meet the concurrency requirements of Chapter 163, Part II, Florida Statues. Approval of this development order/permit does not constitute a guarantee that there will be public facilities at the time of application for subsequent development orders or permits.
- 1923. Within 90 days of approval by Hillsborough County Board of County Commissioners, the applicant shall submit to the Development Services Department a revised General Development Plan for certification which confirms the notes and graphic of the plan to the conditions outlined above and the Land Development Code (LCD). Subsequent to certification of the plan, if it is determined the certified plan does not accurately reflect the conditions of approval and requirements of the LDC, said plan will be deemed invalid and certification of a revised plan will be required.

APPLICATION NUMBER: MM 22-0452

ZHM HEARING DATE: May 16, 2022

BOCC LUM MEETING DATE: July 26, 2022 Case Reviewer: Timothy Lampkin, AICP

Zoning Administrator Sign Off:

J. Brian Grady Fri May 6 2022 11:44:09

SITE, SUBDIVISION AND BUILDING CONSTRUCTION IN ACCORDANCE WITH HILLSBOROUGH COUNTY SITE DEVELOPMENT PLAN & BUILDING REVIEW AND APPROVAL.

Approval of this re-zoning petition by Hillsborough County does not constitute a guarantee that the project will receive approvals/permits necessary for site development as proposed will be issued, nor does it imply that other required permits needed for site development or building construction are being waived or otherwise approved. The project will be required to comply with the Site Development Plan Review approval process in addition to obtain all necessary building permits for on-site structures.

APPLICATION NUMBER: MM 22-0452

ZHM HEARING DATE: May 16, 2022


BOCC LUM MEETING DATE: July 26, 2022 Case Reviewer: Timothy Lampkin, AICP

7.0 ADDITIONAL INFORMATION AND/OR GRAPHICS

APPLICATION NUMBER: MM 22-0452
ZHM HEARING DATE: May 16, 2022

BOCC LUM MEETING DATE: July 26, 2022 Case Reviewer: Timothy Lampkin, AICP

8.0 PROPOSED SITE PLAN (FULL) OPTION 1 (EXISTING)

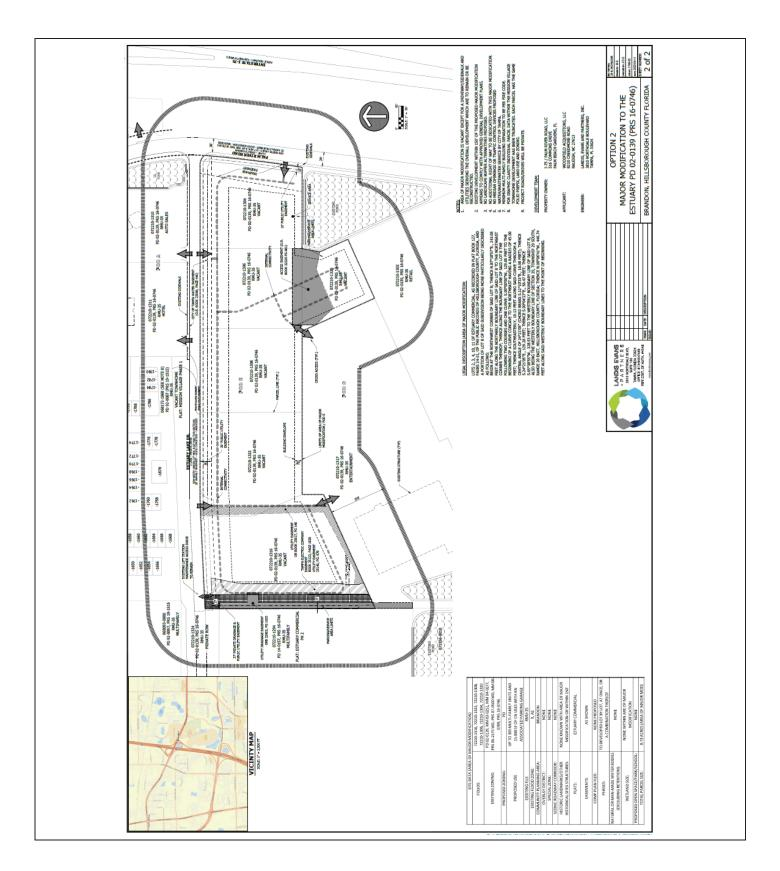


ZHM HEARING DATE: May 16, 2022 BOCC LUM MEETING DATE: July 26, 2022

MM 22-0452

APPLICATION NUMBER:

8.0 PROPOSED SITE PLAN (FULL) OPTION 2



APPLICATION NUMBER: MM 22-0452

ZHM HEARING DATE: May 16, 2022

BOCC LUM MEETING DATE: July 26, 2022 Case Reviewer: Timothy Lampkin, AICP

9.0 FULL TRANSPORTATION REPORT (see following pages)

AGENCY REVIEW COMMENT SHEET

REVIEW	ng Technician, Development Services Department (ER: Richard Perez, AICP (NG AREA: BR/Central)	DATE: 5/4/2022 AGENCY/DEPT: Transportation PETITION NO: MM 22-0452
	This agency has no comments.	
	This agency has no objection.	
X	This agency has no objection, subject to the listed or attach	ned conditions.
	This agency objects for the reasons set forth below.	

CONDITIONS OF ZONING APPROVAL

- If the MM 22-0452 is approved, the County Engineer will approve the Design Exception (dated May 3, 2022 and found approvable on May 3, 2022), for Estuary Lakes Dr. substandard road improvements. As Estuary Lakes Dr. is a substandard urban collector roadway, the developer will be required to make certain improvements to Estuary Lakes Dr. between S. Falkenburg Rd. and Palm River Rd. consistent with the Design Exception including:
 - a. No bikelanes; and,
 - b. Provide a new 5-foot sidewalk along the project frontage.
- The developer shall construct an eastbound right turn lane at the westernmost project full access connection on Estuary Lakes Dr. with the initial increment of development.
- Cross access between the subject site (POD E) and foilo#72210.1317 (POD C) shall be provided as shown on the PD site plan.
- Notwithstanding anything herein or shown on the PD site plan to the contrary, bicycle and pedestrian access may be permitted anywhere along PD boundaries.

PROJECT SUMMARY AND ANALYSIS

The applicant is requesting to modify PD 02-0139, as amended most recently by PD 16-0746, to allow a second development option of 305-unit Multi-Family and 15,000 sf Retail uses on the remaining undeveloped lots (identified in the proposed PD site plan as "POD E") totaling +/- 8.73 acres designated as Regional Mixed Use 35 (RMU-35) future land use category. The site is located at the southwest corner of Palm River Rd. and Estuary Lakes Dr. intersection.

The larger PD is entitled to develop a maximum of 379,000 sf of retail, corporate/research park and hotels. Per the applicant's calculations, 192,803 sf of retail uses and 125 hotel rooms have been constructed. The specific undeveloped subject site is currently designated for hotel uses (described in the existing PD as POD "C".

Trip Generation Analysis

The applicant submitted a trip generation and site access analysis as required by the Development Review Procedures Manual (DRPM). Staff has prepared a comparison of the trips potentially generated under the existing and proposed zoning designations, utilizing a generalized worst-case scenario. Data presented below is based on the Institute of Transportation Engineer's Trip Generation Manual, 10th Edition.

Approved PD Entitlements (Existing Development Option):

Zoning, Lane Use/Size	24 Hour Two-Way Volume 3,795	Total Peak Hour Trips	
·		Two-Way Volume	AM
PD: 454 Hotel Rooms (ITE LUC 310)	3,795	213	272

Proposed PD Modification (Second Development Option):

Zoning, Lane Use/Size	24 Hour	Total Peak Hour Trips	
27	Two-Way Volume	AM	PM
PD: 305 Multi-Family Units (ITE LUC 221)	1659	110	134
PD: 15,000 sf, Shopping Center (ITE LUC 822)	556	14	57
Internal Capture	N/A	4	22
Passerby Trips	N/A	0	16
Net Trips	2,215	120	153

Trip Generation Difference:

Zoning, Lane Use/Size	24 Hour Two-Way Volume	Total Peak Hour Trips	
Zonning, Lane Ose/Size	Two-Way Volume	AM	PM
Difference (+/-)	-1,580	-93	-119

The proposed rezoning would allow a second development option that, if constructed, would generally result in less potentially generated trips than the existing entitlements by -1,580 average daily trips and -93 trips in the a.m. peak hour, and -119 trips in the p.m. peak hour.

TRANSPORTATION INFRASTRUCTURE SERVING THE SITE

The site has frontage on Estuary Lakes Dr. and Palm River Rd.

Estuary Lakes Dr. is a private, substandard 2-lane, undivided collector roadway characterized by +/- 11-foot lanes, curb and gutter within right of way that varies between +/- 27 and 63 feet along the project frontage. There is a +/-5-foot sidewalks along approximately 530ft of the north side of the road and no bike lanes within the vicinity of the project frontage.

An urban collector roadway (TS-4) typical section requires 11ft travel lanes, 7ft buffered bikelanes and 5ft sidewalks on both sides. The applicant is requesting a design exception to determine appropriate improvements to address the roadway's substandard condition. It should be noted that the County is in the process of acquiring Estuary Lakes Dr. from the developer. Per the proposed terms of agreement, the

owner/developer will be required to make certain improvements along the entirety of the roadway, from Falkenburg Rd. to Palm River Rd., separate from this applicant's design exception to improve the roadway to the TS-4 typical section. The requested design exception is discussed further herein below.

Palm River Rd. is a 2-lane, urban local roadway owned by the County. The roadway is characterized by +/- 12-foot lanes and curb and gutter within right of way that varies from +/- 57 to 69 feet. There is a +/- 5-foot sidewalk on the west side, +/- 6-foot sidewalk on the east side, and 4-foot bike lanes on both sides within the vicinity of the project frontage.

SITE ACCESS

The subject site has one existing full access connection on Estuary Lakes Dr. that is shared with the commercial/retail (Dave and Buster's) site to the south. Additionally, there is an existing utility driveway on Estuary Lakes Drive that is utilized solely for maintenance of an existing lift station. This request proposes to construct an additional full access connection on Estuary Lakes Dr. and another full access connection on Palm River Rd.

The site access study provided by the applicant indicates that a 195-foot eastbound right turn lane will be required at the western project driveway on Estuary Lakes Dr.; however, a westbound left turn lane is not warranted. Turn lanes are not warranted at the other project access connections.

The PD site plan provides vehicular and pedestrian cross access to the development parcel within the PD (to the south) to be constructed at the time of site construction consistent with LDC, Section 6.04.03. Q. and the Transportation Technical Manual.

Consistent with LDC, Sec. 6.03.02 sidewalks are required along the project's roadway frontages and internal to site. Notwithstanding anything herein or shown on the PD site plan to the contrary, bicycle and pedestrian access may be permitted anywhere along PD boundaries.

REQUESTED DESIGN EXCEPTION - ESTUARY LAKES DRIVE

As Estuary Lakes Dr. is a substandard collector roadway, the applicant's Engineer of Record (EOR) submitted a Design Exception request for Estuary Lakes Dr. (on May 3, 2022) to determine the specific improvements that would be required by the County Engineer. Based on factors presented in the Design Exception request, the County Engineer found the Design Exception request approvable (on May 3, 2022). The developer will be required to make certain improvements to Estuary Lakes Dr. between S. Falkenburg Rd. and Palm River Rd. consistent with the Design Exception including:

- a. No bikelanes; and,
- b. Provide a new 5-foot sidewalk along the project frontage.

If this zoning is approved, the County Engineer will approve the Design Exception request.

LEVEL OF SERVICE (LOS)

Estuary Lakes Dr. and the segment of Palm River Rd, in the vicinity of the subject property are not regulated roadways.

Transportation Comment Sheet

3.0 TRANSPORTATION SUMMARY (FULL TRANSPORTATION REPORT IN SECTION 9 OF STAFF REPORT)

Adjoining Roadways (check if applicable)					
Road Name	Classification	Current Conditions	Select Future Improvements		
Estuary Lakes Rd.	Private	2 Lanes ⊠ Substandard Road □Sufficient ROW Width	 □ Corridor Preservation Plan ☑ Site Access Improvements ☑ Substandard Road Improvements □ Other 		
Palm River Rd.	County Local - Urban	2 Lanes □ Substandard Road ⊠ Sufficient ROW Width	☐ Corridor Preservation Plan☐ Site Access Improvements☐ Substandard Road Improvements☐ Other		

Project Trip Generation □ Not applicable for this request					
	Average Annual Daily Trips	P.M. Peak Hour Trips			
Existing	3,795	213	272		
Proposed	2,215	120	153		
Difference (+/-)	-1,580	-93	-153		

^{*}Trips reported are a comparison of the difference between current development potential and the new proposed development option; and not net new external trips.

Connectivity and Cross Access ☐ Not applicable for this request					
Project Boundary	Primary Access	Additional Connectivity/Access	Cross Access	Finding	
North	Х	None	None	Meets LDC	
South		Vehi cular & Pedestrian	Vehicular & Pedestrian	Meets LDC	
East	Х	None	None	Meets LDC	
West		None	None	Meets LDC	
Notes:					

Design Exception/Administrative Variance Dot applicable for this request		
Road Name/Nature of Request	Туре	Finding
Estuary Lakes Dr./Substandard Roadway	Design Exception Requested	Approvable
Notes:		

4.0 Additional Site Information & Agency Comments Summary				
Transportation	Objections	Conditions Requested	Additional Information/Comments	
☑ Design Exception/Adm. Variance Requested☐ Off-Site Improvements Provided	☐ Yes ☐ N/A ⊠ No	⊠ Yes □ No	See report.	

Perez, Richard

From: Williams, Michael

Sent: Tuesday, May 3, 2022 5:28 PM

To: Steven Henry

Cc: Dallas Evans; Tirado, Sheida; Perez, Richard; PW-CEIntake; Lampkin, Timothy

Subject: FW: MM 22-0452 Updated DE Review

Attachments: 22-0452 DEReg 05-03-22.pdf

Importance: High

Steve -

I have found the attached Section 6.04.02.B. Design Exception (DE) for PD 22-0452 APPROVABLE.

Please note that it is you (or your client's) responsibility to follow-up with my administrative assistant, Ingrid Padron (padroni@hillsboroughcounty.org or 813-307-1709) after the BOCC approves the PD zoning or PD zoning modification related to below request. This is to obtain a signed copy of the DE/AV.

If the BOCC denies the PD zoning or PD zoning modification request, staff will request that you withdraw the AV/DE. In such instance, notwithstanding the above finding of approvability, if you fail to withdraw the request, I will deny the AV/DE (since the finding was predicated on a specific development program and site configuration which was not approved).

Once I have signed the document, it is your responsibility to submit the signed AV/DE(s) together with your initial plat/site/construction plan submittal. If the project is already in preliminary review, then you must submit the signed document before the review will be allowed to progress. Staff will require resubmittal of all plat/site/construction plan submittals that do not include the appropriate signed AV/DE documentation.

Lastly, please note that it is critical to ensure you copy all related correspondence to <u>PW-CEIntake@hillsboroughcounty.org</u>

Mike

Michael J. Williams, P.E.

Director, Development Review County Engineer

Development Services Department

P: (813) 307-1851 M: (813) 614-2190

E: Williamsm@HillsboroughCounty.org

W: HCFLGov.net

Hillsborough County

601 E. Kennedy Blvd., Tampa, FL 33602

Facebook | Twitter | YouTube | LinkedIn | HCFL Stay Safe

From: Tirado, Sheida < Tirado S@hillsboroughcounty.org>

Sent: Tuesday, May 3, 2022 4:05 PM

To: Williams, Michael < Williams M@Hillsborough County. ORG>

Cc: Perez, Richard < PerezRL@hillsboroughcounty.org>

Subject: MM 22-0452 Updated DE Review

Importance: High

Hello Mike,

The attached De is approvable to me, please include the following people in your email response.

shenry@lincks.com
devans@landisevans.com
LampkinT@hillsboroughcounty.org
PerezRL@hillsboroughcounty.org

Best Regards,

Sheida L. Tirado, PE (she/her/hers)

Transportation Review ManagerDevelopment Services Department

P: (813) 276-8364

E: tirados@HCFLGov.net

W: HCFLGov.net

Hillsborough County

601 E. Kennedy Blvd., Tampa, FL 33602

Facebook | Twitter | YouTube | LinkedIn | HCFL Stay Safe

Please note: All correspondence to or from this office is subject to Florida's Public Records law.

From: Zoning Intake-DSD <ZoningIntake-DSD@hillsboroughcounty.org>

Sent: Tuesday, May 3, 2022 1:28 PM

To: Tirado, Sheida < <u>TiradoS@hillsboroughcounty.org</u>>; Timoteo, Rosalina < <u>TimoteoR@HillsboroughCounty.ORG</u>>; Perez, Richard < PerezRL@hillsboroughcounty.org>

Cc: Rome, Ashley <RomeA@hillsboroughcounty.org>; Padron, Ingrid <PadronI@hillsboroughcounty.org>; Lampkin,

Timothy <LampkinT@hillsboroughcounty.org>

Subject: RE: MM 22-0452 Updated Design Exception

Good Afternoon,

Intake does not upload revised or additional documents. We forward them to the hearing tech and Ashley. Once they are uploaded, they will let you know.

Respectfully,

Clare Odell

Planning & Zoning Technician

Development Services Department (DSD)

P: (813) 276-8680 | VoIP: 39680

M: (813) 272-5600

E: odellcl@hillsboroughcounty.org

W: HillsboroughCounty.Org

Hillsborough County

601 E. Kennedy Blvd., Tampa, FL 33602

Facebook | Twitter | YouTube | LinkedIn | HCFL Stay Safe

Please note: All correspondence to or from this office is subject to Florida's Public Records law.



LINCKS & ASSOCIATES, INC.

May 3, 2022

Mr. Michael Williams, PE County Engineer Development Review Director Hillsborough County 601 East Kennedy Blvd., 20th Floor Tampa, FL 33602

Re: Estuary

Folio Number - 72210.1316

MM 22-0452

Lincks Project No. 22025

The purpose of this letter is to request a Design Exception to the Hillsborough County Transportation Technical Manual per Section 1.7.2 to meet Land Development Code Section 6.04.03L for Estuary Lakes Drive from Falkenburg Road to Pam River Road. The developer proposes a Major Modification to the Estuary Planned Development (PD) for the parcel located south of Estuary Lakes Drive and west of Palm River Road within the PD. The parcel is proposed to be rezoned to allow following land uses:

- Multi-Family 305 Dwelling Units
- Retail 15,000 Square Feet

The access for the subject parcel is to be as follows:

- Existing retail access to Estuary Lakes Drive
- One (1) full access to Estuary Lakes Drive to align with the existing Carvana Access
- One (1) full access to Palm River Road

Estuary Lakes Drive is not shown in the Hillsborough County Functional Classification Map. However, it is our understanding the roadway is to be designated as a collector roadway. The subject site is within the Hillsborough County Urban Service Area.

Table 1 provides the trip generation for the proposed development.

The request is for a Design Exception to TS-4 of the Hillsborough County Transportation Technical Manual for Estuary Lakes Drive from Falkenburg Road to Palm River Road. This segment of Estuary Lakes Drive is currently a two (2) lane roadway. The following exceptions are requested to accommodate the proposed project.

Mr. Mike Williams May 3, 2022 Page 2

- 1. Bike Lanes TS-4 has 7 foot buffered bike lanes. The existing roadway does not have bike lanes.
- 2. Sidewalk TS-4 has sidewalk on both sides of the roadway. There is currently sidewalk along portion of the subject section of the roadway.

The justification for the Design Exception is as follows:

- 1. The subject parcel has limited frontage along Estuary Lakes Boulevard.
- 2. In conjunction, Hillsborough County is excepting the roadway sidewalk is to be constructed along specific sections of the roadway. In addition, the developer of the property along the north side of the road is to construct the sidewalk at the time of development of that parcel.
- 3. The developer of the subject parcel will construct sidewalk along the property frontage.

Figure 1 illustrates the limits of the proposed improvements and Figure 2 illustrates the proposed Typical Section.

Based on the above, it is our opinion, the proposed improvements to Estuary Lakes Drive will mitigate the impact of the project and meet the intent of the Transportation Technical Manual to the extent feasible.

Mr. Mike Williams May 3, 2022 Page 3

	e to contact us if you have any questions or require any additional
information.	
Best Regards,	
Dest Hegalds,	
Steven J Henry	
President	Inc.
Lincks & Associates, P.E. #51555	inc.
	č
Based on the inform	nation provided by the applicant, this request is:
	indion provided by the approxim, the respective
	Disapproved
	Approved
	Approved with Conditions
-	her questions or you need clarification, please contact Sheida
L. Tirado, P.E.	
	Sincerely,
	Sincerely,
	Sincerely, Michael J. Williams
	Michael J. Williams
	w

TABLE 1

ESTIMATED PEAK HOUR PROJECT TRIP ENDS (1)

8				
PM Peak Hour Trip Ends	Total	73 46 119	104	223
Peak rip Er	Out	46	52	86
PM	드	73	52	125
AM Peak Hour Trip Ends	Total	123	35	158
Peak ip En	Ont	28 95 123	4	109 158
AM T	듸	28	21	49
Daily	Trip Ends	1,385	817	2,202
	Size	305 DU's	15,000 SF	Total
믵	LUC	221	822	
Land	Use	Multi-Family	Retail	

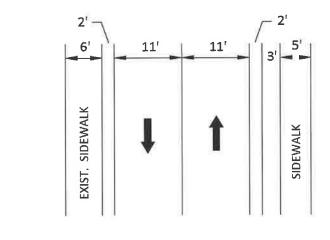
(1) Source: ITE Trip Generation Manual, 11th Edition, 2021.

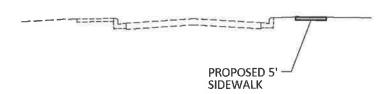


FALKENBURG ROAD

FIGURE 1


Mr. Mike Williams May 3, 2022 Page 6







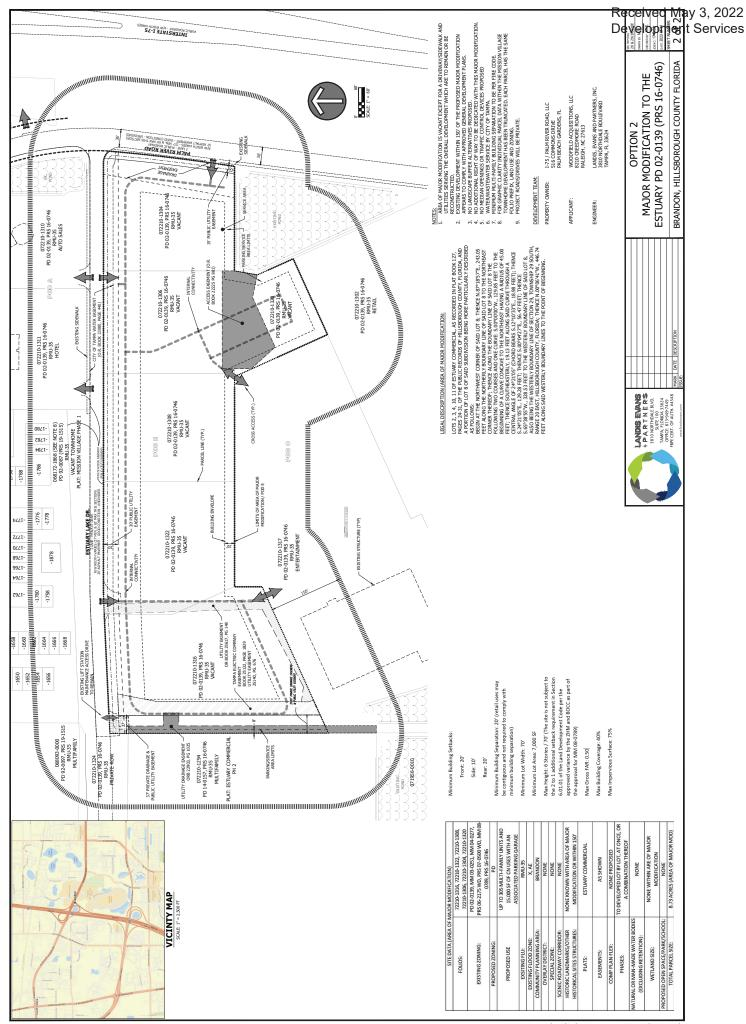
TYPICAL SECTION ESTUARY LAKES DRIVE

FIGURE 2

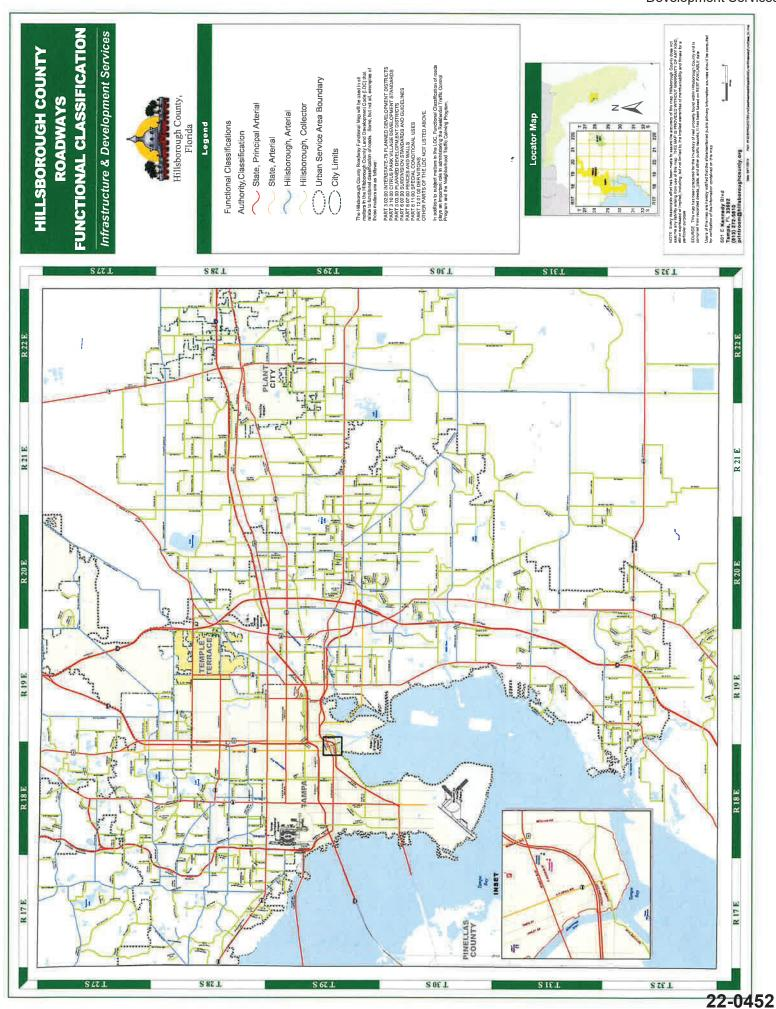








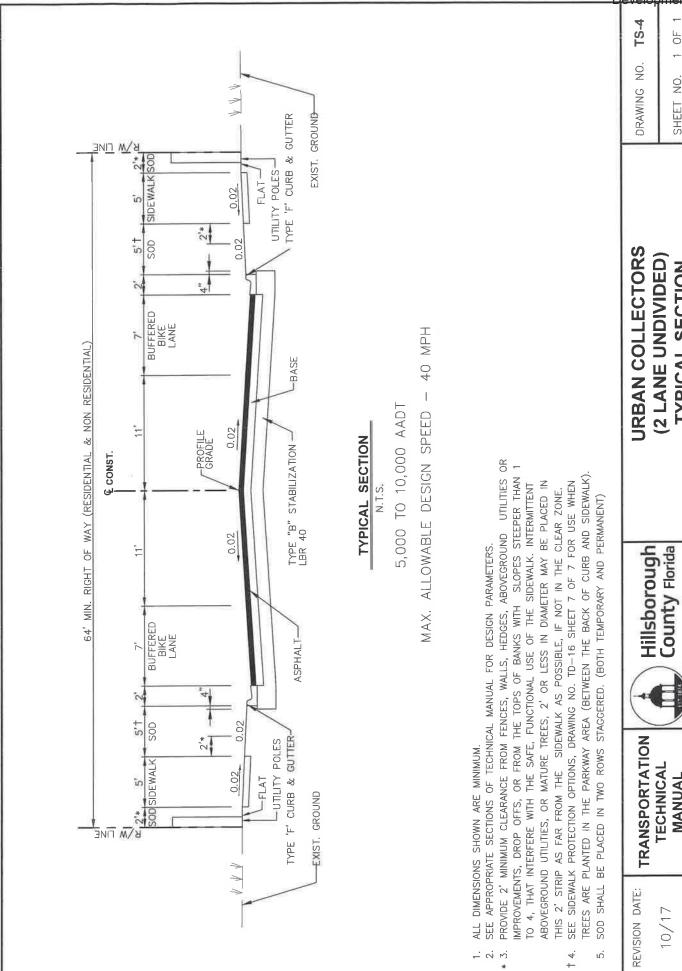
	Received May 3, 2022 Development Serviçe:
	20.000
HILLSBOROUGH COUNTY ROADWAY FUNCTIONAL CLASSIFICATION MAP	,
	4
LINCKS & ASSOCIATES, INC.	



	Received May 3, 2022 Development Services
	Bovelepinent convides
TS-4	

LINCKS & ASSOCIATES, INC.

Received May 3, 2022 Development Services **TS-4** OF. DRAWING NO. SHEET NO. **URBAN COLLECTORS** (2 LANE UNDIVIDED) TYPICAL SECTION SLOPES STEEPER THAN 1 Hillsborough County Florida TECHNICAL MANUAL



COUNTY OF HILLSBOROUGH

RECOMMENDATION OF THE LAND USE HEARING OFFICER

APPLICATION NUMBER: MM 22-0452

DATE OF HEARING: May 16, 2022

APPLICANT: Woodfield Acquisitions, LLC

PETITION REQUEST: The Major Modification request is to

modify PD 02-0139 to allow a second development option which would permit up to 305 multi-family dwelling units and 15,000 square feet of retail land uses

LOCATION: 60 feet southwest of the intersection of

Palm River Rd. and Estuary Lakes Dr.

SIZE OF PROPERTY: 8.73 acres, m.o.l.

EXISTING ZONING DISTRICT: PD 02-0139

FUTURE LAND USE CATEGORY: RMU-35

SERVICE AREA: Urban

COMMUNITY PLAN: Brandon

DEVELOPMENT REVIEW STAFF REPORT

1.0 APPLICATION SUMMARY

Applicant: Dallas Evans, P.E., AICP

FLU Category: RMU-35

Service Area: Urban

Site Acreage: Approx. 8.73 acres

Community Plan Area: Brandon

Overlay: None

Development Services Department

Existing Approvals:

PD 02-0139; MM: 03-0251; 04-0277; 08-0789; PRS: 06-2175; 07-0500; 05-0287 The PD permits a mixture of 379,000-square-feet of retail, including single-tenant large-scale retail or big box, office or research corporate park uses, and 90 hotel rooms. Pursuant to conditions of approval, non-residential square footage may be converted to additional hotel rooms at a ratio of 190-sq.-ft. (non-residential) equal to one hotel room. **Recent Amendments: PRS 16-0746** modified the PD by increasing the allowable maximum building height from 65 ft. to 75 ft. in Pod A and B; removing a maximum 5 story-structure limit; and modification of condition 1 to clarify that the project is not subject to LDC Section 6.01.01, 2-to-1 setback requirement for structures over 20-feet in height.

Proposed Modifications:

The applicant is seeking a major modification to the existing Planned Development (PD) 02-0139, as modified by PRS 16-0746. The applicant is requesting to allow a second development option on the remaining undeveloped lots (identified in the proposed Option 2, PD site plan as "POD E") totaling approximately 8.73 acres. The applicant proposes two development options.

- Option 1 is the current plan, which allows a blending of uses, including retail and/or office/research park uses, and hotel rooms.
- Option 2 is to create an 8.73-acre Pod "E" from the existing 26.96-acre Pod "C" to allow up to 305-unit Multi- Family and 15,000 sq. ft. of retail uses.

Proposed Pod "E" comprises six (6) parcels of approximately 8.73 acres and is identified by the Hillsborough County Property Appraiser with the following folio numbers: 72210.1316, 72210.1322, 72210.1308, 72210.1306, 72210.1304, 72210.1320.

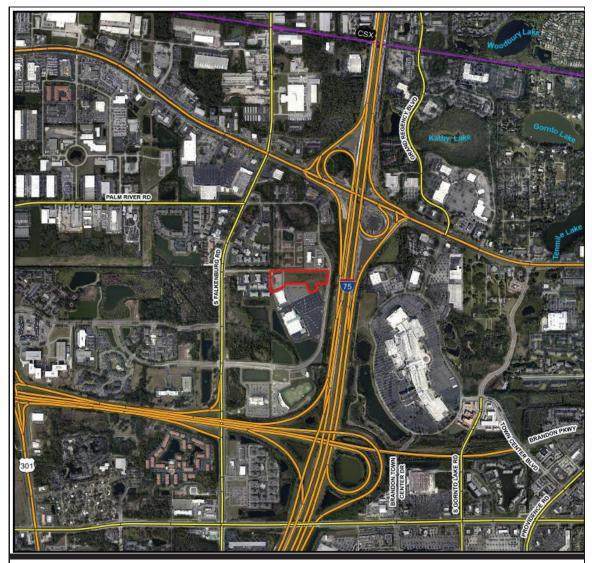
Additional Information: PD Variation(s): None Requested as part of this application Waiver(s) to the Land Development Code: There is an existing Waiver of additional setback of 2 feet for every foot over 20 feet in the conditions of approval for

Option 2.

Option 1, which the applicant requests to also be applied to

Pianning Commission	Development Services Recommendation:
U.Ongigiani	Approvable, subject to proposed conditions

2.0 LAND USE MAP SET AND SUMMARY DATA 2.1 Vicinity Map



Context of Surrounding Area:

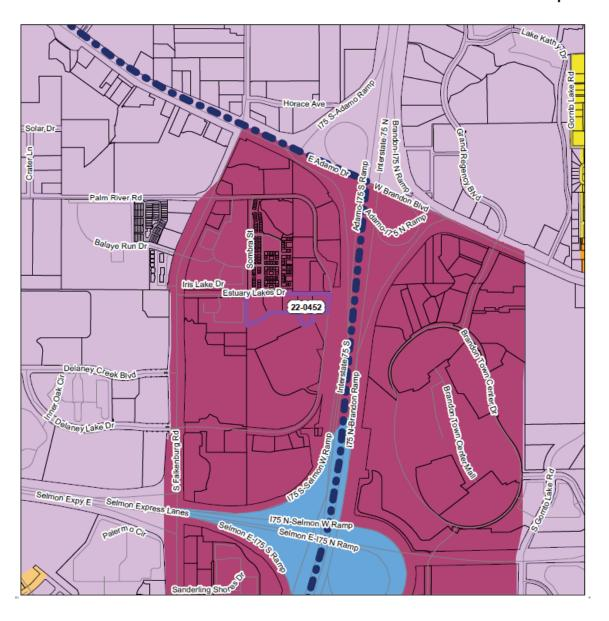
The subject property is located within approximately 8.73 acres within the 64.02-acre PD 02-0139/16-0746, on the south side of Estuary Lake Drive and west of Palm River Drive. The site is located within the Urban Service Area and located within the limits of the Brandon Community Planning Area. The I-75 and East Adamo interchange is approximately 4,500 feet away. Headed south approximately 4,200 ft. is the Leroy Selmon Expressway interchange.

- To the west is property located within PD 14-0157 and developed with a multi-family residential complex.
- To the north / northeast is Pod A and Pod B developed with office / retail, including a Carvana car dealership

and Home 2 Suites Hilton, and located with PD 02-0139.

- To the northwest is an apartment complex.
- South is Pod "D" also located within the subject PD, and developed with retail, and big box type development including a Bass Pro Shop, a Tracker Marine Boating Center and Dave & Buster's.

2.0 LAND USE MAP SET AND SUMMARY DATA 2.2 Future Land Use Map



Subject Site Future Land Use Category:	Regional Mixed Use-35
Maximum Density/F.A.R.:	35 dwelling units per acre / 2.0 FAR
Typical Uses:	Residential, regional scale retail commercial, office and business park uses, research corporate park uses, light industrial, multi-purpose and clustered residential and / or mixed-use projects.

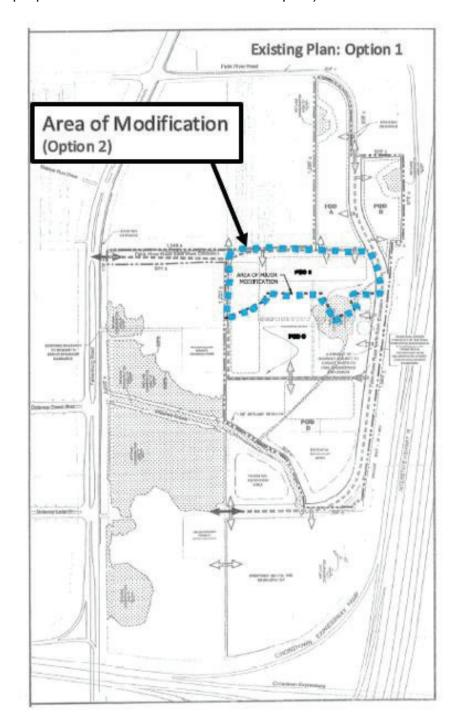
2.0 LAND USE MAP SET AND SUMMARY DATA 2.3 Immediate Area Map



Adjacent	Zonings and	Uses		
Location:		Maximum Density/F.A.R. Permitted by Zoning District:	Allowable Use:	Existing Use:
North	PD 02- 0139/16- 0746	0.5 FAR	Retail, office, corporate, hotel.	Retail, office, corporate, hotel.
South	PD 02- 0139/16- 0746	0.5 FAR	Retail, office, corporate, hotel.	Retail, office.
East	Palm River Road & I-75 Right-of-way	NA	Palmer River Rd. and Interstate 75 right-of-way	Palmer River Rd. and Interstate 75 right-of-way
West	PD 14-0157	35 du/acre	MF residential	MF apartment/condo complex

2.0 LAND USE MAP SET AND SUMMARY DATA

2.3 Existing Site Plan / Option 1 (partial provided below for size and orientation purposes. See Section 8.0 for full site plan)



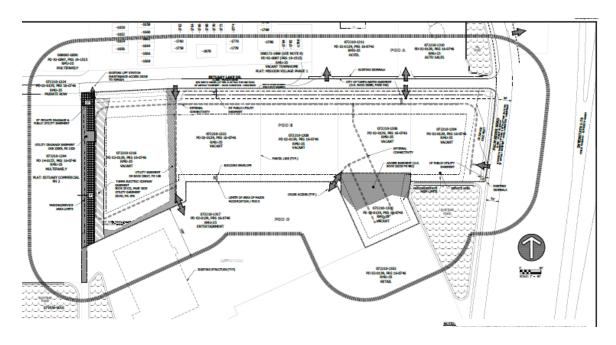
2.0 LAND USE MAP SET AND SUMMARY DATA

2.3 Proposed Site Plan OPTION 2 (partial provided below for size and orientation purposes. See Section 8.0 for full site plan)

The majority of the original PD (PD 02-0139/PRS 16-0746) has been developed, with the exception of the subject properties. The proposed modifications include the following:

- Option 1 is the existing development option, which allows a blending of uses, including retail and/or office/research park uses, and hotel rooms.
- Option 2 is proposed to allow a second development option of 305-unit Multi-Family and 15,000 sq. ft. of retail uses on the remaining undeveloped lots (identified in the proposed PD site plan as "POD E") totaling approximately 8.73 acres.

The site is located at the southwest corner of Palm River Rd. and Estuary Lakes Dr. intersection. The overall 64.02-acre PD 02-0139/16-0746 is entitled to develop a maximum of 379,000-sq.-ft. of retail, corporate/research park and hotels. Per the applicant's calculations, 192,803 sq. ft. of retail uses and 125 hotel rooms have been constructed.



Minimum Building Setbacks: Front: 20 ft.

Side: 10 ft. Rear: 20 ft.

3.0 TRANSPORTATION SUMMARY (FULL TRANSPORTATION REPORT IN SECTION 9 OF STAFF REPORT) Adjoining Roadways (check if applicable) Road Select Future Classification **Current Conditions** Name **Improvements** ☐ Corridor Preservation Plan 4 Lanes Estuary ⊠Substandard Road Private Lakes Rd. Improvements □Sufficient ROW Width Substandard Road Improvements □ Other ☐ Corridor Preservation Plan ☐ Site Access Palm River Improvements 4 Lanes Rd. County Local -☐ Substandard Road □Substandard Road Urban Improvements □ Other ⊠Sufficient ROW Width **Project Trip Generation** ⊠Not applicable for this request Average Annual Daily P.M. Peak Hour A.M. Peak Hour Trips Trips Trips 213 272 3,795 Existing 2,215 153 120 Proposed Difference -1,580 -153 (+/-) -93

^{*}Trips reported are based on net new external trips unless otherwise noted.

Connectivity and Cross Access ⊠Not applicable for this request				
Project Boundary	Primary Access	Additional Connectivity/Access	Cross Access	Finding
North	Х	None	None	Meets LDC
South		Vehicular & Pedestrian	Vehicular & Pedestrian	Meets LDC
East	X	None	None	Meets LDC
West		None	None	Meets LDC
Notes:			l	

4.0 Additional Site Information & Agency Comments Summary

Transportation
☐ Design Exception/Adm. Variance Requested ☒ Off-Site Improvements Provided
Objections
□ Yes □N/A ⊠ No
Conditions Requested
⊠ Yes □ No
Additional Information/Comments
See Staff Report

4.0 ADDITIONAL SITE INFORMATION & AGENCY COMMENTS SUMMARY				
INFORMATION/REVIEWING AGENCY				
Environmental:	Comments Received	Objections	Conditions Requested	Additional Information/Comments
Environmental Protection Commission	⊠ Yes □ No	□ Yes ⊠No	□ Yes ⊠No	
Natural Resources	□ Yes	□ Yes ⊠No	□ Yes	
Conservation & Environ. Lands Mgmt.	□ Yes ⊠No	□ Yes ⊠No	□ Yes ⊠No	
Check if Applicable: ☐ Wetlands/Other Surface W ☐ Use of Environmentally Se		Credit		
□ Wellhead Protection Area □ Surface Water Resource P □ Potable Water Wellfield Pro □ Significant Wildlife Habitat □ Coastal High Hazard Area □ Urban/Suburban/Rural Sce	Protection Area	ea a	Blvd.) □ Otl	ner

Public Facilities:	Comments Received		Conditions Requested	
Transportation ☑ Design Exc./Adm. Variance Requested □ Offsite Improvements Provided	⊠ Yes □ No	□ Yes ⊠No	⊠ Yes □ No	See Transportation "Agency Review Comment Sheet".
Service Area/ Water & Wastewater □Urban ☑ City of Tampa □Rural □ City of Temple Terrace	⊠ Yes □ No	□ Yes ⊠No	□ Yes ⊠No	
Hillsborough County School Board Adequate ⊠ K-5 ⊠6-8 ⊠9-12 □N/A Inadequate □ K-5 □6- 8 □9-12 □N/A	⊠ Yes □No	□ Yes ⊠No	□ Yes ⊠No	See School Board "Adequate Facilities Analysis: Rezoning" review sheet.

Impact/Mobility Fees:

Option 1: Retail Center (Per 1,000 s.f.)

Mobility: \$12,206 Fire: \$313

General Office (Per 1,000 s.f.)

Mobility: \$7,502 Fire: \$158

Option 2:

Retail (48,508 s.f.) (Per 1,000 s.f.)

Mobility: \$12,206 * 48.508 = \$592,088.65 Mobility: \$5,995 * 305 = \$1,828,475

Fire: \$313 * 48.508 = \$15,183 Parks: \$1,555 * 305 = \$474,275

(Fee estimate based on 1,200 s.f., MF Units 1-2 story) (Per Unit)

School: \$3,891 * 305 = \$1,186,755 Fire: \$249 * 305 = \$75,945					
Total MF estimate: \$3,565,450					
3 .	Urban Mobility, Central Parks/Fire - Option 1: 92,508 s.f. retail/office (not broken out); Option 2: 48,508 s.f. retail and 305 MF units				
Comprehensive Plan:	Comments Received	Findings	Conditions Requested	Additional Information/Comments	
Planning Commission ☐ Meets Locational Criteria ☒N/A ☐ Locational Criteria Waiver Requested ☐ Minimum Density Met ☐ N/A	⊠ Yes □ No	□ Inconsistent ⊠ Consistent		See Hillsborough County City-County Planning Commission review report for in-depth comments.	

□Density Bonus Requested □Consistent □Inconsistent

5.0 IMPLEMENTATION RECOMMENDATIONS

5.1 Compatibility

The subject property is located on approximately 8.73 acres on the south side of U.S. Estuary Lakes Drive, between Palm River Drive and S. Falkenburg Road. The PD permits a mixture of retail, office, corporate, and hotel rooms. The subject area of this request is located within a newly proposed Pod "E" created from the existing Parcel "C", comprising six (6) parcels, of approximately 8.73 acres and is identified by the Hillsborough County Property Appraiser with the following folio numbers: 72210.1316, 72210.1322, 72210.1308, 72210.1306, 72210.1304, 72210.1320.

The applicant is requesting a Major Modification to previously approved PD 02-0139/PRS 16-0746 allow a second development Option 2, which the applicant proposes a development of up to 305 multifamily units and 15,000 square feet of retail uses. The lots which are subject to this application are the only remaining undeveloped lots within the PD.

EXISTING OPTION 1

The existing (Option 1) allows the following:

1. Retail and/or office/research park, and hotel rooms:

The permitted non-residential square footage is allowed to be converted to additional hotel rooms at a ratio of 190 square feet to one hotel room.

PROPOSED OPTION 2

The applicant is proposing to modify the existing PD zoning to accommodate future development. The modifications include the following in Option 2 (Pod E):

- 1. Up to 305 Multi-family units
- 2. Up to 15,000 sq. ft. of retail uses

The immediate area surrounding the subject property is predominantly located within the overall 64.02-acre PD 02- 0139/16-0746. In the general vicinity, the entire site is surrounded by other properties within the subject PD zoning to the northeast and south. West is a multi-family development and east is Palm River Road and Interstate 75 right-of-way. The property is located within the Tampa Service Area and located within the limits of the Brandon Community Planning Area.

The property lies within the City of Tampa Wastewater Service Area and the applicant should contact the provider to determine the availability of wastewater service. EPC has determined that there are no wetlands present on the subject property.

The application does not request any variations to Land Development Code Parts 6.06.00 (Landscaping/Buffering). The site will comply with and conform to all other applicable policies and regulations, including but not limited to, the Hillsborough County Land Development Code. The site is not subject to the 2 to 1 additional setback requirement in Section 6.01.01 of the Land Development Code pursuant to the approved conditions of approval.

There is an existing Waiver of additional setback of 2 feet for every foot over 20 feet in the conditions of approval for Option 1, which the applicant requests to also be applied to the conditions for approval for Option 2. Staff finds the request supportable.

The proposed modifications to the PD are consistent with the subject property's underlying Future Land Use designation and are compatible with the surrounding development pattern. The site is within the limits of the Brandon Community Plan, specifically within the Urban Center district, which envisions this area as being developed with the most intense land uses and intended for regional shopping areas. The requested major modification supports the vision of the

Brandon Community Plan. Overall, the proposed rezoning would allow for development that is consistent with the Goals, Objectives and Policies of the Future Land Use Element of the Unincorporated Hillsborough County Comprehensive Plan.

The proposed project with the proposed development standards, existing scale and restrictions is found to be compatible with nearby development patterns. Based upon the above, staff finds the request **approvable**.

Zoning conditions were presented to the Zoning Hearing Master at the hearing and are hereby incorporated into the Zoning Hearing Master's recommendation.

SUMMARY OF HEARING

THIS CAUSE came on for hearing before the Hillsborough County Land Use Hearing Officer on May 16, 2022. Mr. Brian Grady of the Hillsborough County Development Services Department introduced the petition.

Ms. Kami Corbett 101 East Kennedy Blvd Suite 2700 testified on behalf of the applicant. Ms. Corbett showed a PowerPoint presentation and described the surrounding area. She stated that the subject property is one of the last remaining developable parcels in the Estuary PD. The Major Modification proposes two development options. Option one is to retain the existing entitlements. Option two is to add 305 multi-family units and 15,000 square feet of retail. The staff found the request compatible and consistent with the RMU-35 land use category. The request is well below the maximums that could be considered for multi-family. Ms. Corbett concluded her presentation by stating that the reason for the request is driven by the change in access standards recently adopted by the County.

Hearing Master Finch asked Ms. Corbett to confirm that the requested waiver is to the required two to one setback and that it was previously approved for the existing Planned Development. Ms. Corbett replied that was correct and staff has recommended approval.

Mr. Tim Lampkin of the Development Services Department, testified regarding the County staff report. Mr. Lampkin testified that the property is located in the Brandon community. He described the surrounding zoning districts and stated that the applicant is requesting to permit two development options. Option 1 recognizes the existing approval. Option 2 proposes 305 multi-family dwelling units and 15,000 square feet of retail land uses. Mr. Lampkin concluded his presentation by stating that staff recommends approval.

Ms. Karla Llanos of the Planning Commission testified regarding the Planning Commission staff report. Ms. Llanos stated that the property is vacant and designated Regional Mixed-Use-35 by the Future Land Use Map and is located within the Urban Service Area and the Brandon Community Plan. She described

the existing entitlements and stated that the request is for two development options. The proposed square footage in Option 2 is well below the maximum that could be considered for the site under the RMU-35 land use category. She concluded her presentation by stating that the modification is consistent with the Brandon Community Plan and the Comprehensive Plan.

Hearing Master Finch asked audience members if there were any proponents of the application. No one replied.

Hearing Master Finch asked audience members if there were any opponents of the application. None replied.

Hearing Master Finch asked the Development Services Department staff about the proposed draft conditions for Option 2 that reference a conversion for hotel rooms as approved in the existing zoning conditions. Mr. Lampkin replied that he believed that the applicant wanted to have a hotel as an option.

Hearing Master Finch asked Ms. Corbett about the Option 2 zoning conditions. Ms. Corbett referred the question to Mr. Dallas Evans who is the project civil engineer and asked Mr. Evans if he was aware that her client was trying to retain a hotel conversion.

Mr. Dallas Evans 3810 Northdale Blvd. testified that there was not an attempt keep the hotel option as it was anticipated to have been built already.

Hearing Master Finch asked Ms. Corbett if it was acceptable to strike the portion of the condition that refers to the hotel under Option 2. Ms. Corbett replied yes and added that the intent was to add multi-family.

Hearing Master Finch then concluded the hearing.

EVIDENCE SUBMITTED

Mr. Grady submitted a revised Planning Commission staff report into the record. Ms. Corbett submitted her PowerPoint presentation into the record.

PREFACE

All matters that precede the Summary of Hearing section of this Decision are hereby incorporated into and shall constitute a part of the ensuing Findings of Fact and Conclusions of Law.

FINDINGS OF FACT

1. The subject site is 8.73 acres in size and is zoned Planned Development (02-0139). The property is designated RMU-35 by the Comprehensive

Plan and located in the Urban Service Area and the Brandon Community Planning Area.

- 2. The Planned Development (PD) is approved for 379,000 square feet of retail uses including single-tenant large scale retail or big box retail, office or research corporate park uses and 90 hotel rooms.
- 3. The Major Modification request proposes to add a second development option (Option 2) which would permit 305 multi-family dwelling units and 15,000 square feet of retail.
- 4. No Planned Development variations are requested.
- 5. A waiver of the required 2-to-1 setback for structures over 20 feet in height is requested to apply to the proposed Option 2. The 2-to-1 waiver was previously approved for the existing Planned Development entitlements and is appropriate for the proposed Option 2 as the subject property is one of the last parcels to be developed within the Planned Development.
- 6. The Planning Commission stated that the request for multi-family and retail development is well under what could be considered under the existing RMU-35 land use category. The Planning Commission found the Major Modification consistent with the Brandon Community Plan and the Comprehensive Plan.
- 7. No testimony in opposition was received at the Zoning Hearing Master hearing.
- 8. The proposed modification for a second development option to permit 305 multi-family dwelling units and up to 15,000 square feet of retail uses is consistent with the Comprehensive Plan and Land Development Code and compatible with the existing development pattern in the area.

FINDINGS OF COMPLIANCE/NON-COMPLIANCE WITH THE HILLSBOROUGH COUNTY COMPREHENSIVE PLAN

The Major Modification request is in compliance with and does further the intent of the Goals, Objectives and the Policies of the Future of Hillsborough Comprehensive Plan.

CONCLUSIONS OF LAW

Based on the Findings of Fact cited above, there is substantial competent evidence to demonstrate that the requested Major Modification to the Planned Development zoning is in conformance with the applicable requirements of the

Land Development Code and with applicable zoning and established principles of zoning law.

SUMMARY

Planned Development 02-0139 is approved for 379,000 square feet of retail uses including single-tenant large scale retail or big box retail, office or research corporate park uses and 90 hotel rooms.

The Major Modification request proposes to add a second development option (Option 2) which would permit 305 multi-family dwelling units and 15,000 square feet of retail.

No Planned Development variations are requested.

A waiver is requested to the required 2-to-1 setback for structures over 20 feet in height is requested to apply to the proposed Option 2. The 2-to-1 waiver was previously approved for the existing Planned Development entitlements and is appropriate for the proposed Option 2 as the subject property is one of the last parcels to be developed within the Planned Development.

The Planning Commission stated that the request for multi-family and retail development is well under what could be considered under the existing RMU-35 land use category. The Planning Commission found the Major Modification consistent with the Brandon Community Plan and the Comprehensive Plan.

The proposed modification for a second development option to permit 305 multifamily dwelling units and up to 15,000 square feet of retail uses is consistent with the Comprehensive Plan and Land Development Code and compatible with the existing development pattern in the area.

RECOMMENDATION

Based on the foregoing, this recommendation is for **APPROVAL** of the Major Modification to Planned Development 02-0139 as indicated by the Findings of Fact and Conclusions of Law stated above subject to the zoning conditions prepared by the Development Services Department.

June 7, 2022

Susan M. Finch, AICP Land Use Hearing Officer

Sum M. Fine

Date



Unincorporated Hillsborough County Rezoning				
Hearing Date: May 16, 2022 Report Prepared: May 13, 2022	Petition: MM 22-0452 West side of Palm River Road, south of Estuary Lakes Drive			
Summary Data:				
Comprehensive Plan Finding:	CONSISTENT			
Adopted Future Land Use:	Regional Mixed Use-35 (35 du/ga; 2.00 FAR)			
Service Area:	Urban			
Community Plan:	Brandon			
Requested Modification:	Modification to PD 02-0139 to develop (Option1) 379,000 sq ft of retail and/or Research corporate Park and hotel uses (Option 2) to develop 305 multi-family residential units and 15,000 sq ft of CN uses			
Parcel Size (Approx.):	8.7 ± acres (378,972 square feet)			
Street Functional Classification:	Estuary Lakes Drive – Local Palm River Road – Local			
Locational Criteria:	Not Applicable			
Evacuation Zone:	The subject property is located within Evacuation Zone D			



Plan Hillsborough planhillsborough.org planner@plancom.org 813 – 272 – 5940 601 E Kennedy Blvd 18th floor Tampa, FL, 33602

Context

- The site is currently vacant and consists of a total of 8.7 ± acres and is part of a larger approved Planned Development (PD 02-0139) and is located on the west side of Palm River Road on the southside of Estuary Lakes Drive. The subject property is located within the Urban Service Area (USA). It falls within the limits of the Brandon Community Plan.
- The property's Future Land Use designation is Regional Mixed Use-35 (RMU-35). Typical
 uses in the RMU-35 Future Land Use category include residential, regional scale retail
 commercial, office and business park uses, research corporate park uses, light industrial,
 multi-purpose and clustered residential and/or mixed-use projects.
- The RMU-35 Future Land Use category is the predominate category of the overall area.
 Other Future Land Use categories in the immediate area are Urban Mixed Use-20 (UMU-20 located west of Falkenburg Road, north of State Road 60, and south of Causeway Boulevard.
- The overall area contains a mix of uses. Surrounding zoning districts include various Planned Developments (PDs) approved for both residential and commercial development to the north, east and south. To the west is Brandon Town Center Mall.
- The applicant is requesting a Major Modification with two options. (Option1): 379,000 sq ft of retail and/or Research Corporate Park and hotel uses (Option 2) to develop 305 multifamily residential units and 15,000 sq ft of CN uses.

Compliance with Comprehensive Plan:

The following Goals, Objectives and Policies apply to this modification request and are used as a basis for a consistency finding.

Future Land Use Element

Urban Service Area

Objective 1: Hillsborough County shall pro-actively direct new growth into the urban service area with the goal that at least 80% of all population growth will occur within the USA during the planning horizon of this Plan. Within the Urban Service Area, Hillsborough County will not impede agriculture. Building permit activity and other similar measures will be used to evaluate this objective.

Policy 1.4: Compatibility is defined as the characteristics of different uses or activities or design which allow them to be located near or adjacent to each other in harmony. Some elements affecting compatibility include the following: height, scale, mass and bulk of structures, pedestrian or vehicular traffic, circulation, access and parking impacts, landscaping, lighting, noise, odor and architecture. Compatibility does not mean "the same as." Rather, it refers to the sensitivity of development proposals in maintaining the character of existing development.

Neighborhood/Community Development

Objective 16: Neighborhood Protection The neighborhood is a functional unit of community development. There is a need to protect existing neighborhoods and communities and those that

MM 22-0452 2

will emerge in the future. To preserve, protect and enhance neighborhoods and communities, all new development must conform to the following policies.

Policy 16.1: Established and planned neighborhoods and communities shall be protected by restricting incompatible land uses through mechanisms such as:

- a) locational criteria for the placement of non-residential uses as identified in this Plan.
- b) limiting commercial development in residential land use categories to neighborhood scale;
- c) requiring buffer areas and screening devices between unlike land uses;

Policy 16.2: Gradual transitions of intensities between different land uses shall be provided for as new development is proposed and approved, through the use of professional site planning, buffering and screening techniques and control of specific land uses.

Policy 16.3: Development and redevelopment shall be integrated with the adjacent land uses through:

- a) the creation of like uses; or
- b) creation of complementary uses; or
- c) mitigation of adverse impacts; and
- d) transportation/pedestrian connections

Policy 16.5: Development of higher intensity non-residential land uses that are adjacent to established neighborhoods shall be restricted to collectors and arterials and to locations external to established and developing neighborhoods.

INTERSTATE 74 CORRIDOR DEVELOPMENT

Objective 34: Plan categories for the Interstate 75 corridor shall permit urban level intensities that will encourage mixed use patterns of development.

Policy 34.1: Allow for developments at urban level intensities commensurate with the designated land use categories, but which do not endanger the viability and/or aesthetic characteristics of conservation and preservation areas, as defined.

Livable Communities Element: Brandon Community Plan

- 5. General design characteristics for each Brandon Character District are described below. The design characteristics are descriptive as to the general nature of the vicinity and its surroundings and do not affect the Future Land Use or zoning of properties in effect at the time of adoption of the Brandon Community Plan. Any proposed changes to the zoning of property may proceed in accordance with the Land Development Code.
 - a. Urban Center -- This area contains the most intense land uses and includes regional shopping areas and the State Road 60 Overlay District. Commercial and mixed-use developments will be encouraged with varying building heights between 3-10 stories.

MM 22-0452

Staff Analysis of Goals, Objectives, and Policies:

The applicant is proposing a modification to PD 02-0139 to develop the remaining 8.7 acres of vacant land. The applicant is choosing to retain the current existing entitlements as Option 1, which currently allows for 389,000 sq ft of retail and/or Research Corporate Park uses and 90 hotel rooms. As per the current conditions, the non-residential square footage is allowed to be converted to additional hotel rooms and vice versa, at a conversion rate of 190 square feet to one hotel room. Option 2: is to develop 305 multi-family residential units and 15, 000 sq ft of Commercial Neighborhood uses. On the 8.7-acre site the maximum intensity that can be considered is 757,944 square feet (8.7 X 43,560 X 2.0FAR). The proposed square footage is well below the maximum that can be considered for the site and is therefore consistent with the intensity expected in the RMU-35 Future Land Use category.

The overall area contains a mix of uses. There are mainly commercial uses along Interstate-75 and multi-family residential and commercial along Estuary Lake Drive. The proposed modification would complement the surrounding land uses and is therefore consistent with Objective 16, Policy 16.1, Policy 16.2 and 16.3 of the Future Land Use Element (FLUE) of the Future of Hillsborough Comprehensive Plan for Unincorporated Hillsborough County. The proposed modification is also consistent with Objective 34 of the FLUE, which calls for urban level intensity and mixed-use developments along the Interstate-75 Corridor.

The intent of the Regional Mixed Use-35 Future Land Use category is to form a regional activity center which incorporates internal road systems, building clustering and mixing of uses, as well as be surrounded by other urban level plan categories and be located at high level transit lines. The modification request is consistent with the RMU-35 future land use category.

The site is within the limits of the Brandon Community Plan, specifically within the Urban Center district, which envisions this area as being developed with the most intense land uses and intended for regional shopping areas. The requested major modification supports the vision of the Brandon Community Plan.

Overall, the proposed rezoning would allow for a development that is consistent with the Goals, Objectives, and Policies of the *Future of Hillsborough Comprehensive Plan for Unincorporated Hillsborough County*, and that is compatible with the existing and planned development pattern found within the surrounding area.

Recommendation

Based upon the above considerations, Planning Commission staff finds the proposed modification **CONSISTENT** with the *Future of Hillsborough Comprehensive Plan for Unincorporated Hillsborough County*, subject to the conditions proposed by the Development Services Department.

MM 22-0452 4

Solar_Dr_

Crater Ln

HILLSBOROUGH COUNTY **FUTURE LAND USE**

RZ MM 22-0452

PEC PLANNED ENVIRONMENTAL COMMUNITY-1/2 (.25 FAR) AGRICULTURAL/MINING-1/20 (.25 FAR)

AGRICULTURAL ESTATE-1/2.5 (.25 FAR)

RESIDENTIAL PLANNED-2 (.35 FAR) RESIDENTIAL-2 (.25 FAR)

RESIDENTIAL-4 (.25 FAR) RESIDENTIAL-6 (.25 FAR)

RESIDENTIAL-9 (.35 FAR)

RESIDENTIAL-35 (1.0 FAR)

NEIGHBORHOOD MIXED USE-4 (3) (.35 FAR) SUBURBAN MIXED USE-6 (.35 FAR)

COMMUNITY MIXED USE-12 (.50 FAR)

REGIONAL MIXED USE-35 (2.0 FAR) URBAN MIXED USE-20 (1.0 FAR)

RESEARCH CORPORATE PARK (1.0 FAR)

ENERGY INDUSTRIAL PARK (50 FAR USES OTHER THAN RETAIL, 25 FAR RETAIL/COMMERCE) LIGHT INDUSTRIAL PLANNED (.50 FAR)

INDEL OBK CIT

HEAVY INDUSTRIAL (.50 FAR) LIGHT INDUSTRIAL (:50 FAR) PUBLIC/QUASI-PUBLIC WIMAUMA VILLAGE RESIDENTIAL-2 (.25 FAR) CITRUS PARK VILLAGE



570

Selmon E-175 N Ramp

palermo Cir

Sanderling Shor

I75IN-SelmonWRamp

Map Printed from Rezoning System: 2/9/2022 Author: Beverly F. Daniels Fle: G:/RezoningSystem/Mag



GENERAL SITE PLAN FOR CERTIFICATION



DEVELOPMENT SERVICES

PO Box 1110, Tampa, FL 33601-1110 (813) 272-5600

HILLSBOROUGH COUNTY **DEVELOPMENT SERVICES DEPARTMENT**

GENERAL SITE PLAN REVIEW/CERTIFICATION

BOARD OF COUNTY COMMISSIONERS

Harry Cohen Ken Hagan Pat Kemp Gwendolyn "Gwen" Myers Kimberly Overman Mariella Smith Stacy R. White


COUNTY ADMINISTRATOR


Bonnie M. Wise **COUNTY ATTORNEY** Christine M. Beck **INTERNAL AUDITOR Peggy Caskey**

DEPUTY COUNTY ADMINISTRATOR

Gregory S. Horwedel

Project Name: The Estuary	
zoning File: None	Modification: MM (22-0452)
Atlas Page: None	Submitted: 06/22/22
To Planner for Review: 06/22/22	
Dallas Evans, P.E., AICP	Phone: 813-394-0599/ devans@landisevans.com
Right-Of-Way or Land Required for I	Dedication: Yes ✓ No 🗌
✓ The Development Services Departm	ent HAS NO OBJECTION to this General Site Plan.
The Development Services Departm Site Plan for the following reasons:	ent RECOMMENDS DISAPPROVAL of this General
Reviewed by: Timothy Lampk	in _{Date:} 6/23/2022
Date Agent/Owner notified of Disapp	roval:





AGENCY COMMENTS

AGENCY REVIEW COMMENT SHEET

REVIEW	ng Technician, Development Services Department ER: Richard Perez, AICP NG AREA: BR/Central	DATE: 5/4/2022 AGENCY/DEPT: Transportation PETITION NO: MM 22-0452
	This agency has no comments.	
	This agency has no objection.	
X	This agency has no objection, subject to the listed or attach	ned conditions.
	This agency objects for the reasons set forth below.	

CONDITIONS OF ZONING APPROVAL

- If the MM 22-0452 is approved, the County Engineer will approve the Design Exception (dated May 3, 2022 and found approvable on May 3, 2022), for Estuary Lakes Dr. substandard road improvements. As Estuary Lakes Dr. is a substandard urban collector roadway, the developer will be required to make certain improvements to Estuary Lakes Dr. between S. Falkenburg Rd. and Palm River Rd. consistent with the Design Exception including:
 - a. No bikelanes; and,
 - b. Provide a new 5-foot sidewalk along the project frontage.
- The developer shall construct an eastbound right turn lane at the westernmost project full access connection on Estuary Lakes Dr. with the initial increment of development.
- Cross access between the subject site (POD E) and foilo#72210.1317 (POD C) shall be provided as shown on the PD site plan.
- Notwithstanding anything herein or shown on the PD site plan to the contrary, bicycle and pedestrian access may be permitted anywhere along PD boundaries.

PROJECT SUMMARY AND ANALYSIS

The applicant is requesting to modify PD 02-0139, as amended most recently by PD 16-0746, to allow a second development option of 305-unit Multi-Family and 15,000 sf Retail uses on the remaining undeveloped lots (identified in the proposed PD site plan as "POD E") totaling +/- 8.73 acres designated as Regional Mixed Use 35 (RMU-35) future land use category. The site is located at the southwest corner of Palm River Rd. and Estuary Lakes Dr. intersection.

The larger PD is entitled to develop a maximum of 379,000 sf of retail, corporate/research park and hotels. Per the applicant's calculations, 192,803 sf of retail uses and 125 hotel rooms have been constructed. The specific undeveloped subject site is currently designated for hotel uses (described in the existing PD as POD "C".

Trip Generation Analysis

The applicant submitted a trip generation and site access analysis as required by the Development Review Procedures Manual (DRPM). Staff has prepared a comparison of the trips potentially generated under the existing and proposed zoning designations, utilizing a generalized worst-case scenario. Data presented below is based on the Institute of Transportation Engineer's Trip Generation Manual, 10th Edition.

Approved PD Entitlements (Existing Development Option):

Zoning, Lane Use/Size	24 Hour	Total Peak Hour Trips	
<u> </u>	Two-Way Volume	AM	PM
PD: 454 Hotel Rooms (ITE LUC 310)	3,795	213	272

Proposed PD Modification (Second Development Option):

Zoning, Lane Use/Size	24 Hour	Total Peak Hour Trips	
67	Two-Way Volume	AM	PM
PD: 305 Multi-Family Units (ITE LUC 221)	1659	110	134
PD: 15,000 sf, Shopping Center (ITE LUC 822)	556	14	57
Internal Capture	N/A	4	22
Passerby Trips	N/A	0	16
Net Trips	2,215	120	153

Trip Generation Difference:

Zoning, Lane Use/Size	24 Hour	Total Peak Hour Trips	
	Two-Way Volume	AM	PM
Difference (+/-)	-1,580	-93	-119

The proposed rezoning would allow a second development option that, if constructed, would generally result in less potentially generated trips than the existing entitlements by -1,580 average daily trips and -93 trips in the a.m. peak hour, and -119 trips in the p.m. peak hour.

TRANSPORTATION INFRASTRUCTURE SERVING THE SITE

The site has frontage on Estuary Lakes Dr. and Palm River Rd.

Estuary Lakes Dr. is a private, substandard 2-lane, undivided collector roadway characterized by \pm 1-foot lanes, curb and gutter within right of way that varies between \pm 27 and 63 feet along the project frontage. There is a \pm 5-foot sidewalks along approximately 530ft of the north side of the road and no bike lanes within the vicinity of the project frontage.

An urban collector roadway (TS-4) typical section requires 11ft travel lanes, 7ft buffered bikelanes and 5ft sidewalks on both sides. The applicant is requesting a design exception to determine appropriate improvements to address the roadway's substandard condition. It should be noted that the County is in the process of acquiring Estuary Lakes Dr. from the developer. Per the proposed terms of agreement, the

owner/developer will be required to make certain improvements along the entirety of the roadway, from Falkenburg Rd. to Palm River Rd., separate from this applicant's design exception to improve the roadway to the TS-4 typical section. The requested design exception is discussed further herein below.

Palm River Rd. is a 2-lane, urban local roadway owned by the County. The roadway is characterized by +/- 12-foot lanes and curb and gutter within right of way that varies from +/- 57 to 69 feet. There is a +/- 5-foot sidewalk on the west side, +/- 6-foot sidewalk on the east side, and 4-foot bike lanes on both sides within the vicinity of the project frontage.

SITE ACCESS

The subject site has one existing full access connection on Estuary Lakes Dr. that is shared with the commercial/retail (Dave and Buster's) site to the south. Additionally, there is an existing utility driveway on Estuary Lakes Drive that is utilized solely for maintenance of an existing lift station. This request proposes to construct an additional full access connection on Estuary Lakes Dr. and another full access connection on Palm River Rd.

The site access study provided by the applicant indicates that a 195-foot eastbound right turn lane will be required at the western project driveway on Estuary Lakes Dr.; however, a westbound left turn lane is not warranted. Turn lanes are not warranted at the other project access connections.

The PD site plan provides vehicular and pedestrian cross access to the development parcel within the PD (to the south) to be constructed at the time of site construction consistent with LDC, Section 6.04.03. Q. and the Transportation Technical Manual.

Consistent with LDC, Sec. 6.03.02 sidewalks are required along the project's roadway frontages and internal to site. Notwithstanding anything herein or shown on the PD site plan to the contrary, bicycle and pedestrian access may be permitted anywhere along PD boundaries.

REQUESTED DESIGN EXCEPTION - ESTUARY LAKES DRIVE

As Estuary Lakes Dr. is a substandard collector roadway, the applicant's Engineer of Record (EOR) submitted a Design Exception request for Estuary Lakes Dr. (on May 3, 2022) to determine the specific improvements that would be required by the County Engineer. Based on factors presented in the Design Exception request, the County Engineer found the Design Exception request approvable (on May 3, 2022). The developer will be required to make certain improvements to Estuary Lakes Dr. between S. Falkenburg Rd. and Palm River Rd. consistent with the Design Exception including:

- a. No bikelanes; and,
- b. Provide a new 5-foot sidewalk along the project frontage.

If this zoning is approved, the County Engineer will approve the Design Exception request.

LEVEL OF SERVICE (LOS)

Estuary Lakes Dr. and the segment of Palm River Rd, in the vicinity of the subject property are not regulated roadways.

Transportation Comment Sheet

3.0 TRANSPORTATION SUMMARY (FULL TRANSPORTATION REPORT IN SECTION 9 OF STAFF REPORT)

Adjoining Roadways (check if applicable)					
Road Name	Classification	Current Conditions	Select Future Improvements		
Estuary Lakes Rd.	Private	2 Lanes ⊠ Substandard Road □Sufficient ROW Width	 □ Corridor Preservation Plan ☑ Site Access Improvements ☑ Substandard Road Improvements □ Other 		
Palm River Rd.	County Local - Urban	2 Lanes □ Substandard Road ⊠ Sufficient ROW Width	☐ Corridor Preservation Plan☐ Site Access Improvements☐ Substandard Road Improvements☐ Other		

Project Trip Generation □ Not applicable for this request						
	Average Annual Daily Trips A.M. Peak Hour Trips P.M. Peak Hour Trips					
Existing	3,795	213	272			
Proposed	2,215	120	153			
Difference (+/-)	-1,580	-93	-153			

^{*}Trips reported are a comparison of the difference between current development potential and the new proposed development option; and not net new external trips.

Connectivity and Cross Access Not applicable for this request						
Project Boundary	Primary Access	Additional Connectivity/Access	Cross Access	Finding		
North	Х	None	None	Meets LDC		
South		Vehi cular & Pedestrian	Vehicular & Pedestrian	Meets LDC		
East	Х	None	None	Meets LDC		
West		None	None	Meets LDC		
Notes:						

Design Exception/Administrative Variance □ Not applicable for this request				
Road Name/Nature of Request Type Finding				
Estuary Lakes Dr./Substandard Roadway Design Exception Requested Approvable				
Notes:				

4.0 Additional Site Information & Agency Comments Summary					
Transportation	Conditions Requested	Additional Information/Comments			
☑ Design Exception/Adm. Variance Requested☐ Off-Site Improvements Provided	☐ Yes ☐ N/A ☑ No	⊠ Yes □ No	See report.		

Perez, Richard

From: Williams, Michael

Sent: Tuesday, May 3, 2022 5:28 PM

To: Steven Henry

Cc: Dallas Evans; Tirado, Sheida; Perez, Richard; PW-CEIntake; Lampkin, Timothy

Subject: FW: MM 22-0452 Updated DE Review

Attachments: 22-0452 DEReg 05-03-22.pdf

Importance: High

Steve -

I have found the attached Section 6.04.02.B. Design Exception (DE) for PD 22-0452 APPROVABLE.

Please note that it is you (or your client's) responsibility to follow-up with my administrative assistant, Ingrid Padron (padroni@hillsboroughcounty.org or 813-307-1709) after the BOCC approves the PD zoning or PD zoning modification related to below request. This is to obtain a signed copy of the DE/AV.

If the BOCC denies the PD zoning or PD zoning modification request, staff will request that you withdraw the AV/DE. In such instance, notwithstanding the above finding of approvability, if you fail to withdraw the request, I will deny the AV/DE (since the finding was predicated on a specific development program and site configuration which was not approved).

Once I have signed the document, it is your responsibility to submit the signed AV/DE(s) together with your initial plat/site/construction plan submittal. If the project is already in preliminary review, then you must submit the signed document before the review will be allowed to progress. Staff will require resubmittal of all plat/site/construction plan submittals that do not include the appropriate signed AV/DE documentation.

Lastly, please note that it is critical to ensure you copy all related correspondence to <u>PW-CEIntake@hillsboroughcounty.org</u>

Mike

Michael J. Williams, P.E.

Director, Development Review County Engineer

Development Services Department

P: (813) 307-1851 M: (813) 614-2190

E: Williamsm@HillsboroughCounty.org

W: HCFLGov.net

Hillsborough County

601 E. Kennedy Blvd., Tampa, FL 33602

Facebook | Twitter | YouTube | LinkedIn | HCFL Stay Safe

From: Tirado, Sheida < Tirado S@hillsboroughcounty.org>

Sent: Tuesday, May 3, 2022 4:05 PM

To: Williams, Michael < Williams M@Hillsborough County. ORG>

Cc: Perez, Richard < PerezRL@hillsboroughcounty.org>

Subject: MM 22-0452 Updated DE Review

Importance: High

Hello Mike,

The attached De is approvable to me, please include the following people in your email response.

shenry@lincks.com
devans@landisevans.com
LampkinT@hillsboroughcounty.org
PerezRL@hillsboroughcounty.org

Best Regards,

Sheida L. Tirado, PE (she/her/hers)

Transportation Review ManagerDevelopment Services Department

P: (813) 276-8364

E: tirados@HCFLGov.net

W: HCFLGov.net

Hillsborough County

601 E. Kennedy Blvd., Tampa, FL 33602

Facebook | Twitter | YouTube | LinkedIn | HCFL Stay Safe

Please note: All correspondence to or from this office is subject to Florida's Public Records law.

From: Zoning Intake-DSD <ZoningIntake-DSD@hillsboroughcounty.org>

Sent: Tuesday, May 3, 2022 1:28 PM

To: Tirado, Sheida < <u>TiradoS@hillsboroughcounty.org</u>>; Timoteo, Rosalina < <u>TimoteoR@HillsboroughCounty.ORG</u>>; Perez, Richard < PerezRL@hillsboroughcounty.org>

Cc: Rome, Ashley <RomeA@hillsboroughcounty.org>; Padron, Ingrid <PadronI@hillsboroughcounty.org>; Lampkin,

Timothy <LampkinT@hillsboroughcounty.org>

Subject: RE: MM 22-0452 Updated Design Exception

Good Afternoon,

Intake does not upload revised or additional documents. We forward them to the hearing tech and Ashley. Once they are uploaded, they will let you know.

Respectfully,

Clare Odell

Planning & Zoning Technician

Development Services Department (DSD)

P: (813) 276-8680 | VoIP: 39680

M: (813) 272-5600

E: odellcl@hillsboroughcounty.org

W: HillsboroughCounty.Org

Hillsborough County

601 E. Kennedy Blvd., Tampa, FL 33602

Facebook | Twitter | YouTube | LinkedIn | HCFL Stay Safe

Please note: All correspondence to or from this office is subject to Florida's Public Records law.



LINCKS & ASSOCIATES, INC.

May 3, 2022

Mr. Michael Williams, PE County Engineer Development Review Director Hillsborough County 601 East Kennedy Blvd., 20th Floor Tampa, FL 33602

Re: Estuary

Folio Number - 72210.1316

MM 22-0452

Lincks Project No. 22025

The purpose of this letter is to request a Design Exception to the Hillsborough County Transportation Technical Manual per Section 1.7.2 to meet Land Development Code Section 6.04.03L for Estuary Lakes Drive from Falkenburg Road to Pam River Road. The developer proposes a Major Modification to the Estuary Planned Development (PD) for the parcel located south of Estuary Lakes Drive and west of Palm River Road within the PD. The parcel is proposed to be rezoned to allow following land uses:

- Multi-Family 305 Dwelling Units
- Retail 15,000 Square Feet

The access for the subject parcel is to be as follows:

- Existing retail access to Estuary Lakes Drive
- One (1) full access to Estuary Lakes Drive to align with the existing Carvana Access
- One (1) full access to Palm River Road

Estuary Lakes Drive is not shown in the Hillsborough County Functional Classification Map. However, it is our understanding the roadway is to be designated as a collector roadway. The subject site is within the Hillsborough County Urban Service Area.

Table 1 provides the trip generation for the proposed development.

The request is for a Design Exception to TS-4 of the Hillsborough County Transportation Technical Manual for Estuary Lakes Drive from Falkenburg Road to Palm River Road. This segment of Estuary Lakes Drive is currently a two (2) lane roadway. The following exceptions are requested to accommodate the proposed project.

Mr. Mike Williams May 3, 2022 Page 2

- 1. Bike Lanes TS-4 has 7 foot buffered bike lanes. The existing roadway does not have bike lanes.
- 2. Sidewalk TS-4 has sidewalk on both sides of the roadway. There is currently sidewalk along portion of the subject section of the roadway.

The justification for the Design Exception is as follows:

- 1. The subject parcel has limited frontage along Estuary Lakes Boulevard.
- 2. In conjunction, Hillsborough County is excepting the roadway sidewalk is to be constructed along specific sections of the roadway. In addition, the developer of the property along the north side of the road is to construct the sidewalk at the time of development of that parcel.
- 3. The developer of the subject parcel will construct sidewalk along the property frontage.

Figure 1 illustrates the limits of the proposed improvements and Figure 2 illustrates the proposed Typical Section.

Based on the above, it is our opinion, the proposed improvements to Estuary Lakes Drive will mitigate the impact of the project and meet the intent of the Transportation Technical Manual to the extent feasible.

Mr. Mike Williams May 3, 2022 Page 3

	e to contact us if you have any questions or require any additional
information.	
Best Regards,	
Dest Hegalds,	
Steven J Henry	
President	Inc.
Lincks & Associates, P.E. #51555	inc.
	č
Based on the inform	nation provided by the applicant, this request is:
	indion provided by the approxim, the respective
	Disapproved
	Approved
	Approved with Conditions
-	her questions or you need clarification, please contact Sheida
L. Tirado, P.E.	
	Sincerely,
	Sincerely,
	Sincerely, Michael J. Williams
	Michael J. Williams
	w

TABLE 1

ESTIMATED PEAK HOUR PROJECT TRIP ENDS (1)

8				
PM Peak Hour Trip Ends	Total	73 46 119	104	223
Peak rip Er	Out	46	52	86
PM	드	73	52	125
AM Peak Hour Trip Ends	Total	123	35	158
Peak ip En	Ont	28 95 123	4	109 158
AM T	듸	28	21	49
Daily	Trip Ends	1,385	817	2,202
	Size	305 DU's	15,000 SF	Total
믵	LUC	221	822	
Land	Use	Multi-Family	Retail	


(1) Source: ITE Trip Generation Manual, 11th Edition, 2021.




FALKENBURG ROAD

FIGURE 1


Mr. Mike Williams May 3, 2022 Page 6








TYPICAL SECTION ESTUARY LAKES DRIVE

FIGURE 2










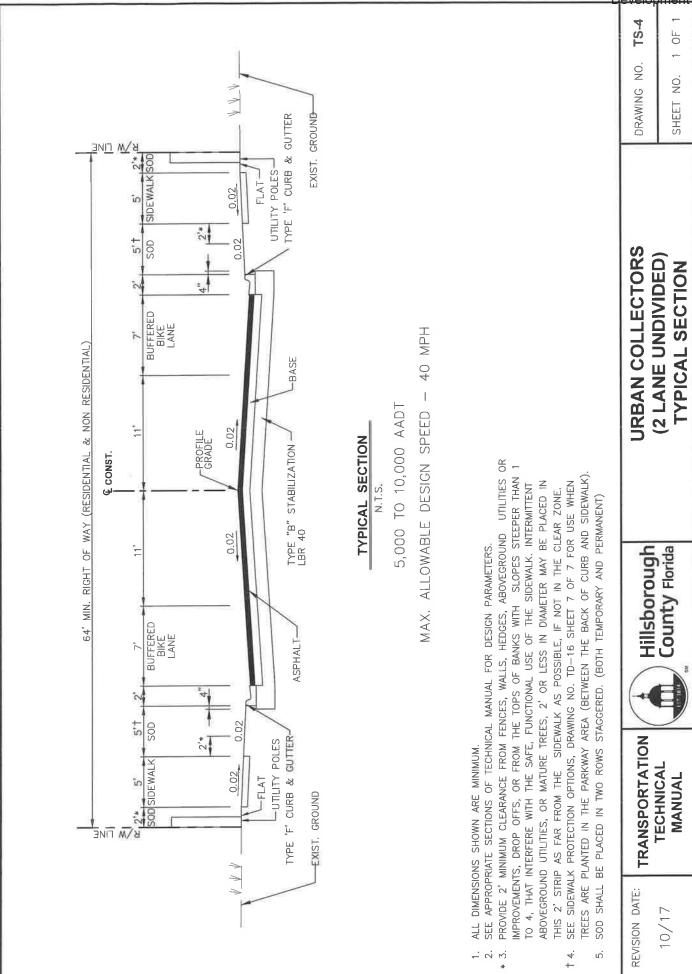
	Received May 3, 2022 Development Serviçe:
	20.000
HILLSBOROUGH COUNTY ROADWAY FUNCTIONAL CLASSIFICATION MAP	,
	4
LINCKS & ASSOCIATES, INC.	



	Received May 3, 2022 Development Services
	Bovelepinent convides
TS-4	

LINCKS & ASSOCIATES, INC.

Received May 3, 2022 Development Services **TS-4** OF. DRAWING NO. SHEET NO. **URBAN COLLECTORS** (2 LANE UNDIVIDED) TYPICAL SECTION SLOPES STEEPER THAN 1 Hillsborough County Florida **TECHNICAL** MANUAL



COMMISSION

Mariella Smith CHAIR
Pat Kemp VICE-CHAIR
Harry Cohen
Ken Hagan
Gwendolyn "Gwen" W. Myers
Kimberly Overman
Stacy White



DIRECTORS

Janet D. Lorton EXECUTIVE DIRECTOR
Elaine S. DeLeeuw ADMIN DIVISION
Sam Elrabi, P.E. WATER DIVISION
Rick Muratti, Esq. LEGAL DEPT
Reginald Sanford, MPH AIR DIVISION
Steffanie L. Wickham WASTE DIVISION
Sterlin Woodard, P.E. WETLANDS DIVISION

AGENCY COMMENT SHEET

REZONING				
HEARING DATE: April 18, 2022	COMMENT DATE: February 16, 2022			
PETITION NO.: 22-0452	PROPERTY ADDRESS: Estuary Lakes Drive & Palm River Rd.			
EPC REVIEWER: Mike Thompson	FOLIO #: multiple			
CONTACT INFORMATION: (813) 627-2600 X1219	STR: 29-29S-20E			
EMAIL: thompson@epchc.org				

REQUESTED ZONING: : Major Mod of PD

FINDINGS				
WETLANDS PRESENT	NO			
SITE INSPECTION DATE	NA			
WETLAND LINE VALIDITY	NA			
WETLANDS VERIFICATION (AERIAL PHOTO,	None in the modification area			
SOILS SURVEY, EPC FILES)				

INFORMATIONAL COMMENTS:

Wetlands Division staff of the Environmental Protection Commission of Hillsborough County (EPC) inspected the above referenced site in order to determine the extent of any wetlands and other surface waters pursuant to Chapter 1-11, Rules of the EPC. This determination was performed using the methodology described within Chapter 62-340, Florida Administrative Code, and adopted into Chapter 1-11. The site inspection revealed that no wetlands or other surface waters exist within the above referenced parcel.

Please be advised this wetland determination is informal and non-binding. A formal wetland delineation may be applied for by submitting a "WDR30 - Delineation Request Application". Once approved, the formal wetland delineation would be binding for five years.



Adequate Facilities Analysis: Rezoning

Jurisdiction: Hillsborough County Proposed Zoning: Planned Development

Case Number: RZ 22-0452 Future Land Use: RMU-35

HCPS #: RZ-432 Maximum Residential Units: 305

Location: South of Estuary Lakes Drive and west of **Residential Type:** Multifamily

Palm River Road, Tampa, 33619

Parcel Folio Number(s): 72210-1316, et al.

School Data	Frost Elementary	Giunta Middle	Spoto High
FISH Capacity Total school capacity as reported to the Florida Inventory of School Houses (FISH)	966	1558	2449
2021-22 Enrollment K-12 enrollment on 2021-22 40 th day of school. This count is used to evaluate school concurrency per Interlocal Agreements with area jurisdictions	522	867	1731
Current Utilization Percentage of school capacity utilized based on 40 th day enrollment and FISH capacity	54%	56%	71%
Concurrency Reservations Existing concurrency reservations due to previously approved development. Source: CSA Tracking Sheet as of 2/24/2022	38	262	422
Students Generated Estimated number of new students expected in development based on adopted generation rates. Source: Duncan Associates, School Impact Fee Study for Hillsborough County, Florida, Dec. 2019	35	13	16
Proposed Utilization School capacity utilization based on 40 th day enrollment, existing concurrency reservations, and estimated student generation for application	62%	73%	89%

Notes: Adequate capacity currently exists for the proposed project at Frost Elementary, Giunta Middle, and Spoto High School.

This is an analysis for adequate facilities only and is NOT a determination of school concurrency. A school concurrency review will be issued PRIOR TO preliminary plat or site plan approval.

Matthew Pleasant

Department Manager, Planning & Siting Growth Management Department

Hillsborough County Public Schools

E: matthew.pleasant@hcps.net

Matthew Pleasant

P: 813.272.4429



AGENCY REVIEW COMMENT SHEET

NOTE: THIS IS ONLY FOR ESTIMATE PURPOSES, BASED ON THE FEES AT THE TIME THE REVIEW WAS MADE. ACTUAL FEES WILL BE ASSESSED BASED ON PERMIT APPLICATIONS RECEIVED AND BASED ON THE FEE SCHEDULE AT THE TIME OF BUILDING PERMIT APPLICATION.

TO: Zoning Review, Development Services DATE: 04/07/2022

REVIEWER: Ron Barnes, Impact & Mobility Fee Coordinator

APPLICANT: Woodfield Acquisitions LLC **PETITION NO:** 22-0452

LOCATION: SW corner of Estuary Lakes Dr & Palm River Rd

FOLIO NO: 72210.1316, .1322, .1308, .1306, .1304, .1320

Estimated Fees:

Option 1: Retail Center General Office

(Per 1,000 s.f.) (Per 1,000 s.f.) Mobility: \$12,206 Mobility: \$7,502

Fire: \$313 Fire: \$158

Option 2:

Retail (48,508 s.f.) (Fee estimate based on 1,200 s.f., MF Units 1-2 story)

(Per 1,000 s.f.) (Per Unit)

Mobility: \$12,206 * 48.508 = \$592,088.65 Mobility: \$5,995 * 305 = \$1,828,475

Fire: \$313 * 48.508 = \$15,183 Parks: \$1,555 * 305 = \$474,275

School: \$3,891 * 305 = \$1,186,755

Fire: \$249 * 305 = \$75,945 Total MF estimate: \$3,565,450

Project Summary/Description:

Urban Mobility, Central Parks/Fire - Option 1: 92,508 s.f. retail/office (not broken out); Option 2: 48,508 s.f. retail and 305 MF units

WATER RESOURCE SERVICES REZONING REVIEW COMMENT SHEET: WATER & WASTEWATER

PETITION NO.: MM22-0452 REVIEWED BY: Randy Rochelle DATE: 2/15/2022
FOLIO NO.: 72210.1304, 72210.1306, 72210.1308, 72210.1316, 72210.1320 & 72210.1322
WATER
The property lies within the <u>City of Tampa</u> Water Service Area. The applicant should contact the provider to determine the availability of water service.
A inch water main exists _ (adjacent to the site), _ (approximately feet from the site) This will be the likely point-of-connection, however there could be additional and/or different points-of-connection determined at the time of the application for service. This is not a reservation of capacity.
Water distribution system improvements will need to be completed prior to connection to the County's water system. The improvements include and will need to be completed by the prior to issuance of any building permits that will create additional demand on the system.
WASTEWATER
The property lies within the <u>City of Tampa</u> Wastewater Service Area. The applicant should contact the provider to determine the availability of wastewater service.
A inch wastewater gravity main exists _ (adjacent to the site), _ (approximately _ feet from the site) This will be the likely point-of-connection, however there could be additional and/or different points-of-connection determined at the time of the application for service. This is not a reservation of capacity.
Wastewater collection system improvements will need to be completed prior to connection to the County's wastewater system. The improvements include and will need to be completed by the prior to issuance of any building permits that will create additional demand on the system.
COMMENTS

VERBATIM TRANSCRIPT

HILLSBOROUGH COUNTY, FLORIDA BOARD OF COUNTY COMMISSIONERS

	>
IN RE:)
ZONE HEARING HEARINGS	MASTER)

ZONING HEARING MASTER HEARING
TRANSCRIPT OF TESTIMONY AND PROCEEDINGS

BEFORE:

SUSAN FINCH

Land Use Hearing Master

DATE:

Monday, May 16, 2022

TIME:

Congluding at 10:14 p.m.

Concluding at 10:14 p.m.

PLACE:

Robert W. Saunders, Sr. Public

Library

Ada T. Payne Community Room

1505 N. Nebraska Avenue Tampa, Florida 33602

Reported via Cisco Webex Videoconference by:

Christina M. Walsh, RPR
Executive Reporting Service
Ulmerton Business Center
13555 Automobile Blvd., Suite 130
Clearwater, FL 33762
(800) 337-7740

	Page 219
1	HILLSBOROUGH COUNTY, FLORIDA BOARD OF COUNTY COMMISSIONERS
2	
3	ZONING HEARING MASTER HEARINGS May 16, 2022
4	ZONING HEARING MASTER: SUSAN FINCH
5	
6	D3: Application Number: MM 22-0452
	Applicant: Woodfield Acquisitions, LLC
7	Estuary Lakes Dr. intersection
8	Folio Number: 072210.1304 + Multiple Acreage: 8.73 acres, more or less
9	Comprehensive Plan: RMU-35 Service Area: Urban
10	Existing Zoning: PD 02-0139 Request: Rezone to Planned Development
11	Regules Co Trainied Development
12	
13	
14	
15	
16	
17	
18	
19	
20	
21	
22	
23	
24	
25	

Page 220 MR. GRADY: The last item is agenda item 1 2 D-3, Major Mod Application 22-0452. applicant's Woodfield Acquisitions, LLC. request is for Major Modification to existing 4 5 Planned Development. Tim Lampkin will provide staff 6 7 recommendation after presentation by the applicant. 8 HEARING MASTER FINCH: All right. Is the applicant here? 9 If we could clear the room quietly, so we 10 11 can finish the agenda. I really appreciate it. 12 Go ahead. 13 MS. CORBETT: Good evening. Kami Corbett 14 with the law firm of Hill Ward Henderson, 101 East 15 Kennedy Boulevard, Suite 2700, and I have a very brief PowerPoint. We'll be quick tonight. Been a 16 17 long night. 18 This is the surrounding -- that was. This is 19 the surrounding area. This is Falkenburg Road. 20 This is Palm River Road, I-75. It's where the Bass 21 Pro shops is located. Dave & Busters. Lot of 22 multifamily in the area. The Carvana Tower, the 23 Home 2 Suites. And then to the south, you've got 24 the Flying Indoor Skydiving and Top Golf. 25 This is one of the last remaining

Page 221

developable parcels in the Estuary PD, and we

are -- next slide -- proposing two developments

options. One is retaining the existing

entitlements and have that as one option.

And then option two is to add multifamily uses and retail uses to Pod C or it's now Pod E, and that's 305 multifamily units and 15,000 square feet of retail. Next slide.

Overall key staff findings. They found it compatible and consistent with the Comprehensive Plan. The RMU-35 Land Use Category is a mix -- calls for a mix of urban uses. Consistent with Objectives 34 with an urban level of intensity.

We are well below the maximums that would be allowed for multifamily, and everyone's recommending approval. And we actually result on reduction of 1580 daily trips.

And with that, we are -- I'm here to answer any questions. Rob Fulp from Lincks & Associates is also here if you have questions, but the reason why we're -- really the reason we had to go two options for development is to deal with the new access standards that the County adopted.

And so we needed to just change that one area and the access points for that; otherwise, it

	Page 222
1	was too awkward to try to fit it all within one
2	option. So that's why we have two.
3	HEARING MASTER FINCH: Just one quick
4	clarification for the record. So there's a waiver
5	request for that two-to-one required setback?
6	MS. CORBETT: Yes.
7	HEARING MASTER FINCH: And that already
8	applies to your existing approval?
9	MS. CORBETT: Correct.
10	HEARING MASTER FINCH: It's added for that?
11	MS. CORBETT: Correct. Just to add it over
12	to this, and staff has found that approvable.
13	HEARING MASTER FINCH: All right.
14	Understood. Thank you. That was my only question.
15	I appreciate it.
16	Development Services, please.
17	MR. LAMPKIN: Hello. Tim Lampkin,
18	Development Services. I am going to share my
19	screen. All right.
20	The location is in the Brandon
21	MR. PUTNAM: We're not seeing your screen.
22	MR. LAMPKIN: Okay. Are you seeing
23	anything?
24	MR. PUTNAM: Just you.
25	MR. LAMPKIN: Just me. Hold on.

Page 223 MR. PUTNAM: If you go to share in the Webex 1 2 section --3 MR. LAMPKIN: Are you seeing it now? MR. PUTNAM: No. What you need to do is 4 5 share you screen, not the PowerPoint presentation within Webex. 6 MR. LAMPKIN: That is what I'm doing. If 8 everyone can just bear with me one second. Okay. 9 How's that? MR. PUTNAM: No. Okay. So you have your 10 PowerPoint presentation already open. Correct? 11 12 MR. LAMPKIN: I do, yes. 13 MR. PUTNAM: On that share button in 14 Webex --15 MR. LAMPKIN: I can do it without a PowerPoint. 16 17 HEARING MASTER FINCH: Mr. Lampkin, why 18 don't we proceed with that, just do your verbal 19 presentation, please. 20 MR. LAMPKIN: Perfect. All right. This is 21 located in the Brandon community. It's 22 approximately 8.73 acres. The Future Land Use is 23 Residential Mixed-Use-35. The surrounding land use 24 is also Residential Mixed-Use-35. The immediately 25 surrounding properties are MU-35 on all sides.

Page 224 Most of the surrounding area is within the 1 PD to the north is the PD to the south is the PD. To the east is the Palm River Road and I-75right-of-way. 5 The applicant's proposing two development 6 options. The first option is the current plan which allows the blending of uses, and option two is 8.73-acre Pod E being from the existing 26.96-acre of pod C. And they're proposing to have 305 units of 10 multifamily and 15,000 square feet of retail. And 11 12 the Planning Commission, Transportation, 13 Environmental Protection, no one had any issues. Staff finds it approvable, and that concludes my 14 15 oral presentation. 16 HEARING MASTER FINCH: Thank you so much. Ι 17 appreciate it. 18 Let's hear from the Planning Commission. 19 MS. LLANOS: Karla Llanos, with the --20 senior planner with the Planning Commission. 21 Okay. So first of all, I want to make a correction on the dais. The correction is a typo 22 23 to the staff report from 350 dwelling units to 305. 24 Just to note for the record. 25 HEARING MASTER FINCH: I do have your

Page 225

- 1 revised report.
- MS. LLANOS: Thank you.
- The subject site is currently vacant.
- 4 Consists of a total of 8.7 acres in size and is
- 5 part of a larger approved Planned Development,
- 6 which is 02-0139.
- 7 The subject property is located within the
- 8 Urban Service Area. It falls within the limits of
- 9 the Brandon Community Plan, and the property's
- 10 Future Land Use designation is Regional
- Mixed-Use-35.
- The original Mixed-Use-35 Future Land Use
- Category is pretty dominant in this -- overall in
- this area. So the applicant is requesting a Major
- Modification with two options.
- So the first is they're looking to modify,
- obviously, the PD to develop the remaining
- 18 8.7 acres of vacant land, and the applicant is
- 19 choosing to retain the current existing
- 20 entitlements of option one, which currently allows
- for 389,000 square feet of retail or Research
- Corporate Park uses and 90 hotel rooms.
- 23 As the current conditions, the
- 24 nonresidential square footage is allowed to be
- converted to additional hotel rooms and vice versa.

Page 226

A conversion rate of 190 square feet to one hotel room.

So option two is to develop 305 multifamily residential units and 15,000 square feet of Commercial Neighborhood uses. On 8.7-acre site, the maximum intensity that can be considered is 757,944 square feet.

The proposed square footage is well below the maximum that can be considered for the site and, therefore, is consistent with the intensity expected in the Regional Mixed-Use-35 Future Land Use Category.

The proposed modification is consistent with Objective 34 of the Future Land Use Element, which calls for an urban level of intensity and mixed-use developments along the Interstate 75 corridor.

The intent of the Regional Mixed-Use-35

Future Land Use Category is to form a regional activity center which incorporates internal road systems, building, clustering, and mixing of uses.

The modification request is consistent with Regional Mixed-Use-35 Future Land Use as previously mentioned. And a request for that Major Modification supports the vision of that Brandon Community Plan.

Executive Reporting Service

	Page 227
1	Overall, the proposed rezoning will allow
2	for development that is consistent with the goals,
3	objectives, and policies of the Future of
4	Hillsborough County Comprehensive Plan for the
5	unincorporated Hillsborough County.
6	That and it is compatible with the
7	existing and Planned Development pattern found
8	within the surrounding area.
9	So based upon those considerations, Planning
10	Commission staff finds the proposed rezoning Major
11	Modification consistent with the Future of
12	Hillsborough Comprehensive Plan for the
13	unincorporated Hillsborough County subject to
14	conditions proposed by Development Services staff.
15	And I will stand for any questions.
16	HEARING MASTER FINCH: No questions at this
17	time but thank you.
18	Is there anyone in the room or online that
19	wants to speak in support?
20	No one online or in opposition? Seeing no
21	one.
22	All right. Development Services, I just
23	have one question. I just noticed in the proposed
24	draft conditions it looks like, unless I'm not
25	reading this correctly Mr. Grady or Mr. Lampkin,

Page 228 whoever would like to answer -- it identifies 1 2 option one. And it talks about the reference to the hotel conversion for the nonresidential square 4 footage. 5 But then when you go to option two and it 6 lays out that new proposed use of the 305 multifamily and the 15,000 of CN uses, it also makes a reference to a conversion of hotel rooms. Is that accurate that there's a hotel option in 10 option two? 11 MR. LAMPKIN: That -- so that is correct, 12 unless the applicant is not proposing to put a 13 That is -- so I believe that the applicant 14 wants to have the hotel as an option. 15 HEARING MASTER FINCH: All right. We'll ask 16 Ms. Corbett when we get to her and clarify that. 17 All right. Mr. Grady, did you have any 18 comments? We'll just clarify --19 MR. GRADY: Just clarify with the applicant. 20 HEARING MASTER FINCH: All right. Ms. Corbett, if you could help us. We're ready for 21 22 rebuttal. 23 Are you aware of the condition I'm looking 24 at? 25 MS. CORBETT: Yes, I am. I'm going to phone

Page 229 a friend. I see Dallas Evans, who is our civil 1 2 engineer, on the video. And I'd ask, Dallas, I'm not aware of any reason that we're trying to retain 4 a hotel conversion here, are you? 5 HEARING MASTER FINCH: In option two. 6 MS. CORBETT: In option two. 7 MR. EVANS: No, there wasn't. Actually, the 8 hotel that was anticipated has been built out already. It was just that when those two 10 conditions were split out, it was retained in both 11 conditions. There was no specific theme. 12 MS. CORBETT: We had a little struggle 13 collectively trying to figure out how to create an 14 option two that didn't adversely affect anything 15 else, and I don't think it was anticipated that the 16 hotel conversion was important to approval. 17 HEARING MASTER FINCH: All right. So it 18 would be acceptable to you to strike that portion 19 that refers to the hotel room under option two? 20 MS. CORBETT: Yes. Because we created a new 21 pod is what we've done under option two for the multifamily. That was the intent of the 22 23 modification. 24 HEARING MASTER FINCH: Understood. 25 right. Thank you for that clarification. Did you

	Page 230
1	have any additional comments before I close?
2	MS. CORBETT: I do not.
3	HEARING MASTER FINCH: All right. Then with
4	that, we'll close Major Modification
5	THE CLERK: Ma'am, I'm sorry. I need the
6	address for Dallas Evans.
7	HEARING MASTER FINCH: Mr. Evans, if you
8	could give us your name and address for the record,
9	please.
10	MR. EVANS: Dallas Evans, 3810 Northdale
11	Boulevard, Tampa.
12	HEARING MASTER FINCH: Thank you so much.
13	If there's nothing else, then we'll close
14	Major Modification 22-0452 and adjourn the hearing.
15	Thank you-all for your time and testimony.
16	(Hearing was concluded at 10:14 p.m.)
17	
18	
19	
20	
21	
22	
23	
24	
25	

Executive Reporting Service

HILLSBOROUGH COUNTY, FLORIDA BOARD OF COUNTY COMMISSIONERS

	X
IN RE:)
ZONE HEARING MASTER HEARINGS)
) X

ZONING HEARING MASTER HEARING
TRANSCRIPT OF TESTIMONY AND PROCEEDINGS

BEFORE:

PAMELA JO HATLEY

Land Use Hearing Master

DATE:

Monday, April 18, 2022

TIME:

Commencing at 6:00 p.m.

Concluding at 7:37 p.m.

PLACE:

Robert W. Saunders, Sr. Public

Library

Ada T. Payne Community Room

1505 N. Nebraska Avenue Tampa, Florida 33602

Reported via Cisco Webex Videoconference by:

Christina M. Walsh, RPR
Executive Reporting Service
Ulmerton Business Center
13555 Automobile Blvd., Suite 130
Clearwater, FL 33762
(800) 337-7740

Executive Reporting Service

Page 11 Item A-20, Rezoning-PD 22-0420. 1 This 2 application is being continued by the applicant to the May 16, 2022, Zoning Hearing Master Hearing. Item A-21, Rezoning-Standard 22-0423. 4 5 application is out of order to be heard and is being continued to the May 16, 2022, Zoning Hearing 6 Master Hearing. 8 Item A-22, Rezoning-PD 22-0433. application is out of order to be heard and is 9 being continued to the May 16, 2022, Zoning Hearing 10 11 Master Hearing. 12 Item A-23, Rezoning-PD 22-0441. This 13 application is being continued by the applicant to 14 the May 16, 2022, Zoning Hearing Master Hearing. 15 Item A-24, Rezoning-PD 22-0422 [0442]. This 16 application is out of order to be heard and is 17 being continued to the May 16, 2022, Zoning Hearing 18 Master Hearing. 19 Item A-25, Rezoning-PD 22-0443. 20 application is being continued by the applicant to 21 the May 16, 2022, Zoning Hearing Master Hearing. 22 Item A-26, Rezoning-PD 22-0444. 23 application is being continued by the applicant to 24 the May 16, 2022, Zoning Hearing Master Hearing. 25 Item A-27, Major Mod Application 22-0452.

Page 12 This application is being continued by the 1 applicant to the May 16, 2022, Zoning Hearing Master Hearing. Item A-28, Rezoning-Standard 22-0453. 4 This 5 application is out of order to be heard and is being continued to the May 16, 2022, Zoning Hearing 6 Master Hearing. Item A-29, Rezoning-Standard 22-0456. application is out of order to be heard and is 9 being continued to the May 16, 2022, Zoning Hearing 10 Master Hearing. 11 12 Item A-30, Rezoning-Standard 22-0552. 13 application is being withdrawn from the Zoning 14 Hearing Master Hearing process. 15 Item A-31, Rezoning-Standard 22-0557. 16 application is out of order to be heard and is 17 being continued to the May 16, 2022, Zoning Hearing 18 Master Hearing. Item A-32, Rezoning-Standard 22-0576. 19 20 application is being withdrawn from the Zoning 21 Hearing Master process. 2.2 And, also, one additional correction on --23 for the continuance date for item A-14. 24 Rezoning-PD 22-0207. The actual continuance date 25 is going to be July 25th, 2022.

EXHIBITS SUBMITTED DURING THE ZHM HEARING

SIGN-IN SHEET: RFR, (DATE/TIME: <u>5/W/2692</u>	ZHM PHM, LUHO HEARING MASTER: Susan Fineh PAGE 1 OF 5
PLEASE PRINT CLE	ARLY, THIS INFORMATION WILL BE USED FOR MAILING
APPLICATION # RZ 22-0423	MAILING ADDRESS PO BOX 273417 CITY Tampa STATE FL ZIP 368 PHONE
APPLICATION# RZ 226456	PLEASE PRINT NAME David Wright MAILING ADDRESS PO Box 273417 CITY Tampa STATE FL ZIP 3368PHONE (813) 230-747
APPLICATION# RZ18-6798	MAILING ADDRESS 401 E Jacky 50 CITY 1/14 STATE PZ ZIP 3361 PHONE
APPLICATION# RZ 18-0798	MAILING ADDRESS PO BOX 1115 CITY STATE F1 ZIP 33575 PHONE 813.812.9760
APPLICATION# RZ 18-0798	NAME WICLIAM BREDGEARE MAILING ADDRESS 109 2 ^{NJ} ST NW CITY RUSKIN STATE FT ZIP 3>5 20 PHONE 917-617-700
APPLICATION# RZQG-1257	MAILING ADDRESS / E Kenve by Ble/ Sac 3700 Tomped CITY TAM DU STATE FL ZIP 3500 PHONE 8 - 22 97 8421

LUHO
HEARING MASTER: Sugan Finch
PAGE 2 OF 5 SIGN-IN SHEET: RFR, ZHM PHM, LUHO DATE/TIME: 5/16/2622 PLEASE PRINT CLEARLY, THIS INFORMATION WILL BE USED FOR MAILING **APPLICATION #** MAILING ADDRESS 10408 Blooming dal Auchue CITY Riverview STATE ZIP 375 PHONE 813-309-661 PLEASE PRINT LUKE LIROT **APPLICATION #** R Z 20-125 MAILING ADDRESS 2240 BELLENIR RD. "190 CITY CLEARWATER STATE FL ZIP 33764 PHONE 727'536.2100 PLEASE PRINT **APPLICATION #** NAME MAILING ADDRESS STATE FL ZIP 33908 HONE (239)560-5864 **APPLICATION #** NAME RAM A. CALCO IR. MAILING ADDRESS 18422 SWAN LAKE 1 Dr. 20-1253 CITY LUT 2 STATE FL ZIB35/9 PHONE 813 '50 PLEASE PRINT JAY A. Muffly **APPLICATION #** RZ 26-1253 MAILING ADDRESS 102 STH AVE CITY LUTZ STATE FL ZIP 3354 PHONE 949-2224 **APPLICATION #** RZ 28-1257 MAILING ADDRESS 505 012 Grove Da CITY Luta STATE ZIP 33548 PHONE 813-949

SIGN-IN SHEET: RFR, ZHM. PHM, LUHO DATE/TIME: 5/14/2022 HEARING MASTER: SUSAN FINCH		
PLEASE PRINT CLE	ARLY, THIS INFORMATION WILL BE USED FOR MAILING	
APPLICATION #	PLEASE PRINT NAME Isabelle albert	
RZ 22-0586	MAILING ADDRESS 1000 v ashley Dr. Suite 900	
	CITY Tempe STATE PC ZIP 33 629 PHONE 813 331 0976	
APPLICATION#	PLEASE PRINT NAME ATOM BRUCKENTER	
RZ 22-8498	MAILING ADDRESS 4477 W. LENNER BUS	
	CITY AM PA STATE ZIP 336 PHONE (P13) 729-7200	
APPLICATION #	PLEASE PRINT COLL KINSKING IN	
RZ 22-6697	MAILING ADDRESS DOS DAT AUGS. # 451	
	CITY The POP STATE FI ZIP 377 PHONE SOUR-	
APPLICATION #	NAME Suckerser	
12 22-6199	MAILING ADDRESS 4427 J. KENNEDT BLUE	
	CITY AMPA STATE ZIP 376° PHONE (813)229-?>	
APPLICATION #	PLEASE PRINT TOY MARPUE	
RZ 22-0699	MAILING ADDRESS / Z. 40/ CAWSA ZANC	
	CITY Then 2/05/SKATE TO ZIP PHONE 6/3	
APPLICATION#	PLEASE PRINT JUDGE SQ+0	
KZ 22-0702	MAILING ADDRESS 4103 N. Herbara Aug	
	CITY TOC STATE C ZIP 3360 PHONE \$33.447	

SIGN-IN SHEET: RFR, ZHM PHM, LUHO
DATE/TIME: 5/W/2622 HEARING MASTER: Sugan Finch

PLEASE PRINT CLE	ARLY, THIS INFORMATION WILL BE USED FOR MAILING
APPLICATION #	PLEASE PRINT DELLE TOURS OF THE PRINT OF THE
RZ-22-676	MAILING ADDRESS 200 14 /4 5. # 45 (CITY F. Pele STATE (4 ZIP 374 PHONE 404 1 76
	· ·
RZ 22-6762	MAILING ADDRESS LOLD - 3074 SO - CITY STATE ZIP 369 PHONE 813-215-114
APPLICATION #	PLEASE PRINT
RZ 22-6762	NAME W.L Sexter Cook Tr MAILING ADDRESS 6210 36 My So
	CITY The STATE of ZIP3411 PHONE CONTINUES SE
APPLICATION#	NAME DAVIS M. Smith
RZ 22-0439	MAILING ADDRESS 401 E. Julison Strol St 2100
	CITY 1 STATE F/ ZIP 3360) PHONE 8/3 225-50/
APPLICATION #	PLEASE PRINT NAME JESSICA ICEMAN
PZ 22-0439	MAILING ADDRESS 401 Fast Jackson St # 210
	CITY Tampa STATE FL ZIP 3360ZPHONE 813-222-300
APPLICATION #	NAME Maly
RZ 22-6441	MAILING ADDRESS 325 5 RW
	CITY Janpa STATE T ZIPBUOG PHONE

SIGN-IN SHEET: RFR, ZHM PHM, LUHO DATE/TIME: 5/14/2122 HEARIN LUHO
HEARING MASTER: SUSAn Finch

PAGE 5 OF 5 **PLEASE** PRINT CLEARLY. THIS INFORMATION WILL BE USED FOR MAILING **APPLICATION #** NAME TODD AMADEN R7 22-8441 MAILING ADDRESS 8515 Parm KIVED ___STATE FL ZIP33419 PHONE 421 - 784 PLEASE PRINT **APPLICATION #** MAILING ADDRESS 3923 Coconut Palm Dr: R7 22 6441 __state / < zip ____phone PLEASE PRINT GROWN **APPLICATION #** R> 22-8441 MAILING ADDRESS 12916 Para Rd STATE ZIP 33675 PHONE PLEASE PRINT **APPLICATION #** NAME . RZ 22-8441 _ STATE FL ZIP 33635PHONE 542-838) PLEASE PRINT NAME Kum' Cer held **APPLICATION #** MAILING ADDRESS 101 E Komery 18hd Ste 3700 CITY THYPH STATE FL ZIBBGOZ PHONES 13-227842 PLEASE PRINT **APPLICATION #** NAME ___ 22-6452 MAILING ADDRESS 3816 CITY Tampa STATE FL ZIP 33624 PHONE (813) 394-059 HEARING TYPE: ZHM, PHM, VRH, LUHO DATE: <u>5/16/2022</u>

HEARING MASTER: Susan Finch PAGE: 1 OF 1

APPLICATION #	SUBMITTED BY	EXHIBITS SUBMITTED	HRG. MASTER YES OR NO
MM 22-0452	Brian Grady	1. Revised Staff Report	Yes (copy)
MM 22-0452	Kami Corbett	2. Applicant Presentation Packet	No
RZ 22-0439	Brian Grady	1. Revised Staff Report	Yes (copy)
RZ 22-0439	Jessica Icerman	2. Applicant Presentation Packet	Yes (copy)
RZ 18-0798	Brian Grady	1. Revised Staff Report	Yes (copy)
RZ 18-0798	Mark Bentley	2. Applicant Presentation Packet	Yes (copy)
RZ 18-0798	Sandy Council	3. Opposition Presentation Packet	No
RZ 20-1253	Kami Corbett	1. Applicant Presentation Packet	No
RZ 20-1253	Dr. Dale Merryman	2. Applicant Presentation Packet	No
RZ 20-1253	Sam Calco	3. Opposition Presentation Packet	No
RZ 20-1253	Jay A. Muffly	4. Opposition Presentation Packet	No
RZ 20-1253	Susan Guess	5. Opposition Presentation Packet	No
RZ 20-1253	Christopher Capkovic	6. Opposition Presentation Packet	No
RZ 22-0580	Isabelle Albert	1. Applicant Presentation Packet	No
RZ 22-0697	Todd Pressman	1. Applicant Presentation Packet	No
RZ 22-0702	Todd Pressman	1. Applicant Presentation Packet	No
RZ 22-0441	William Molloy	1. Applicant Presentation Packet	No
RZ 22-0441	Susan Martin	2. Opposition Presentation Packet	No

MAY 16, 2022 - ZONING HEARING MASTER

The Zoning Hearing Master (ZHM), Hillsborough County, Florida, met in Regular Meeting, scheduled for Monday, May 16, 2022, at 6:00 p.m., held virtually.

Susan Finch, ZHM, calls the meeting to order and leads in the pledge of allegiance to the flag.

A. WITHDRAWALS AND CONTINUANCES

Brian Grady, Development Services, introduces staff and reviews changes/withdrawals/continuances.

C.1. RZ 22-0423

Brian Grady, Development Services, calls RZ 22-0423.

David Wright, applicant rep, requests continuance for RZ 22-0423.

Susan Finch, ZHM, calls proponents/opponents/grants continuance for RZ 22-0423.

C.2. RZ 22-0456

Brian Grady, Development Services, calls RZ 22-0456.

David Wright, applicant rep, requests continuance for RZ 22-0456.

Susan Finch, ZHM, calls proponents/opponents/grants continuance for RZ 22-0456.

Brian Grady, Development Services, continues changes/withdrawals/continuances.

Susan Finch, ZHM, overview of ZHM process.

Senior Assistant County Attorney Cameron Clark overview of oral argument/ZHM process.

Susan Finch, ZHM, Oath.

Brian Grady, Development Services, introduces staff.

B. REMANDS

B.1. RZ 18-0798

- Brian Grady, Development Services, calls RZ 18-0798.
- Mark Bentley, applicant rep, presents testimony.
- Susan Finch, ZHM, questions to applicant rep.
- Mark Bentley, applicant rep, answers ZHM questions.
- Susan Finch, ZHM, questions to applicant rep.
- Mark Bentley, applicant rep, answers ZHM questions.
- Brian Grady, Development Services, staff report.
- Susan Finch, ZHM, questions to Development Services.
- Brian Grady, Development Services, answers ZHM questions.
- Karla Llanos, Planning Commission, staff report.
- Susan Finch, ZHM, calls proponents/opponents.
- Sandy Council, opponent, provides testimony
- William Bredbenner, opponent, provides testimony.
- Susan Finch, ZHM, calls Development Services/applicant rebuttal.
- Mark Bentley, applicant rep, gives rebuttal.
- Susan Finch, ZHM, questions to applicant rep.
- Mark Bentley, applicant rep, answers ZHM questions.
- Susan Finch, ZHM, questions to Development Services.
- Brian Grady, Development Services, answers.
- Susan Finch, ZHM, calls applicant rebuttal/closes RZ 18-0798.

B.2. RZ 20-1253

- Brian Grady, Development Services, calls RZ 20-1253.
- Kami Corbett, applicant rep, presents testimony.
- Dr. Dale Meryman, applicant rep, presents testimony.
- Susan Finch, ZHM, questions to applicant rep
- Dr. Dale Meryman, answers ZHM questions.
- Kami Corbett, applicant rep, continues testimony.
- Brian Grady, Development Services, staff report.
- Karla Llanos, Planning Commission, staff report.
- Susan Finch, ZHM, calls proponents/opponents.
- Luke Lirot, opponent, provides testimony
- Max Forgey, opponent, provides testimony.
- Sam Calco, opponent, provides testimony.
- Jay A. Muffly, opponent, provides testimony.
- Susan Guess, opponent, provides testimony.
- Sam Calco, opponent, continues testimony.
- Kami Corbett, applicant rep, questions to opponent.
- Susan Guess, opponent, answers applicant rep questions.
- Kami Corbett, applicant rep, provides rebuttal.
- Dr. Dale Merryman, applicant rep, provides rebuttal.
- Kami Corbett, applicant rep, continues rebuttal.
- Susan Finch, ZHM, closes RZ 20-1253.

C. REZONING STANDARD (RZ-STD):

C.3. RZ 22-0580

- Brian Grady, Development Services, calls RZ 22-0580.
- Isabelle Albert, applicant rep, presents testimony.
- Isis Brown, Development Services, staff report.
- Exarla Llanos, Planning Commission, staff report.
- Susan Finch, ZHM, calls proponents/opponents/Development Services/applicant rebuttal/closes RZ 22-0580.

C.4. RZ 22-0690

- Brian Grady, Development Services, calls RZ 22-0690.
- Clayton Bricklemyer, applicant rep, presents testimony.
- ☑ Isis Brown, Development Services, staff report.
- Karla Llanos, Planning Commission, staff report.
- Susan Finch, ZHM, calls proponents/opponents/Development Services/applicant rebuttal/closes RZ 22-0690.

C.5. RZ 22-0697

- Brian Grady, Development Services, calls RZ 22-0697.
- Todd Pressman, applicant rep, presents testimony.
- Chris Grandlienard, Development Services, staff report.
- Karla Llanos, Planning Commission, staff report.
- Susan Finch, ZHM, calls proponents/opponents/Development Services/applicant rebuttal/closes RZ 22-0697.

C.6. RZ 22-0699

- Brian Grady, Development Services, calls RZ 22-0699.
- Clayton Bricklemyer, applicant rep, presents testimony.
- Isis Brown, Development Services, staff report.
- Karla Llanos, Planning Commission, staff report.
- Susan Finch, ZHM, calls proponents/opponents/closes RZ 22-0699.
- Susan Finch, ZHM, reopens RZ 22-0699.
- Deff Marple, opponent, provides testimony.
- Susan Finch, ZHM, questions to opponent.
- Deff Marple, opponent, answers ZHM questions.
- Clayton Bricklemyer, applicant rep, provides rebuttal.
- Susan Finch, ZHM, questions to applicant rep.
- Clayton Bricklemyer, applicant rep, answers ZHM questions and continues rebuttal.
- Susan Finch, ZHM, closes RZ 22-0699.
- Susan Finch, ZHM, calls break.
- Susan Finch, ZHM, resumes meeting.

C.7. RZ 22-0702

- Brian Grady, Development Services, calls RZ 22-0702.
- Susan Finch, ZHM, Oath.
- Todd Pressman, applicant rep, presents testimony.
- Susan Finch, ZHM, questions to applicant rep.
- Todd Pressman, applicant rep, answers ZHM questions and continues testimony.

- Susan Finch, ZHM, questions to applicant rep.
- Todd Pressman, applicant rep, answers ZHM questions and continues testimony.
- Susan Finch, ZHM, questions to applicant rep.
- Juana Soto, applicant rep, answers ZHM questions
- Todd Pressman, applicant rep, continues testimony.
- Susan Finch, ZHM, questions to applicant rep.
- Todd Pressman, applicant rep, answers ZHM questions and continues testimony.
- Chris Grandlienard, Development Services, staff report.
- Susan Finch, ZHM, questions to Development Services.
- Chris Grandlienard, Development Services, answers ZHM questions.
- Karla Llanos, Planning Commission, staff report.
- Susan Finch, ZHM, questions to Planning Commission.
- Exarla Llanos, Planning Commission, answers ZHM questions.
- Susan Finch, ZHM, questions to Planning Commission.
- Exarla Llanos, Planning Commission, answers ZHM questions.
- Susan Finch, ZHM, calls proponents/opponents.
- Thelma Fernandez, opponent, provides testimony.
- W. L. Saxton Cook Jr., opponent, provides testimony.
- Exarla Llanos, Planning Commission, answers ZHM questions.
- Susan Finch, ZHM, calls Development Services/applicant rebuttal.
- Todd Pressman, applicant rep, provides rebuttal.

- Juana Soto, applicant, provides rebuttal.
- Susan Finch, ZHM, closes RZ 22-0702.
- D. REZONING-PLANNED DEVELOPMENT (RZ-PD) & MAJOR MODIFICATION (MM):

D.1. RZ 22-0439

- Brian Grady, Development Services, calls RZ 22-0439.
- Dessica Icerman, applicant rep, provides testimony.
- David M. Smith, applicant rep, provides testimony
- Susan Finch, ZHM, questions to applicant rep.
- David M. Smith, applicant rep, answers ZHM questions.
- Israel Monsanto, Development Services, staff report.
- Susan Finch, ZHM, questions to Development Services.
- Israel Monsanto, Development Services, answers ZHM questions.
- Karla Llanos, Planning Commission, staff report.
- Susan Finch, ZHM, calls proponents/opponents/Development Services/applicant rebuttal.
- Dessica Icerman, applicant rep, provides rebuttal.
- Susan Finch, ZHM, questions to applicant rep.
- Dessica Icerman, applicant rep, answers ZHM questions.
- Susan Finch, ZHM, closes RZ 22-0439.

D.2. RZ 22-0441

- Brian Grady, Development Services, calls RZ 22-0441.
- Susan Finch, ZHM, Oath.
- William Molloy, applicant rep, presents testimony.

- Susan Finch, ZHM, questions to applicant rep
- William Molloy, applicant rep, answers ZHM questions and continues testimony.
- Todd Amaden, applicant rep, provides testimony.
- William Molloy, applicant rep, continues testimony
- Palex Azan, applicant rep, provides testimony.
- William Molloy, applicant rep, continues testimony.
- Michelle Heinrich, Development Services, staff report.
- Exarla Llanos, Planning Commission, staff report.
- Susan Finch, ZHM, calls proponents/opponents.
- Gerod Vernon, opponent, presents testimony.
- Susan Martin, opponent, presents testimony.
- Susan Finch, ZHM, calls Development Service/applicant rebuttal.
- William Malloy, applicant rep, provides rebuttal.
- Susan Finch, ZHM, closes RZ 22-0441.

D.3. MM 22-0452

- Brian Grady, Development Services, calls MM 22-0452.
- Kami Corbett, applicant rep, presents testimony.
- Susan Finch, ZHM, questions to applicant rep.
- Kami Corbett, applicant rep, answers ZHM questions.
- Timothy Lampkin, Development Services, staff report.
- Karla Llanos, Planning Commission, staff report.
- Susan Finch, ZHM, calls proponents/opponents/Development Services

- Susan Finch, ZHM, questions to Development Services.
- Timothy Lampkin, Development Services, answers ZHM questions.
- Kami Corbett, applicant rep, provides rebuttal.
- Dallas Evans, applicant rep, provides rebuttal.
- Susan Finch, ZHM, closes MM 22-0452.

ADJOURNMENT

Susan Finch, ZHM, adjourns meeting.



Application 1	No. M	172	2-0452	
Name:	Iran	Grad	V .	
Entered at Pu	blic He	aring: 🗾	5/16/2000	2
Exhibit #	D	Date: _5	16/2022	

Unincorporated Hillsborough County Rezoning		
Hearing Date: May 16, 2022 Report Prepared: May 13, 2022	Petition: MM 22-0452 West side of Palm River Road, south of Estuary Lakes Drive	
Summary Data:		
Comprehensive Plan Finding:	CONSISTENT	
Adopted Future Land Use:	Regional Mixed Use-35 (35 du/ga; 2.00 FAR)	
Service Area:	Urban	
Community Plan:	Brandon	
Requested Modification:	Modification to PD 02-0139 to develop (Option1) 379,000 sq ft of retail and/or Research corporate Park and hotel uses (Option 2) to develop 305 multi-family residential units and 15,000 sq ft of CN uses	
Parcel Size (Approx.):	8.7 ± acres (378,972 square feet)	
Street Functional Classification:	Estuary Lakes Drive – Local Palm River Road – Local	
Locational Criteria:	Not Applicable	
Evacuation Zone:	The subject property is located within Evacuation Zone D	



Plan Hillsborough planhillsborough.org planner@plancom.org 813 – 272 – 5940 601 E Kennedy Blvd 18th floor Tampa, FL, 33602

Context

- The site is currently vacant and consists of a total of 8.7 ± acres and is part of a larger approved Planned Development (PD 02-0139) and is located on the west side of Palm River Road on the southside of Estuary Lakes Drive. The subject property is located within the Urban Service Area (USA). It falls within the limits of the Brandon Community Plan.
- The property's Future Land Use designation is Regional Mixed Use-35 (RMU-35). Typical
 uses in the RMU-35 Future Land Use category include residential, regional scale retail
 commercial, office and business park uses, research corporate park uses, light industrial,
 multi-purpose and clustered residential and/or mixed-use projects.
- The RMU-35 Future Land Use category is the predominate category of the overall area.
 Other Future Land Use categories in the immediate area are Urban Mixed Use-20 (UMU-20 located west of Falkenburg Road, north of State Road 60, and south of Causeway Boulevard.
- The overall area contains a mix of uses. Surrounding zoning districts include various Planned Developments (PDs) approved for both residential and commercial development to the north, east and south. To the west is Brandon Town Center Mall.
- The applicant is requesting a Major Modification with two options. (Option1): 379,000 sq ft of retail and/or Research Corporate Park and hotel uses (Option 2) to develop 305 multifamily residential units and 15,000 sq ft of CN uses.

Compliance with Comprehensive Plan:

The following Goals, Objectives and Policies apply to this modification request and are used as a basis for a consistency finding

Future Land Use Element

Urban Service Area

Objective 1: Hillsborough County shall pro-actively direct new growth into the urban service area with the goal that at least 80% of all population growth will occur within the USA during the planning horizon of this Plan. Within the Urban Service Area, Hillsborough County will not impede agriculture. Building permit activity and other similar measures will be used to evaluate this objective.

Policy 1.4: Compatibility is defined as the characteristics of different uses or activities or design which allow them to be located near or adjacent to each other in harmony. Some elements affecting compatibility include the following: height, scale, mass and bulk of structures, pedestrian or vehicular traffic, circulation, access and parking impacts, landscaping, lighting, noise, odor and architecture. Compatibility does not mean "the same as." Rather, it refers to the sensitivity of development proposals in maintaining the character of existing development.

Neighborhood/Community Development

Objective 16: Neighborhood Protection The neighborhood is a functional unit of community development. There is a need to protect existing neighborhoods and communities and those that

MM 22-6452

will emerge in the future. To preserve, protect and enhance neighborhoods and communities, all new development must conform to the following policies.

- **Policy 16.1:** Established and planned neighborhoods and communities shall be protected by restricting incompatible land uses through mechanisms such as:
 - a) locational criteria for the placement of non-residential uses as identified in this Plan.
 - b) limiting commercial development in residential land use categories to neighborhood scale;
 - c) requiring buffer areas and screening devices between unlike land uses;
- **Policy 16.2**: Gradual transitions of intensities between different land uses shall be provided for as new development is proposed and approved, through the use of professional site planning, buffering and screening techniques and control of specific land uses.
- **Policy 16.3:** Development and redevelopment shall be integrated with the adjacent land uses through:
 - a) the creation of like uses: or
 - b) creation of complementary uses; or
 - c) mitigation of adverse impacts; and
 - d) transportation/pedestrian connections
- **Policy 16.5:** Development of higher intensity non-residential land uses that are adjacent to established neighborhoods shall be restricted to collectors and arterials and to locations external to established and developing neighborhoods.

INTERSTATE 74 CORRIDOR DEVELOPMENT

- **Objective 34:** Plan categories for the Interstate 75 corridor shall permit urban level intensities that will encourage mixed use patterns of development.
- **Policy 34.1:** Allow for developments at urban level intensities commensurate with the designated land use categories, but which do not endanger the viability and/or aesthetic characteristics of conservation and preservation areas, as defined.

Livable Communities Element: Brandon Community Plan

- 5. General design characteristics for each Brandon Character District are described below. The design characteristics are descriptive as to the general nature of the vicinity and its surroundings and do not affect the Future Land Use or zoning of properties in effect at the time of adoption of the Brandon Community Plan. Any proposed changes to the zoning of property may proceed in accordance with the Land Development Code.
 - a. **Urban Center** -- This area contains the most intense land uses and includes regional shopping areas and the State Road 60 Overlay District. Commercial and mixed-use developments will be encouraged with varying building heights between 3-10 stories.

MM 22-0452

Staff Analysis of Goals, Objectives, and Policies:

The applicant is proposing a modification to PD 02-0139 to develop the remaining 8.7 acres of vacant land. The applicant is choosing to retain the current existing entitlements as Option 1, which currently allows for 389,000 sq ft of retail and/or Research Corporate Park uses and 90 hotel rooms. As per the current conditions, the non-residential square footage is allowed to be converted to additional hotel rooms and vice versa, at a conversion rate of 190 square feet to one hotel room. Option 2: is to develop 305 multi-family residential units and 15, 000 sq ft of Commercial Neighborhood uses. On the 8.7-acre site the maximum intensity that can be considered is 757,944 square feet (8.7 X 43,560 X 2.0FAR). The proposed square footage is well below the maximum that can be considered for the site and is therefore consistent with the intensity expected in the RMU-35 Future Land Use category.

The overall area contains a mix of uses. There are mainly commercial uses along Interstate-75 and multi-family residential and commercial along Estuary Lake Drive. The proposed modification would complement the surrounding land uses and is therefore consistent with Objective 16, Policy 16.1, Policy 16.2 and 16.3 of the Future Land Use Element (FLUE) of the Future of Hillsborough Comprehensive Plan for Unincorporated Hillsborough County. The proposed modification is also consistent with Objective 34 of the FLUE, which calls for urban level intensity and mixed-use developments along the Interstate-75 Corridor.

The intent of the Regional Mixed Use-35 Future Land Use category is to form a regional activity center which incorporates internal road systems, building clustering and mixing of uses, as well as be surrounded by other urban level plan categories and be located at high level transit lines. The modification request is consistent with the RMU-35 future land use category.

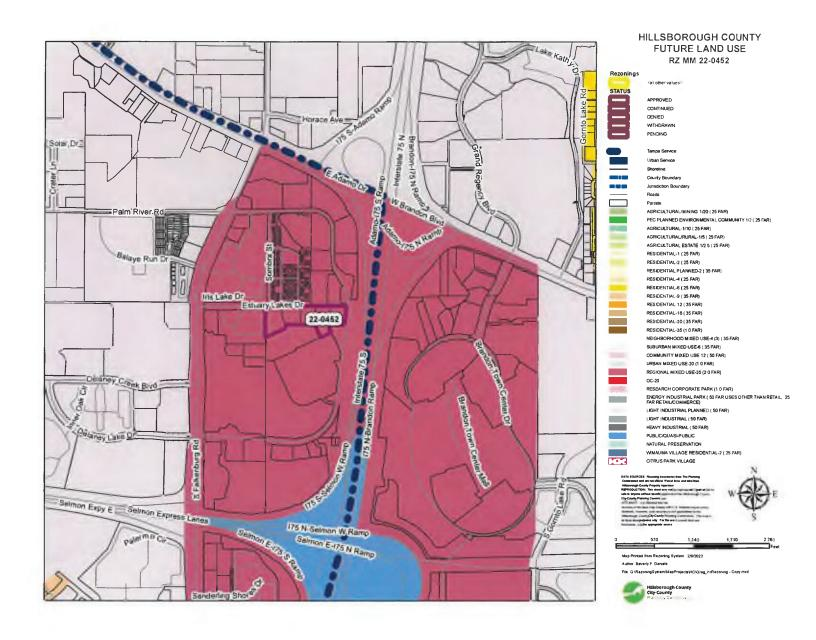
The site is within the limits of the Brandon Community Plan, specifically within the Urban Center district, which envisions this area as being developed with the most intense land uses and intended for regional shopping areas. The requested major modification supports the vision of the Brandon Community Plan.

Overall, the proposed rezoning would allow for a development that is consistent with the Goals, Objectives, and Policies of the *Future of Hillsborough Comprehensive Plan for Unincorporated Hillsborough County*, and that is compatible with the existing and planned development pattern found within the surrounding area.

Recommendation

Based upon the above considerations, Planning Commission staff finds the proposed modification **CONSISTENT** with the *Future of Hillsborough Comprehensive Plan for Unincorporated Hillsborough County*, subject to the conditions proposed by the Development Services Department.

MM 22-0452 4



Application No. MM 22-6432
Name: Kam, Corbett
Entered at Public Hearing: ZMM
Exhibit # 2 Date: 5 [11 222]

MM 22-0452

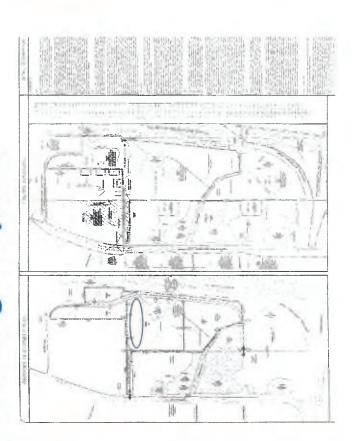
Applicant: Woodfield Acquisitions LLC

Representative: Kami Corbett, Esq.

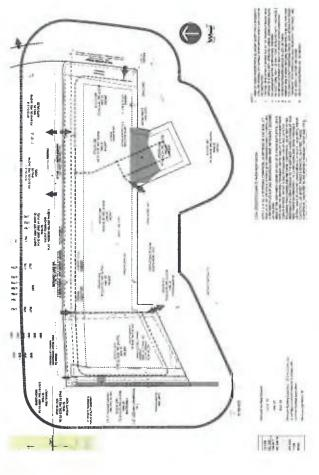
Surrounding Area



Rezoning Request



Option 1 - Retain Existing Entitlements



Option 2 - Add Multi-family Use& Retail Uses to POD C

- 305 Multi-family Units
 - 15,000 sf of retail

Key Staff Findings

- Planning Commission finds proposal COMPATIBLE AND CONSISTENT with Future of Hillsborough Comprehensive Plan
- Consistent with intent of RMU-35 category Mix of Urban Uses
- Consistent with Object 34 Urban Level Intensity
- Consistent the Brandon Community Plan Urban Center District
- PD proposed square footage well below maximums
- DSD Staff recommends <u>APPROVAL</u>, with conditions
- Option 2 Results in Reduction of 1,580 daily trips (-93 AM/-119 PM)
- Consistent with Goals, Objectives and Policies of the Comprehensive Plan
- Subject to Conditions Compatible with the Nearby Development Patterns

THANK YOU

Questions?





PARTY OF RECORD

NONE