**Rezoning Application:** RZ-STD 22-0702

**Zoning Hearing Master Date:** May 16, 2022 **BOCC Land Use Meeting Date:** July 26, 2022



**Development Services Department** 

#### 1.0 APPLICATION SUMMARY

Applicant: Jose R. and Pedro J Rodriguez

FLU Category: Residential-6 (R-6)

Service Area: Urban

Site Acreage: 4.61 MOL

Community Plan Area:

**Greater Palm River** 

Overlay: None



# **Introduction Summary:**

The existing zoning is Agricultural - Single-Family Conventional (ASC-1) which permits Single-Family Residential/Agricultural uses pursuant to the development standards in the table below. The proposed zoning is Commercial – Neighborhood Restricted (CN-R) which allows Neighborhood Commercial, Office and Personal Services uses pursuant to the development standards in the table below. However, the applicant has offered a restriction to limit the use of the parcel to only an outdoor and indoor venue/banquet/reception use facility. The applicant has also offered operating hour and screening restrictions.

Zoning:	Existing	Proposed
District(s)	ASC-1	CN-R
Typical General Use(s)	Single-Family Residential/Agricultural	Neighborhood Commercial, Office and Personal Services
Acreage	4.61 MOL	4.61 MOL
Density/Intensity	1 du/gross acre	0.20 F.A.R.
Mathematical Maximum*	4 units	40,162 sf

<sup>\*</sup>number represents a pre-development approximation

Development Standards	Existing	Proposed
District(s)	ASC-1	CN-R
Lot Size / Lot Width	43,560 sf / 150'	7,000 sf / 70′
Setbacks/Buffering and Screening	50' Front 50' Rear 15' Sides	30' Front Buffer Rear Buffer Sides
Height	50′	35′

APPLICATION NUMBER: RZ-STD 22-0702

ZHM HEARING DATE: May 16, 2022

BOCC LUM MEETING DATE: July 26, 2022 Case Reviewer: Planner Chris Grandlienard

**Planning Commission Recommendation:** 

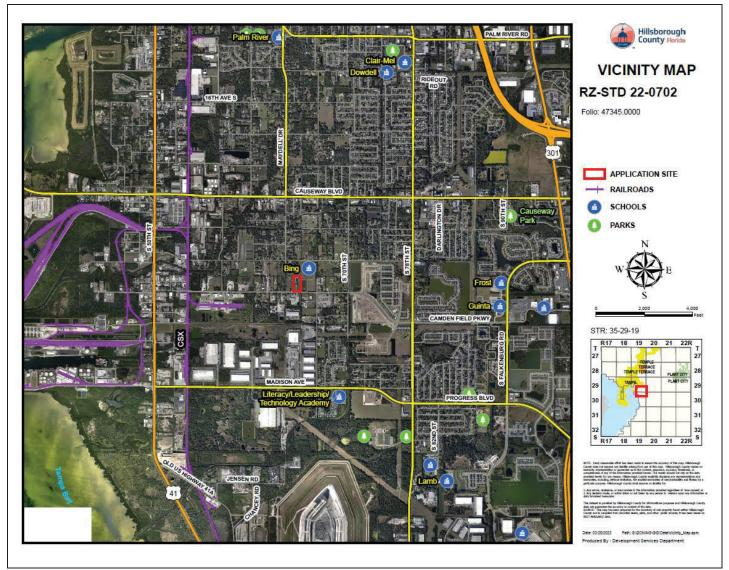
**Development Services Recommendation:** 

Inconsistent

Not Supportable

# 2.0 LAND USE MAP SET AND SUMMARY DATA

# 2.1 Vicinity Map

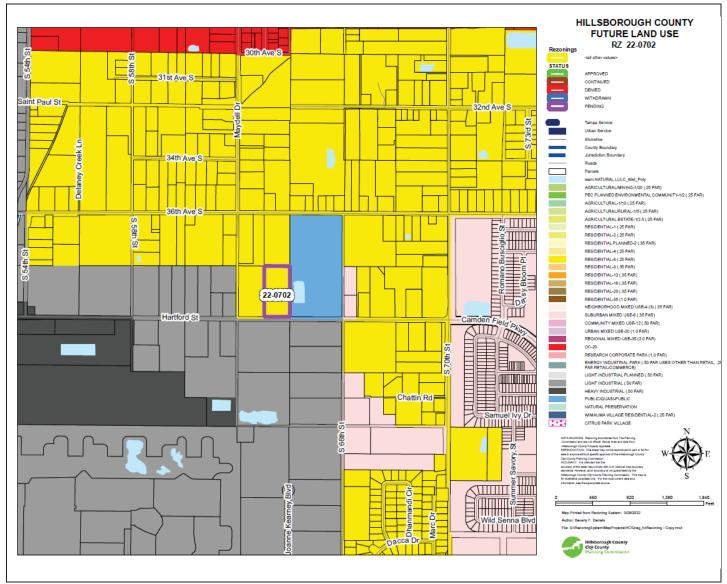


# **Context of Surrounding Area:**

The area consists of single-family residential, light industry commercial and institutional. The subject parcels are directly adjacent to residential zoned ASC-1 (Agricultural – Single-Family) to the north and west. To the east the parcel is adjacent to an elementary school zoned ASC-1. To the south across Hartford Street is a trucking business zoned M (Manufacturing).

# 2.0 LAND USE MAP SET AND SUMMARY DATA

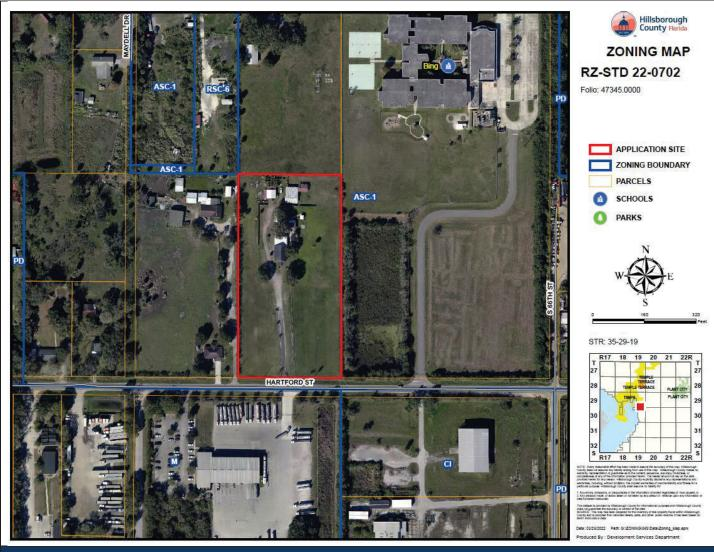
# 2.2 Future Land Use Map



Subject Site Future Land Use Category:	Residential-6 (R-6)
Maximum Density:	6.0 dwelling units per gross acre / 0.25 F.A.R.
Typical Uses:	Residential, suburban scale neighborhood commercial, office uses, multi- purpose projects and mixed-use development. Non-residential uses shall meet established locational criteria for specific land use.

# 2.0 LAND USE MAP SET AND SUMMARY DATA

# 2.3 Immediate Area Map



#### Adjacent Zonings and Uses **Maximum Density** Permitted by Zoning Allowable Use: **Existing Use:** Location: Zoning: District: Single-Family North ASC-1 1 du per ga Single-Family Residential Residential/Agricultural South 0.75 F.A.R. Μ Commercial Commercial Single-Family ASC-1 East 1 du per ga Elementary School Residential/Agricultural Single-Family ASC-1 Single-Family Residential West 1 du per ga Residential/Agricultural

APPLICATION NUMBER: RZ-STD 22-0702
ZHM HEARING DATE: May 16, 2022

# 3.0 TRANSPORTATION SUMMARY (FULL TRANSPORTATION REPORT IN SECTION 9 OF STAFF REPORT)

Adjoining Roadways (check if applicable)				
Road Name	Classification	<b>Current Conditions</b>	Select Future Improvements	
Hartford Street	County Collector - Urban	2 Lanes  ⊠ Substandard Road  □ Sufficient ROW Width	<ul><li>☐ Corridor Preservation Plan</li><li>☐ Site Access Improvements</li><li>☐ Substandard Road Improvements</li><li>☐ Other</li></ul>	

Project Trip Generation ☐ Not applicable for this request				
	Average Annual Daily Trips	A.M. Peak Hour Trips	P.M. Peak Hour Trips	
Existing	38	3	4	
Proposed	4,271	153	236	
Difference (+/-)	+4,233	+150	+232	

<sup>\*</sup>Trips reported are based on net new external trips unless otherwise noted.

Connectivity and Cross Access Not applicable for this request				
Project Boundary	Primary Access	Additional Connectivity/Access	Cross Access	Finding
North		Choose an item.	Choose an item.	Choose an item.
South		Choose an item.	Choose an item.	Choose an item.
East		Choose an item.	Choose an item.	Choose an item.
West		Choose an item.	Choose an item.	Choose an item.
Notes:				

<b>Design Exception/Administrative Variance</b> ⊠Not applicable for this request			
Road Name/Nature of Request Type Finding			
	Choose an item.	Choose an item.	
Choose an item. Choose an item.			
Notes:			

APPLICATION NUMBER: RZ-STD 22-0702

ZHM HEARING DATE: May 16, 2022

BOCC LUM MEETING DATE: July 26, 2022 Case Reviewer: Planner Chris Grandlienard

# 4.0 ADDITIONAL SITE INFORMATION & AGENCY COMMENTS SUMMARY

INFORMATION/REVIEWING AGENCY				
Environmental:	Comments Received	Objections	Conditions Requested	Additional Information/Comments
Environmental Protection Commission	⊠ Yes □ No	□ Yes ⊠ No	□ Yes ⊠ No	
Conservation & Environ. Lands Mgmt.	☐ Yes ⊠ No	☐ Yes ☑ No	☐ Yes ☐ No	
Check if Applicable:  Wetlands/Other Surface Waters  Use of Environmentally Sensitive Land Credit  Wellhead Protection Area  Surface Water Resource Protection Area	<ul> <li>□ Potable Water Wellfield Protection Area</li> <li>□ Significant Wildlife Habitat</li> <li>☑ Coastal High Hazard Area</li> <li>□ Urban/Suburban/Rural Scenic Corridor</li> <li>□ Adjacent to ELAPP property</li> <li>□ Other</li> </ul>			
Public Facilities:	Comments Received	Objections	Conditions Requested	Additional Information/Comments
Public Facilities:  Transportation  □ Design Exc./Adm. Variance Requested □ Off-site Improvements Provided ⊠ N/A		Objections  ☐ Yes ☑ No		
Transportation  ☐ Design Exc./Adm. Variance Requested	Received  × Yes	□ Yes	Requested  Yes No	
Transportation  ☐ Design Exc./Adm. Variance Requested ☐ Off-site Improvements Provided ☒ N/A  Service Area/ Water & Wastewater ☒ Urban ☒ City of Tampa	Received  ⊠ Yes  □ No	☐ Yes ⊠ No	Requested  ☐ Yes ☐ No ☑ N/A  ☐ Yes	
Transportation  □ Design Exc./Adm. Variance Requested □ Off-site Improvements Provided ⋈ N/A  Service Area/ Water & Wastewater ⋈ Urban ⋈ City of Tampa □ Rural □ City of Temple Terrace  Comprehensive Plan:  Planning Commission	Received	☐ Yes ☑ No ☐ Yes ☐ No	Requested  Yes No N/A  Yes No Conditions	Information/Comments  Additional
Transportation  □ Design Exc./Adm. Variance Requested □ Off-site Improvements Provided ⋈ N/A  Service Area/ Water & Wastewater ⋈ Urban ⋈ City of Tampa □ Rural □ City of Temple Terrace  Comprehensive Plan:  Planning Commission □ Meets Locational Criteria □ N/A	Received	☐ Yes ☑ No ☐ Yes ☐ No Findings ☑ Inconsistent	Requested  Yes No N/A  Yes No Conditions Requested	Information/Comments  Additional
Transportation  □ Design Exc./Adm. Variance Requested □ Off-site Improvements Provided ⋈ N/A  Service Area/ Water & Wastewater ⋈ Urban ⋈ City of Tampa □ Rural □ City of Temple Terrace  Comprehensive Plan:  Planning Commission	Received	☐ Yes ☑ No ☐ Yes ☐ No Findings	Requested  Yes No N/A  Yes No Conditions Requested	Information/Comments  Additional

APPLICATION NUMBER: RZ-STD 22-0702
ZHM HEARING DATE: May 16, 2022

BOCC LUM MEETING DATE: July 26, 2022 Case Reviewer: Planner Chris Grandlienard

#### **5.0 IMPLEMENTATION RECOMMENDATIONS**

# 5.1 Compatibility

The approximate 4.61-acre lot is located at 6400 Hartford Street. The parcel is in an area comprised of single-family residential, light industry commercial and institutional. The subject parcels are directly adjacent to residential zoned ASC-1 (Agricultural – Single-Family) to the north and west. To the east the parcel is adjacent to an elementary school zoned ASC-1. To the south across Hartford Street is a trucking business zoned M (Manufacturing).

The applicant has offered the following restrictions to mitigate compatibility issues/concerns: 1) The use is restricted to an outdoor and indoor venue/banquet/reception use facility. 2) Events on the property will only occur on Friday, Saturday and Sunday. Friday events would only occur after school hours. 3) The existing fence of which surrounds the entire property, must remain in place. 4) Events are between 4 PM and midnight, other than setting up the event and cleaning up the event. They also requested a waiver for Commercial Locational Criteria as outlined in Policy 22.8 of the Comprehensive Plan.

The subject property is designated Residential-6 (R-6) on the Future Land Use map. The Planning Commission found the proposed use inconsistent with the Comprehensive Plan noting the following: 1) The subject site does not meet Commercial Locational Criteria as per Objective 22 and Policy 22.2 of the Future Land Use Element. The applicant has requested a waiver, which is in the record. 2) The site is not located at a designated Commercial Node recognized by the community plan. 3) Planning Commission staff have compatibility concerns with the proposed use and the residential uses to the west. Staff also note that the site is adjacent to a school on the east side. Noise emanating from outdoor events are a concern.

Staff has concerns that the reception facility, even with the restrictions, would adversely impact the adjacent residential to the north and west of the parcel given that activities will be occurring on weekend nights. The facility appears to be inconsistent with the character of the area on the north side of Hartford Street.

Based on the above considerations, including the inconsistencies with the Hillsborough County Comprehensive Plan, staff finds the requested CN-R zoning district incompatible with the existing zoning and development pattern in the area.

#### 5.2 Recommendation

Not supportable.

As noted, the applicant has offered the following restrictions:

- 1) The use is restricted to an outdoor and indoor venue/banquet/reception use facility
- 2) Events on the property will only occur on Friday, Saturday and Sunday. Friday events would only occur after school hours.
- 3) The existing fence of which surrounds the entire property, must remain in place.
- 4) Events are between 4 PM and midnight, other than setting up the event and cleaning up the event.

APPLICATION NUMBER: RZ-STD 22-0702
ZHM HEARING DATE: May 16, 2022

BOCC LUM MEETING DATE: July 26, 2022 Case Reviewer: Planner Chris Grandlienard

**Zoning Administrator Sign Off:** 

ป์. Brian Grady Thu Jul 14 2022 13:34:53

# SITE, SUBDIVISION AND BUILDING CONSTRUCTION IN ACCORDANCE WITH HILLSBOROUGH COUNTY SITE DEVELOPMENT PLAN & BUILDING REVIEW AND APPROVAL.

Approval of this re-zoning petition by Hillsborough County does not constitute a guarantee that the project will receive approvals/permits necessary for site development as proposed will be issued, nor does it imply that other required permits needed for site development or building construction are being waived or otherwise approved. The project will be required to comply with the Site Development Plan Review approval process in addition to obtain all necessary building permits for on-site structures.

APPLICATION NUMBER: RZ-STD 22-0702

ZHM HEARING DATE: May 16, 2022

BOCC LUM MEETING DATE: July 26, 2022 Case Reviewer: Planner Chris Grandlienard

## 6.0 FULL TRANSPORATION REPORT (see following pages)

# AGENCY REVIEW COMMENT SHEET

TO: Zoning Technician, Development Services Department REVIEWER: Alex Steady, Senior Planner PLANNING AREA/SECTOR: Greater Palm River/ Central		DATE: 05/03/2022 AGENCY/DEPT: Transportation PETITION NO.: STD 22-0702
	This agency has no comments.	
X	This agency has no objection.	
	This agency objects for the reasons set forth below.	

#### REPORT SUMMARY AND CONCLUSIONS

- The proposed rezoning would result in an increase of trips potentially generated by development
  of the subject site by 4,233 average daily trips, 150 trips in the a.m. peak hour, and 232 trips in
  the p.m. peak hour.
- As this is a Euclidean zoning request, access will be reviewed at the time of plat/site/construction
  plan review for consistency with applicable rules and regulations within the Hillsborough County
  Land Development Code and Transportation Technical Manual.
- Transportation Review Section staff has no objection to the proposed rezoning.

# PROJECT SUMMARY AND ANALYSIS

The applicant is requesting to rezone a +/- 4.6-acre parcel from Agricultural, Single Family Conventional (ASC-1) to Commercial Neighborhood (CN). The site is located on +/- 1.1 miles east of the intersection of Hartford Street and S 50th Street. The Future Land Use designation of the site is Residential-6 (RES-6).

# Trip Generation Analysis

In accordance with the Development Review Procedures Manual (DRPM), no transportation analysis was required to process the proposed rezoning. Staff has prepared a comparison of the trips potentially generated under the existing and proposed zoning designations, utilizing a generalized worst-case scenario. Data presented below is based on the Institute of Transportation Engineer's <u>Trip Generation Manual</u>, 10<sup>th</sup> Edition.

Approved Zoning:

-	ipproved Zolling.			
Zoning, Land Use/Size	24 Hour Two- Way Volume	Total Peak Hour Trips		
		way volume	AM	PM
	ASC-1, 4 Single Family Detached Dwelling Units (ITE Code 210)	38	3	4

Proposed Zoning:

1 toposed Zoning.			
Zoning, Land Use/Size	24 Hour Two-	Total Peak Hour Trips	
	Way Volume	AM	PM
CN, 40,000 sf Supermarket (ITE Code 850)	4,271	153	370
Less Internal Capture:	Not Available	0	0
Passerby Trips:	Not Available	0	134
Net External Trips:	4,271	153	236

APPLICATION NUMBER:	RZ-STD 22-0702	
ZHM HEARING DATE:	May 16, 2022	
BOCC LUM MEETING DATE:	July 26, 2022	Case Reviewer: Planner Chris Grandlienard

Trip Generation Difference:

Zoning, Land Use/Size	24 Hour Two- Way Volume	Total Peak Hour Trips		
	way volume	AM	PM	
Difference	+4,233	+150	+232	

The proposed rezoning would result in an increase of trips potentially generated by development of the subject site by 4,233 average daily trips, 150 trips in the a.m. peak hour, and 232 trips in the p.m. peak hour.

# TRANSPORTATION INFRASTRUCTURE SERVING THE SITE

The site has frontage on Hartford Street. Hartford Street is a 2-lane, undivided, substandard, Hillsborough County maintained, collector roadway with +/- 10-foot travel lanes. Hartford Street lies within +/- 83 feet of Right of Way in the vicinity of the project. Hartford Street does not have sidewalks, bike lanes or curb and gutter on either side within the vicinity of the project.

#### SITE ACCESS

It is anticipated that the site will have access to Hartford Street. As this is a Euclidean zoning request, access will be reviewed at the time of plat/site/construction plan review for consistency with applicable rules and regulations within the Hillsborough County Land Development Code and Transportation Technical Manual.

# ROADWAY LEVEL OF SERVICE

Hartford Street was not included in the 2020 Hillsborough County Level of Service Report.

# **COUNTY OF HILLSBOROUGH**

# RECOMMENDATION OF THE LAND USE HEARING OFFICER

**APPLICATION NUMBER:** RZ STD 22-0702 DATE OF HEARING: May 16, 2022 Jose R. and Pedro J. **APPLICANT:** Rodriguez The request is to rezone a **PETITION REQUEST:** parcel of land from ASC-1 to CN-Restricted LOCATION: 6400 Hartford Street **SIZE OF PROPERTY:** 4.61 acres m.o.l. **EXISTING ZONING DISTRICT:** ASC-1 **FUTURE LAND USE CATEGORY:** RES-6 **SERVICE AREA:** Urban

**COMMUNITY PLANNING AREA:** 

Greater Palm River

#### **DEVELOPMENT REVIEW STAFF REPORT\***

\*Please note that formatting issues prevented the entire staff report from being included in the Hearing Master's Recommendation. Please refer to the Hillsborough County Development Services Department website for the complete staff report.

#### 1.0 APPLICATION SUMMARY

Applicant: Jose R. and Pedro J Rodriguez

FLU Category: Residential-6 (R-6)

Service Area: Urban

Site Acreage: 4.61 MOL

Community Plan Area: Greater Palm River

Overlay: None

# Introduction Summary:

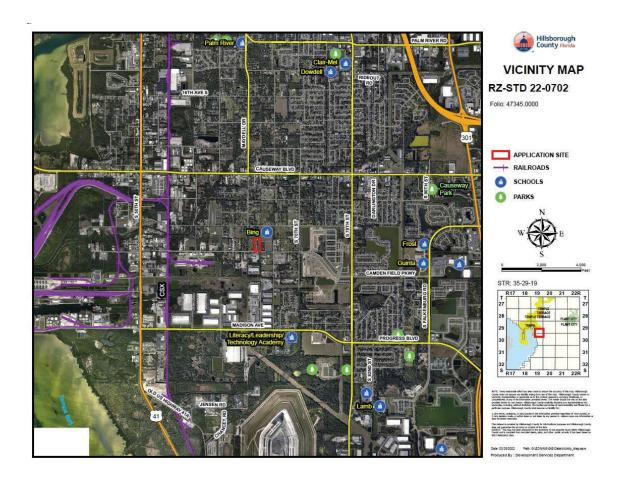
The existing zoning is Agricultural - Single-Family Conventional (ASC-1) which permits Single-Family Residential/Agricultural uses pursuant to the development standards in the table below. The proposed zoning is Commercial – Neighborhood Restricted (CN-R) which allows Neighborhood Commercial, Office and Personal Services uses pursuant to the development standards in the table below.

Zoning: Existing Proposed				
District(s)	ASC-1	CN-R		
	, ,	Neighborhood Commercial, Office and Personal Services		
Acreage	4.61 MOL	4.61 MOL		
Density/Intensity	1 du/gross acre	0.20 F.A.R.		
Mathematical Maximum*	4 units	40,162 sf		

<sup>\*</sup>number represents a pre-development approximation

Development Standards Existing Proposed				
District(s)	ASC-1		CN-R	
Lot Size / Lot Width	43,560 sf	/ 150'	7,000 sf / 70°	
Setbacks/Buffering and Screening			30' Front Buffer Rear Buffer Sides	
Height			35'	
		Development Services Recommendation:		
Inconsistent	Not Sup		ble	

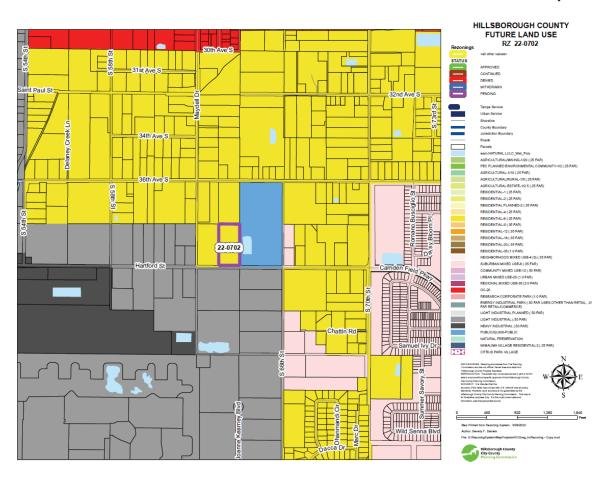
# 2.0 LAND USE MAP SET AND SUMMARY DATA 2.1 Vicinity Map



# **Context of Surrounding Area:**

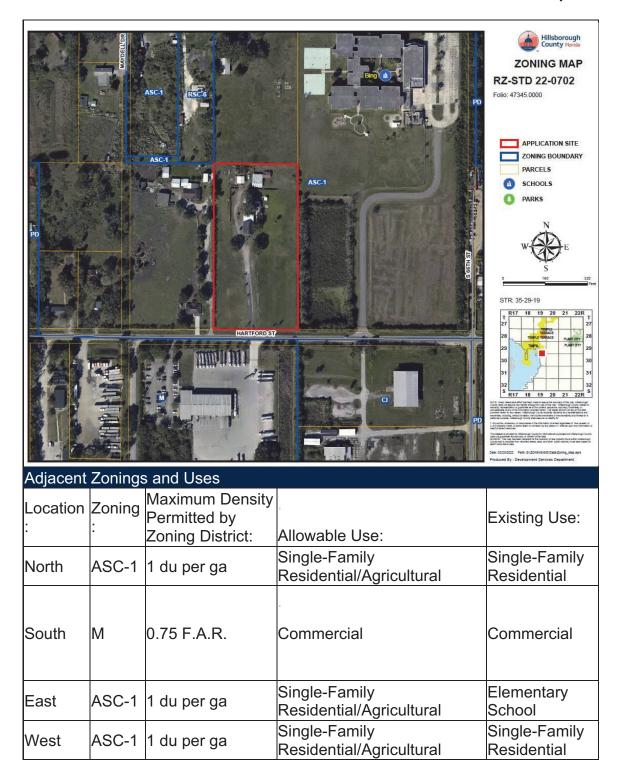
The area consists of single-family residential, light industry commercial and institutional. The subject parcels are directly adjacent to residential zoned ASC-1 (Agricultural – Single-Family) to the north and west. To the east the parcel is adjacent to an elementary school zoned ASC-1. To the south across Hartford Street is a trucking business zoned M (Manufacturing).

# 2.0 LAND USE MAP SET AND SUMMARY DATA 2.2 Future Land Use Map



Subject Site Future Land Use Category:	Residential-6 (R-6)
Maximum Density:	6.0 dwelling units per gross acre / 0.25 F.A.R.
Typical Uses:	Residential, suburban scale neighborhood commercial, office uses, multi- purpose projects and mixed-use development. Non-residential uses shall meet established locational criteria for specific land use.

# 2.0 LAND USE MAP SET AND SUMMARY DATA 2.3 Immediate Area Map



#### 3.0 TRANSPORTATION SUMMARY (FULL TRANSPORTATION REPORT IN SECTION 9 OF STAFF REPORT) Adjoining Roadways (check if applicable) Road Select Future Classification **Current Conditions** Name Improvements ☐ Corridor Preservation Plan 2 Lanes County Collector -☐ Site Access Hartford ⊠Substandard Road Street Urban Improvements □Sufficient ROW Width ☐ Substandard Road Improvements □ Other

Project Trip C	Project Trip Generation □Not applicable for this request				
	Average Annual Daily Trips	A.M. Peak Hour Trips	P.M. Peak Hour Trips		
Existing	38	3	4		
Proposed	4,271	153	236		
Difference (+/-)	+4,233	+150	+232		

<sup>\*</sup>Trips reported are based on net new external trips unless otherwise noted.

Connectivity and Cross Access ⊠Not applicable for this request					
Project Boundary	Primary Access	Additional Connectivity/Access	Cross Access	Finding	
North		Choose an item.	Choose an item.	Choose an item.	
South	-	Choose an item.	Choose an item.	Choose an item.	
East		Choose an item.	Choose an item.	Choose an item.	
West	-	Choose an item.	Choose an item.	Choose an item.	

Notes:								
Design Exception/Admini	strative Va	aria	<b>nce</b> ⊠Not ap	oplic	able for	this reque	est	
Road Name/Nature of Red	quest	Ту	pe		Finding	ı		
		Ch	oose an iten	٦.	Choose	an item.		
		Ch	oose an item	٦.	Choose	an item.		
Notes:								
4.0 ADDITIONAL SITE INF	ORMATIC	N 8	& AGENCY (	COM	MENTS	SUMMA	RY	
INFORMATION/REVIEWIN AGENCY	IG							
	Commo			Cor	aditi a na	A alditi a m	al.	
Environmental:	Comme Receive		Objections			Addition Informat		omments
Environmental Protection Commission	⊠ Yes □ No	]	□ Yes ⊠No	□ Y				
Conservation & Environ. Lands Mgmt.	□ Yes ⊠No		□ Yes ⊠No	□ Y				
Check if Applicable: ☐ Wetlands/Other Surface	Waters					I		
☐ Use of Environmentally S	Sensitive La	and	Credit					
□ Potable Water Wellfield F ⊠ Coastal High Hazard Are □ Urban/Suburban/Rural S	a							

□ Other

□ Wellhead Protection Area				
☐ Surface Water Resource P	rotection Are	ea		
Public Facilities:	Comments Received	Objections	Conditions Requested	Additional Information/Comments
Transportation				
□ Design Exc./Adm. Variance Requested □ Off- site Improvements Provided ⊠N/A	⊠ Yes □No	□ Yes ⊠No	□ Yes □ No ⊠N/A	
Service Area/ Water & Wastewater				
⊠Urban ⊠ City of Tampa □Rural □ City of Temple Terrace	□ Yes □No	□ Yes □No	□ Yes □No	
Comprehensive Plan:	Comments Received	Findings	Conditions Requested	Additional Information/Comments
	⊠ Yes □ No	⊠ Inconsistent □ Consistent	□ Yes ⊠No	

 $\square \mathsf{Density} \; \mathsf{Bonus} \; \mathsf{Requested} \; \boxtimes \mathsf{Consistent} \; \boxtimes \mathsf{Inconsistent}$ 

#### 5.0 IMPLEMENTATION RECOMMENDATIONS

# 5.1 Compatibility

The approximate 4.61-acre lot is located at 6400 Hartford Street. The parcel is in an area comprised of single-family residential, light industry commercial and institutional. The subject parcels are directly adjacent to residential zoned ASC-1 (Agricultural – Single-Family) to the north and west. To the east the parcel is adjacent to an elementary school zoned ASC-1. To the south across Hartford Street is a trucking business zoned M (Manufacturing).

The applicant has offered the following restrictions to mitigate compatibility issues/concerns: 1) The use is restricted to an outdoor and indoor venue/banquet/reception use facility. 2) Events on the property will only occur on Friday, Saturday and Sunday. Friday events would only occur after school hours. 3) The existing fence of which surrounds the entire property, must remain in place. 4) Events are between 4 PM and midnight, other than setting up the event and cleaning up the event. They also requested a waiver for Commercial Locational Criteria as outlined in Policy 22.8 of the Comprehensive Plan.

The subject property is designated Residential-6 (R-6) on the Future Land Use map. The Planning Commission found the proposed use inconsistent with the Comprehensive Plan noting the following: 1) The subject site does not meet Commercial Locational Criteria as per Objective 22 and Policy 22.2 of the Future Land Use Element. The applicant has requested a waiver, which is in the record. 2) The site is not located at a designated Commercial Node recognized by the community plan. 3) Planning Commission staff have compatibility concerns with the proposed use and the residential uses to the west. Staff also note that the site is adjacent to a school on the east side. Noise emanating from outdoor events are a concern.

Staff has concerns that the reception facility, even with the restrictions, would adversely impact the adjacent residential to the north and west of the parcel given that activities will be occurring on weekend nights. The facility appears to be inconsistent with the character of the area on the north side of Hartford Street.

Based on the above considerations, including the inconsistencies with the Hillsborough County Comprehensive Plan, staff finds the requested CN-R zoning district incompatible with the existing zoning and development pattern in the area.

#### 5.2 Recommendation

Not supportable.

#### SUMMARY OF HEARING

THIS CAUSE came on for hearing before the Hillsborough County Land Use Hearing Officer on May 16, 2022. Mr. Brian Grady of the Hillsborough County Development Services Department introduced the petition.

Mr. Todd Pressman 200 2<sup>nd</sup> Avenue South # 451 St. Petersburg testified on behalf of the applicant. Mr. Pressman showed a PowerPoint presentation to describe the requested rezoning from ASC-1 to CN-Restricted. The property is located in the Greater Palm River Community Planning Area at 6400 Hartford Street. There is a school in the area and some very heavy industrial type uses that include Bulk Express, Premier Trailer Leasing, Eagle Transport Corporation and S&S Freight. Mr. Pressman showed a zoning map to discuss the large amount of Manufacturing zoning across the street. He added that there is some CI and M further down the street on Hartford. The Future Land Use category of that area is Light Industrial with some SMU-6 in the immediate vicinity. The property is 4.61 acres in size and the applicant has proposed a number of Restrictions in response to concerns raised by the staff. The first Restriction limits the use to an outdoor and indoor venue/banquet/reception use. Mr. Pressman introduced Ms. Soto who is the operator of the family business. He added that the family works in different capacities at the business. The events are proposed to be Restricted to occur on Friday, Saturday and Sunday. The Friday events will only be after school hours. The third Restrictions requires the existing fence which surrounds the property to remain in place. The fourth Restriction limits the event hours to between 4:00pm to midnight other than the setting up of the event and the cleaning after the event. Mr. Pressman testified that the main access to the site is on Hartford. The school access is on Hartford but far away from the subject property. The school is oriented away from the subject parcel to 36<sup>th</sup> Avenue South. He showed an aerial photo from the US Fish and Wildlife map series to discuss an existing wetland adjacent to the subject property. The wetland provides a significant buffer to the school grounds. He showed a graphic to identify the location of people that support the rezoning to the north and to the west. A letter of support was filed into the record. A waiver of commercial locational criteria has been filed. Mr. Pressman stated that the staff's main concern was compatibility with the existing residential land uses. He concluded his presentation by asking Ms. Soto to testify and show photos of the property.

Hearing Master Finch asked Mr. Pressman if the use was existing. Mr. Pressman replied yes and stated that it has existed for a number of years. He added that as the Sotos interfaced with the County to obtain permits, Code Enforcement made them aware that the use was not permitted in the existing zoning district. Mr. Pressman stated that he checked the status of the Code Enforcement case the day of the hearing and it showed compliance.

Mr. Pressman showed pictures of the subject property.

Hearing Master Finch asked Mr. Pressman if there was an existing home on-site. Mr. Pressman replied that the structure on-site is a simple clubhouse.

Ms. Juana Soto 4103 North Habana Avenue testified as the owner of the property and operator of the business. She stated that her family has owned the property for 45 years and had family events on-site. She explained that in the last several years, they have been doing small events not knowing about the zoning issue. The rezoning request is to resolve the zoning issue. Ms. Soto added that her parents are retired and it is a source of income for them.

Hearing Master Finch asked Ms. Soto if the clubhouse was the only structure onsite. Ms. Soto replied yes and added that there is a bathroom and a barbeque pit area.

Hearing Master Finch asked Ms. Soto if anyone lives on the property. Ms. Soto replied no.

Mr. Pressman continued with the applicant's presentation by stating that the business has been operating for a number of years with no complaints. The nearby school sent a couple of emails asking about the rezoning and they did not seem to have any difficulties.

Hearing Master Finch asked Mr. Pressman how Code Enforcement became aware of the zoning issue. Mr. Pressman replied that Code Enforcement became aware when Ms. Soto was in the process of obtaining permits.

Mr. Chris Grandlienard, Development Services staff, testified regarding the County's staff report. Mr. Grandlienard stated that the request is to rezone the property from the Agricultural Single Family Conventional to Commercial Neighborhood-Restricted (CN-R). He added that the property is 4.61 acres and located in the Greater Palm River Community Planning Area. Mr. Grandlienard described the surrounding zoning and land use pattern. ASC-1 zoning is to the immediate north, east and west. Across the street is zoned Manufacturing with a trucking company located on that property. He described the proposed Restrictions. The applicant has requested a waiver to commercial locational criteria. The Planning Commission found the request inconsistent with the Comprehensive Plan and does not support the waiver. Staff has concerns with the compatibility of the use and the noise emanating from it given the residential and school to the west and east. Mr. Grandlienard concluded his presentation by stating that the facility is inconsistent with the character of the area on the north side of Hartford and staff finds the request not supportable.

Hearing Master Finch asked Mr. Grandlienard if it was ever discussed with the applicant to rezone to Planned Development. Mr. Grandlienard no, that it was not discussed.

Ms. Karla Llanos, Planning Commission staff testified regarding the Planning Commission staff report. Ms. Llanos stated that the subject property is within the Residential-6 Land Use classification and the Urban Service Area and Greater Palm River Community Planning Area. She stated that the property is located in the Coastal High Hazard Area and described the surrounding land uses and proposed Restrictions. The applicant has requested a waiver of commercial locational criteria as the property is not located at a designated community node. The Planning Commission does not support the waiver and has advised the Board not to grant the waiver. Ms. Llanos testified that Objective 16 and accompanying Policies 16.1, 16.2, and 16.3 require the protection of established neighborhoods and compatibility with the surrounding development pattern. The applicant has not addressed how the proposed use helps protect the established neighborhood including the mitigation of noise. Ms. Llanos testified that the Planning Commission finds the proposed rezoning not compatible with the existing development pattern in the area and is inconsistent with the Future of Hillsborough Comprehensive Plan.

Hearing Master Finch asked Ms. Llanos what was the qualifying intersection in terms of locational criteria. Ms. Llanos replied with the standard for measuring locational criteria and the identifying the map of roads that qualify. Hearing Master Finch stated that she would come back to Ms. Llanos later in the hearing to obtain the answer.

Hearing Master Finch asked for members of the audience in support of the application. None replied.

Hearing Master Finch asked for members of the audience in opposition to the application.

Ms. Thelma Fernandez 6610 36<sup>th</sup> Avenue South testified in opposition. Ms. Fernandez stated that she lives west of the school. She stated that the police are called every weekend because of the noise from the facility. The noise ordinance requires that it should be turned off at 10pm. Ms. Fernandez described another wedding facility that is located north on 70<sup>th</sup> Street that she never hears. She described the subject facility as disregarding everybody in the neighborhood and the music is heard at 2:00, 3:00 and 4:00am. She stated that she had a hospice nurse in her house on March 30<sup>th</sup> who called the police because her Mother-in Law could not even sit in her bed. The noise rattles the cabinets and one cannot sleep. Ms. Fernandez named other residents in the neighborhood that are against the rezoning. She added that the subject property is wet and they have to call tow trucks to get the cars off-site. Ms. Fernandez concluded her comments by stating that the use conflicts with the residential neighborhood.

Mr. W.L. Sexton Cook Jr. 6210 36<sup>th</sup> Avenue testified in opposition. Mr. Cook stated that the parties start at 2:00pm and never shut down at midnight unless a

deputy sheriff is called. He stated that he has to sleep because of the noise from the music. Mr. Cook testified that he would be fine with a request to build homes but opposes the request.

Ms. Llanos of the Planning Commission testified that the nearest qualifying intersection is over 10,000 feet away from the subject property.

County staff did not have additional comments.

Mr. Pressman testified during the rebuttal period that the Planning Commission makes a point that the request is not compatible with the north side of Hartford Street. He pointed to the area which is designated Light Industrial including a portion on the north side of Hartford. The school is an intensive use which hundreds of kids coming and going twice per day. Mr. Pressman stated that the request addresses the use for the abutting neighbors. He stated that he checked Code Enforcement the day of the hearing and the property is in compliance. He added that he checked the Sheriff's Office data for the property and did not see any complaints.

Ms. Soto testified during the rebuttal period that her father personally supervises the events and the music is turned off at midnight. She added that her family does the cleaning and turns off the music at 11pm. No beer trucks are brought in and they do not sell liquor.

Mr. Pressman concluded his rebuttal by stating that the people that spoke in opposition live on the other side of the school and that the abutting neighbors are in support.

The hearing was then concluded.

## **EVIDENCE SUBMITTED**

Mr. Pressman submitted a copy of his PowerPoint presentation and photos of the subject property, into the record.

#### **PREFACE**

All matters that precede the Summary of Hearing section of this Decision are hereby incorporated into and shall constitute a part of the ensuing Findings of Fact and Conclusions of Law.

#### FINDINGS OF FACT

- 1. The subject property is 4.61 acres in size and is currently zoned Agricultural Single-Family Conventional-1 (ASC-1) and is designated Residential-6 (RES-6) by the Comprehensive Plan. The property is located within the Urban Service Area and the Greater Palm River Community Planning Area.
- 2. The applicant is requesting a rezoning to the Commercial Neighborhood-Restricted (CN-R) zoning district. The applicant proposes the following Restrictions:
  - 1) The use is restricted to an outdoor and indoor venue/banquet/reception use facility.
  - 2) Events on the property will only occur on Friday, Saturday and Sunday. Friday events would only occur after school hours.
  - 3) The existing fence of which surrounds the entire property must remain in place.
  - 4) Events are between 4pm and Midnight, other than setting up the event and cleaning up the event.
- 3. The property owner testified that the indoor/outdoor party event facility has been in operation for several years. Code Enforcement cited the subject property for conducting a land use that is not permitted in the existing ASC-1 zoning district.
- 4. The subject property is developed with a clubhouse structure and outdoor pole barn structure where the banquet/reception events are conducted.
- 5. The Planning Commission staff testified that the property is located in the Coastal High Hazard Area. The applicant has requested a waiver of commercial locational criteria as the property is located approximately 10,000 feet away from a designated community node. The Planning Commission does not support the waiver as the applicant has not addressed how the proposed use helps protect the established neighborhood including the mitigation of noise. The Planning Commission found the proposed rezoning not compatible with the existing development pattern in the area and is inconsistent with the Future of Hillsborough Comprehensive Plan.
- 6. The Development Services staff also does not support the rezoning as the facility would adversely impact the adjacent residential to the north and west and the facility is inconsistent with the character of the area on the north side of Hartford Street.

- 7. Two letters of support were filed into the record prior to the Zoning Hearing Master hearing. The letters were signed by the adjacent property owner to the north and a resident of a property on 36<sup>th</sup> Street northwest of the subject property.
- 8. Two neighbors spoke in opposition at the Zoning Hearing Master hearing. The neighbors live on 36<sup>th</sup> Street and testified that the noise generated by the parties/events conducted on the subject property keeps them awake in the middle of the night. Testimony also included reports of the police being called to the facility many weekends due to noise complaints.

The property owner responded to the testimony in opposition by stating that the family is on-site at the conclusion of the parties/events to ensure that the music is turned off at midnight.

- 9. The surrounding area is developed with large lot agricultural/residential land uses to the north and west, an elementary school to the east with access to Hartford Street adjacent to the subject facility and industrial uses to the south and across the street.
- 10. The proposed Restrictions do not address the noise generated by the parties/events at the facility but rather only limit the start and stop times of the events.
- 11. The Planning Commission testified that the site does not meet commercial locational criteria as the property is approximately 10,000 feet from the nearest qualifying intersection.
- 12. The request for the CN-R zoning district on the subject property is inappropriate given the existing agricultural, residential and institutional uses surrounding the subject property. The request is inconsistent with the Land Development Code and the Comprehensive Plan.

# FINDINGS OF COMPLIANCE/NON-COMPLIANCE WITH THE HILLSBOROUGH COUNTY COMPREHENSIVE PLAN

The rezoning request is in compliance with and does further the intent of the Goals, Objectives and the Policies of the Future of Hillsborough Comprehensive Plan.

# **CONCLUSIONS OF LAW**

Based on the Findings of Fact cited above, there is not substantial competent evidence to demonstrate that the requested rezoning is in conformance with the

applicable requirements of the Land Development Code and with applicable zoning and established principles of zoning law.

# SUMMARY

The applicant is requesting a rezoning to the CN-R zoning district. The property is 4.61 acres in size and is currently zoned ASC-1 and designated RES-6 by the Comprehensive Plan. The property is located in the Urban Service Area and the Greater Palm River Community Planning Area.

The applicant is requesting a rezoning to the Commercial Neighborhood-Restricted (CN-R) zoning district. The applicant proposes the following Restrictions:

- 1. The use is restricted to an outdoor and indoor venue/banquet/reception use facility.
- 2. Events on the property will only occur on Friday, Saturday and Sunday. Friday events would only occur after school hours.
- 3. The existing fence of which surrounds the entire property must remain in place.
- 4. Events are between 4pm and Midnight, other than setting up the event and cleaning up the event.

The property owner testified that the indoor/outdoor party event facility has been in operation for several years. Code Enforcement cited the subject property for conducting a land use that is not permitted in the existing ASC-1 zoning district.

The Planning Commission staff testified that the property is located in the Coastal High Hazard Area. The applicant has requested a waiver of commercial locational criteria as the property is located approximately 10,000 feet away from a designated community node. The Planning Commission does not support the waiver as the applicant has not addressed how the proposed use helps protect the established neighborhood including the mitigation of noise. The Planning Commission found the proposed rezoning not compatible with the existing development pattern in the area and is inconsistent with the Future of Hillsborough Comprehensive Plan.

The Development Services staff also does not support the rezoning as the facility would adversely impact the adjacent residential to the north and west and the facility is inconsistent with the character of the area on the north side of Hartford Street.

Two letters of support were filed into the record prior to the Zoning Hearing Master hearing. The letters were signed by the adjacent property owner to the north and a resident of a property on 36<sup>th</sup> Street northwest of the subject property.

Two neighbors spoke in opposition at the Zoning Hearing Master hearing. The neighbors live on 36<sup>th</sup> Street and testified that the noise generated by the parties/events conducted on the subject property keeps them awake in the middle of the night. Testimony also included reports of the police being called to the facility many weekends due to noise complaints. The property owner responded to the testimony in opposition by stating that the family is on-site at the conclusion of the parties/events to ensure that the music is turned off at midnight.

The proposed Restrictions do not address the noise generated by the parties/events at the facility but rather only limit the start and stop times of the events. The request for the CN-R zoning district on the subject property is inappropriate given the existing agricultural, residential and institutional uses surrounding the subject property. The request is inconsistent with the Land Development Code and the Comprehensive Plan.

# RECOMMENDATION

Based on the foregoing, this recommendation is for **DENIAL** of the CN-R rezoning request as indicated by the Findings of Fact and Conclusions of Law stated above.

June 7, 2022

Susan M. Finch, AICP Land Use Hearing Officer

Sum M. Fine

**Date** 



Unincorporated Hillsborough County Rezoning		
Hearing Date: May 16, 2022  Report Prepared: May 4, 2022	Petition: RZ 22-0702 6400 Hartford Street North side of Hartford Street, west of 66 <sup>th</sup> Street.	
Summary Data:		
Comprehensive Plan Finding:	INCONSISTENT	
Adopted Future Land Use:	Residential-6 (6 du/ga; 0.25 FAR)	
Service Area:	Urban	
Community Plan:	Greater Palm River	
Requested Zoning:	Agricultural Single-Family Conventional-1 (ASC-1) to Commercial Neighborhood-Restricted (CN-R) to permit an indoor and outdoor venue/banquet/reception use facility	
Parcel Size (Approx.):	4.66 +/- acres (200, 376 sq. ft.)	
Street Functional Classification:	Hartford Street – County Collector 66 <sup>th</sup> Street – Local Road	
Locational Criteria:	Does not meet; waiver request submitted	
Evacuation Zone:	Evacuation Zone A	



Plan Hillsborough planhillsborough.org planner@plancom.org 813 - 272 - 5940 601 E Kennedy Blvd 18<sup>th</sup> floor Tampa, FL, 33602

# **Context**

- The approximately 4.66 +/- acre subject property is located on the north side of Hartford Street and west of 66<sup>th</sup> Street. The subject property is in the Urban Service Area and is within the limits of Greater Palm River Area Community Plan. The subject site is in the Coastal High Hazard Area.
- The subject site's Future Land Use designation is Residential-6 (RES-6). Typical allowable uses in the RES-6 Future Land Use category include residential, suburban scale neighborhood commercial, office uses, multi-purpose projects and mixed use development. Non-residential uses shall meet established locational criteria for specific land use. RES-6 is located to the north of the site. To the west and south is Light Industrial (LI). To the east is Public/Quasi Public (P/QP)
- The subject property is zoned Agricultural Single-Family Conventional-1 (ASC-1). ASC-1 is located to the, north, east and west of the site. To the south is Manufacturing (M). Commercial Intensive (CI) zoning districts are located further west of the site and also to the southeast of the subject site.
- According to the property appraiser the site is currently a Club/Lodge/Union Hall. To the east
  is Bing Elementary School and to the north and west are single-family residential dwellings.
  To the south is a trucking company operation.
- The applicant is requesting to rezone the property from ASC-1 to CN-R to permit an outdoor and indoor venue/banquet/reception use facility.

# **Compliance with Comprehensive Plan:**

The following Goals, Objectives, and Policies apply to this rezoning request and are used as a basis for an inconsistency finding.

#### **FUTURE LAND USE ELEMENT**

#### **Urban Service Area (USA)**

**Objective 1:** Hillsborough County shall pro-actively direct new growth into the urban service area with the goal that at least 80% of all population growth will occur within the USA during the planning horizon of this Plan. Within the Urban Service Area, Hillsborough County will not impede agriculture. Building permit activity and other similar measures will be used to evaluate this objective.

**Policy 1.4:** Compatibility is defined as the characteristics of different uses or activities or design which allow them to be located near or adjacent to each other in harmony. Some elements affecting compatibility include the following: height, scale, mass and bulk of structures, pedestrian or vehicular traffic, circulation, access and parking impacts, landscaping, lighting, noise, odor and architecture. Compatibility does not mean "the same as." Rather, it refers to the sensitivity of development proposals in maintaining the character of existing development.

# Relationship to Land Development Regulations

**Objective 9:** All existing and future land development regulations shall be made consistent with the Comprehensive Plan, and all development approvals shall be consistent with those

development regulations as per the timeframe provided for within Chapter 163, Florida Statutes. Whenever feasible and consistent with Comprehensive Plan policies, land development regulations shall be designed to provide flexible, alternative solutions to problems.

**Policy 9.1:** Each land use plan category shall have a set of zoning districts that may be permitted within that land use plan category, and development shall not be approved for zoning that is inconsistent with the plan.

**Policy 9.2:** Developments must meet or exceed the requirements of all land development regulations as established and adopted by Hillsborough County, the state of Florida and the federal government unless such requirements have been previously waived by those governmental bodies.

#### Community Development and Land Uses

# **Neighborhood/Community Development**

**Objective 16: Neighborhood Protection** The neighborhood is a functional unit of community development. There is a need to protect existing neighborhoods and communities and those that will emerge in the future. To preserve, protect and enhance neighborhoods and communities, all new development must conform to the following policies.

**Policy 16.1:** Established and planned neighborhoods and communities shall be protected by restricting incompatible land uses through mechanisms such as:

- a) locational criteria for the placement of non-residential uses as identified in this Plan,
- b) limiting commercial development in residential land use categories to neighborhood scale;
- c) requiring buffer areas and screening devices between unlike land uses;

**Policy 16.2:** Gradual transitions of intensities between different land uses shall be provided for as new development is proposed and approved, through the use of professional site planning, buffering and screening techniques and control of specific land uses.

**Policy 16.3:** Development and redevelopment shall be integrated with the adjacent land uses through:

- a) the creation of like uses; or
- b) creation of complementary uses; or
- c) mitigation of adverse impacts; and
- d) transportation/pedestrian connections

#### **Objective 17:** Neighborhood and Community Serving Uses

Certain non-residential land uses, including but not limited to residential support uses and public facilities, shall be allowed within residential neighborhoods to directly serve the population. These uses shall be located and designed in a manner to be compatible to the surrounding residential development pattern.

**Policy 17.7:** New development and redevelopment must mitigate the adverse noise, visual, odor and vibration impacts created by that development upon all adjacent land uses.

# Community Planning

RZ 22-0702

**Objective 18:** Hillsborough County is comprised of many diverse communities and neighborhoods, each with its own unique identity. While the comprehensive plan is effective in providing an overall growth management strategy for development within the entire County, it does not have detailed planning strategies for individual communities. The County shall develop strategies that ensure the long-range viability of its communities through a community and special area studies planning effort.

**Policy 18.1:** The County shall assist the Hillsborough County City-County Planning Commission in developing community plans for each planning area that are consistent with and further the Comprehensive Plan. The community plans will be adopted as part of the Comprehensive Plan in the Livable Communities Element; these more restrictive community-specific policies will apply in guiding the development of the community.

Additional policies regarding community planning and the adopted community plans can be found in the Livable Communities Element.

# COMMERCIAL-LOCATIONAL CRITERIA

**Objective 22:** To avoid strip commercial development, locational criteria for neighborhood serving commercial uses shall be implemented to scale new commercial development consistent with the character of the areas and to the availability of public facilities and the market.

**Policy 22.1:** The locational criteria for neighborhood serving non-residential uses in specified land uses categories will:

- provide a means of ensuring appropriate neighborhood serving commercial development without requiring that all neighborhood commercial sites be designated on the Future Land Use Map:
- establish a maximum square footage for each proposed neighborhood serving commercial intersection node to ensure that the scale of neighborhood serving commercial development defined as convenience, neighborhood, and general types of commercial uses, is generally consistent with surrounding residential character; and
- establish maximum frontages for neighborhood serving commercial uses at intersections ensuring that adequate access exists or can be provided.

**Policy 22.2:** The maximum amount of neighborhood-serving commercial uses permitted in an area shall be consistent with the locational criteria outlined in the table and diagram below. The table identifies the intersection nodes that may be considered for non-residential uses. The locational criteria is based on the land use category of the property and the classification of the intersection of roadways as shown on the adopted Highway Cost Affordable Long Range Transportation Plan. The maximums stated in the table/diagram may not always be achieved, subject to FAR limitations and short range roadway improvements as well as other factors such as land use compatibility and environmental features of the site.

In the review of development applications consideration shall also be given to the present and short-range configuration of the roadways involved. The five year transportation Capital Improvement Program, MPO Transportation Improvement Program or Long Range Transportation Needs Plan shall be used as a guide to phase the development to coincide with the ultimate roadway size as shown on the adopted Long Range Transportation Plan.

**Policy 22.7:** Neighborhood commercial activities that serve the daily needs of residents in areas designated for residential development in the Future Land Use Element shall be considered provided that these activities are compatible with surrounding existing and planned residential

development and are developed in accordance with applicable development regulations, including phasing to coincide with long range transportation improvements.

The locational criteria outlined in Policy 22.2 are not the only factors to be considered for approval of a neighborhood commercial or office use in a proposed activity center. Considerations involving land use compatibility, adequacy and availability of public services, environmental impacts, adopted service levels of effected roadways and other policies of the Comprehensive Plan and zoning regulations would carry more weight than the locational criteria in the approval of the potential neighborhood commercial use in an activity center. The locational criteria would only designate locations that could be considered, and they in no way guarantee the approval of a particular neighborhood commercial or office use in a possible activity center.

Policy 22.8: The Board of County Commissioners may grant a waiver to the intersection criteria for the location of commercial uses outlined in Policy 22.2. The waiver would be based on the compatibility of the use with the surrounding area and would require a recommendation by the Planning Commission staff. Unique circumstances and specific findings should be identified by the staff or the Board of County Commissioners which would support granting a waiver to this section of the Plan. The Board of County Commissioners may reverse or affirm the Planning Commission staff's recommendation through their normal review of rezoning petitions. The waiver can only be related to the location of the neighborhood serving commercial or agriculturally oriented community serving commercial zoning or development. The square footage requirement of the plan cannot be waived.

**Objective 23:** To maintain the vehicular capacity of public roads, the County discourages linear ("strip") non-residential development patterns and the multiple access points which accompany such linear neighborhood serving commercial development.

**Policy 23.2:** Scattered, unplanned retail commercial development shall be discouraged, and commercial/office concentration shall be encouraged.

#### **Community Design Component**

#### 4.3 COMMERCIAL CHARACTER

- **GOAL 9:** Evaluate the creation of commercial design standards in a scale and design that complements the character of the community.
- **9-1.2:** Avoid "strip" development patterns for commercial uses.
- **9-1.3:** New commercial zoning is encouraged to locate at activity centers and commercial redevelopment areas.

#### LIVABLE COMMUNITIES ELEMENT: GREATER PALM RIVER COMMUNITY PLAN

#### Planning and Growth /Economic Development

**Goal 5a:** Planning and Growth – to promote and provide for opportunities for compatible well designed public use, residential, and business growth and jobs

1. Support well designed, compatible densities and intensities at appropriate locations.

#### 14.Support:

# E. Neighborhood Commercial Nodes

To ensure a sense of place neighborhood scale commercial intersections shall be developed with uses that do not exceed neighborhood commercial scale locational criteria applications. These include:

- Palm River Road and Maydell Drive
- Causeway Boulevard and Maydell Drive
- Progress Boulevard/Madison Avenue and 78th Street

# F. Community Commercial Nodes

To ensure a sense of place community commercial intersections shall reflect a character compatible with the surrounding neighborhood land use structure and intensity either through actual land use or mitigation of impacts to the adjacent neighborhood. These include:

- Palm River Road and 78th Street
- Causeway Boulevard and 78th Street
- Progress Boulevard and Falkenburg Road

# Staff Analysis of Goals, Objectives and Policies:

The applicant is requesting to rezone the approximately 4.66 acre subject site from Agricultural Single-Family Conventional-1 (ASC-1) to Commercial Neighborhood-Restricted (CN-R) to permit an indoor and outdoor venue/banquet/reception facility. The applicant is proposing the following restrictions 1) the CN use will only be restricted to the indoor and outdoor venue banquet reception center, 2) events on the property will occur on Friday (after school hours), Saturday and Sunday, 3) the existing fence around the property will remain in place and 4) events will take place from 4pm to midnight, other than set up and cleanup of before and after events. The subject site is located within the Urban Service Area and is within the limits of the Greater Palm River Area Community Plan. The subject site is in the Coastal High Hazard Area.

The subject site's Future Land Use is Residential-6 (RES-6). Neighborhood serving commercial uses are subject to Commercial Locational Criteria as per Objective 22 and Policy 22.2 of the Future Land Use Element (FLUE). As Per Policy 22.8, the applicant can request a waiver to Commercial-Locational Criteria. The proposed rezoning does not meet Commercial-Locational Criteria as per Policy 22.2 of the Comprehensive Plan as it is not within a qualifying distance from an identified node.

The applicant has submitted a waiver stating that the use is compatible with the neighboring school due to wetlands acting as a buffer and distance from the school access site. The applicant also contends that the proposed restrictions would mitigate for the proposed use. Moreover, the applicant also contends that property owners from the north and west are supportive of the proposed use. The applicant also notes the presence of higher intensity uses to the south of the subject site. Planning Commission Staff have read the waiver and note that there are higher intensity uses to the south that are in the Light Industrial Future Land Use Category where such uses are anticipated, whereas the proposed site is in RES-6 Future Land Use Category. Moreover as per Policy 22.7, commercia- locational criteria are not the only factors in granting approval and the site is located within the Greater Palm River Area Community Plan which has identified specific nodes for compatible commercial uses. The site is not located at one of these nodes and Planning Commission Staff does not support the waiver and advise that the Board not grant a waiver to Commercial-Locational Criteria.

Objective 16 and its accompanying policies (16.1, 16.2, 16.3) require the protection of established neighborhoods and that proposed development be compatible with the development pattern of the surrounding area. The applicant has proposed restricting the Commercial Neighborhood (CN) uses to just the indoor-outdoor event venue center and will limit the hours of operation. However, according to Policy 16.10, "Compatibility does not mean "the same as". Rather, it refers to the sensitivity of development proposals in maintaining the character of existing development.". The subject site is located directly south of single-family residential uses and has not demonstrated how they will mitigate for any noise emanating from outdoor events, therefore the proposed use does not meet the intent of Policy 17.7.

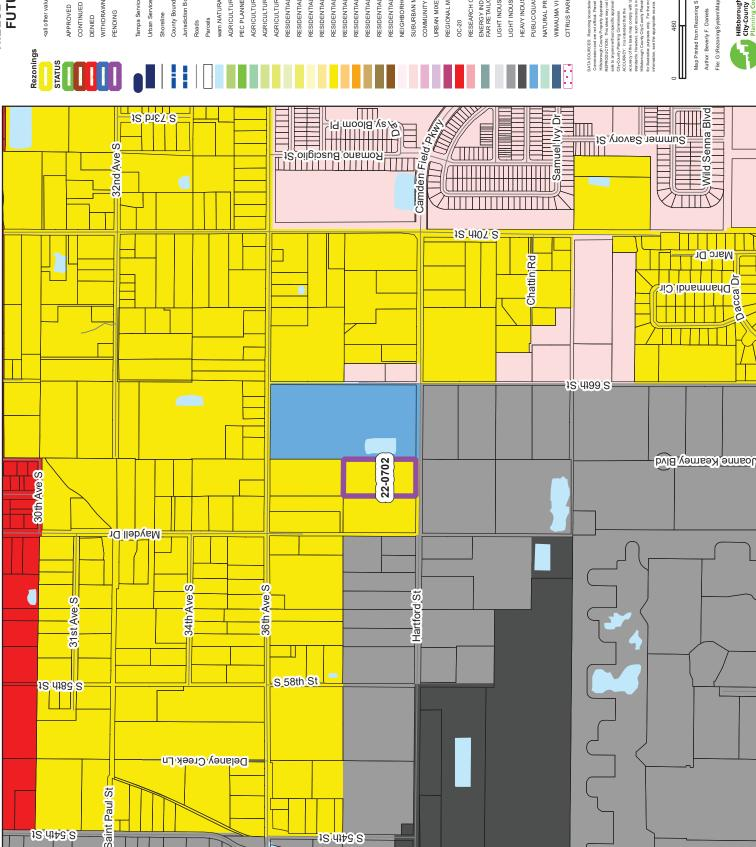
Goal 9 of The Community Design Component provides guidance on the location of commercial uses to enhance the local community. The subject site is not located at a designated community node in the Community Plan and does not demonstrate how it will avoid a strip commercial pattern of development.

The proposed rezoning is inconsistent with the Greater Palm River Area Community Plan. Under Goal 5 a, 14 E and F, the Greater Palm River Area Community Plan has identified specific nodes within its boundaries where it would like compatible commercial development to occur. The subject site is not located at one of those nodes and does not meet the intent of the Community Plan.

Overall, the proposed rezoning would allow for development that is inconsistent with the Goals, Objectives and Policies of the *Future of Hillsborough Comprehensive Plan for Unincorporated Hillsborough County*, and that is not compatible with the existing and planned development pattern found in the surrounding area.

# Recommendation

Based upon the above considerations, the Planning Commission staff finds the proposed rezoning **INCONSISTENT** with the *Future of Hillsborough Comprehensive Plan for Unincorporated Hillsborough County*.



# HILLSBOROUGH COUNTY **FUTURE LAND USE**

RZ 22-0702

<all other values> CONTINUED

Tampa Service WITHDRAWN PENDING

Jurisdiction Boundary County Boundary Shoreline

AGRICULTURAL/MINING-1/20 (.25 FAR) wam.NATURAL.LULC\_Wet\_Poly

PEC PLANNED ENVIRONMENTAL COMMUNITY-1/2 (.25 FAR) AGRICULTURAL ESTATE-1/2.5 (.25 FAR) AGRICULTURAL/RURAL-1/5 (.25 FAR) AGRICULTURAL-1/10 (.25 FAR)

RESIDENTIAL-1 (.25 FAR) RESIDENTIAL-2 (.25 FAR)

RESIDENTIAL PLANNED-2 (.35 FAR) RESIDENTIAL-4 (.25 FAR)

RESIDENTIAL-6 (.25 FAR)

RESIDENTIAL-12 (.35 FAR) RESIDENTIAL-9 (.35 FAR)

RESIDENTIAL-16 (.35 FAR) RESIDENTIAL-20 (.35 FAR)

RESIDENTIAL-35 (1.0 FAR)

NEIGHBORHOOD MIXED USE-4 (3) (.35 FAR) SUBURBAN MIXED USE-6 (.35 FAR)

COMMUNITY MIXED USE-12 (.50 FAR) REGIONAL MIXED USE-35 (2.0 FAR) URBAN MIXED USE-20 (1.0 FAR)

RESEARCH CORPORATE PARK (1.0 FAR)

ENERGY INDUSTRIAL PARK (.50 FAR USES OTHER THAN RETAIL, .25 FAR RETAIL/COMMERCE)

LIGHT INDUSTRIAL PLANNED (.50 FAR)

HEAVY INDUSTRIAL (.50 FAR) LIGHT INDUSTRIAL (:50 FAR)

WIMAUMA VILLAGE RESIDENTIAL-2 (.25 FAR) NATURAL PRESERVATION PUBLIC/QUASI-PUBLIC

CITRUS PARK VILLAGE

1,380 920 460



# AGENCY COMMENTS

# AGENCY REVIEW COMMENT SHEET

TO: Zoning Technician, Development Services Department REVIEWER: Alex Steady, Senior Planner PLANNING AREA/SECTOR: Greater Palm River/ Central		AGENCY/DEPT: Transportation PETITION NO.: STD 22-0702
	This agency has no comments.	
X	This agency has no objection.	
	This agency objects for the reasons set forth below.	

### REPORT SUMMARY AND CONCLUSIONS

- The proposed rezoning would result in an increase of trips potentially generated by development of the subject site by 4,233 average daily trips, 150 trips in the a.m. peak hour, and 232 trips in the p.m. peak hour.
- As this is a Euclidean zoning request, access will be reviewed at the time of plat/site/construction plan review for consistency with applicable rules and regulations within the Hillsborough County Land Development Code and Transportation Technical Manual.
- Transportation Review Section staff has no objection to the proposed rezoning.

# **PROJECT SUMMARY AND ANALYSIS**

The applicant is requesting to rezone a +/- 4.6-acre parcel from Agricultural, Single Family Conventional (ASC-1) to Commercial Neighborhood (CN). The site is located on +/- 1.1 miles east of the intersection of Hartford Street and S 50<sup>th</sup> Street. The Future Land Use designation of the site is Residential-6 (RES-6).

# Trip Generation Analysis

In accordance with the Development Review Procedures Manual (DRPM), no transportation analysis was required to process the proposed rezoning. Staff has prepared a comparison of the trips potentially generated under the existing and proposed zoning designations, utilizing a generalized worst-case scenario. Data presented below is based on the Institute of Transportation Engineer's <u>Trip Generation Manual</u>, 10<sup>th</sup> Edition.

**Approved Zoning:** 

Zoning, Land Use/Size	24 Hour Two- Way Volume	Total Peak Hour Trips	
	way volume	AM	PM
ASC-1, 4 Single Family Detached Dwelling Units (ITE Code 210)	38	3	4

**Proposed Zoning:** 

Zoning, Land Use/Size	24 Hour Two-	Total Peak Hour Trips	
_	Way Volume	AM	PM
CN, 40,000 sf Supermarket (ITE Code 850)	4,271	153	370
Less Internal Capture:	Not Available	0	0
Passerby Trips:	Not Available	0	134
Net External Trips:	4,271	153	236

**Trip Generation Difference:** 

Zoning, Land Use/Size	24 Hour Two- Way Volume	Total Peak Hour Trips	
Difference	+4,233	AM +150	PM +232

The proposed rezoning would result in an increase of trips potentially generated by development of the subject site by 4,233 average daily trips, 150 trips in the a.m. peak hour, and 232 trips in the p.m. peak hour.

# TRANSPORTATION INFRASTRUCTURE SERVING THE SITE

The site has frontage on Hartford Street. Hartford Street is a 2-lane, undivided, substandard, Hillsborough County maintained, collector roadway with +/- 10-foot travel lanes. Hartford Street lies within +/- 83 feet of Right of Way in the vicinity of the project. Hartford Street does not have sidewalks, bike lanes or curb and gutter on either side within the vicinity of the project.

# **SITE ACCESS**

It is anticipated that the site will have access to Hartford Street. As this is a Euclidean zoning request, access will be reviewed at the time of plat/site/construction plan review for consistency with applicable rules and regulations within the Hillsborough County Land Development Code and Transportation Technical Manual.

# ROADWAY LEVEL OF SERVICE

Hartford Street was not included in the 2020 Hillsborough County Level of Service Report.

# Transportation Comment Sheet

# 3.0 TRANSPORTATION SUMMARY (FULL TRANSPORTATION REPORT IN SECTION 9 OF STAFF REPORT)

Adjoining Roadways (check if applicable)						
Road Name	Classification	<b>Current Conditions</b>	Select Future Improvements			
		2 Lanes	☐ Corridor Preservation Plan			
Hartford Street	County Collector	ctor Substandard Road	☐ Site Access Improvements			
Hartiola Street	- Urban	Sufficient ROW Width	☐ Substandard Road Improvements			
		Sufficient NOW Width	☐ Other			

Project Trip Generation □Not applicable for this request						
	Average Annual Daily Trips	A.M. Peak Hour Trips	P.M. Peak Hour Trips			
Existing	38	3	4			
Proposed	4,271	153	236			
Difference (+/-)	+4,233	+150	+232			

<sup>\*</sup>Trips reported are based on net new external trips unless otherwise noted.

Connectivity and Cross Access ⊠ Not applicable for this request						
Project Boundary	Primary Access	Additional Connectivity/Access	Cross Access	Finding		
North		Choose an item.	Choose an item.	Choose an item.		
South		Choose an item.	Choose an item.	Choose an item.		
East		Choose an item.	Choose an item.	Choose an item.		
West Choose an item. Choose an item. Choose an item.						
Notes:						

<b>Design Exception/Administrative Variance</b> ⊠Not applicable for this request				
Road Name/Nature of Request Type Finding				
Choose an item. Choose an item.				
Choose an item. Choose an item.				
Notes:				

4.0 Additional Site Information & Agency Comments Summary					
Transportation	Objections	Conditions Requested	Additional Information/Comments		
<ul> <li>□ Design Exception/Adm. Variance Requested</li> <li>□ Off-Site Improvements Provided</li> <li>⋈ N/A</li> </ul>	☐ Yes ☐ N/A ⊠ No	☐ Yes ⊠N/A ☐ No			

#### **COMMISSION**

Mariella Smith CHAIR
Pat Kemp VICE-CHAIR
Harry Cohen
Ken Hagan
Gwendolyn "Gwen" W. Myers
Kimberly Overman
Stacy White



#### **DIRECTORS**

Janet D. Lorton EXECUTIVE DIRECTOR
Elaine S. DeLeeuw ADMIN DIVISION
Sam Elrabi, P.E. WATER DIVISION
Rick Muratti, Esq. LEGAL DEPT
Reginald Sanford, MPH AIR DIVISION
Steffanie L. Wickham WASTE DIVISION
Sterlin Woodard, P.E. WETLANDS DIVISION

#### **AGENCY COMMENT SHEET**

REZONING				
HEARING DATE: 5/16/2022	COMMENT DATE: 4/21/2022			
PETITION NO.: 22-0702	PROPERTY ADDRESS: 6400 Hartford St, Tampa			
EPC REVIEWER: Dessa Clock	FOLIO #: 047345-0000			
<b>CONTACT INFORMATION:</b> (813) 627-2600 X1158	STR: 35-29S-19E			
EMAIL: clockd@epchc.org				

**REQUESTED ZONING: From ASC-1 to CN** 

FINDINGS			
WETLANDS PRESENT	NO		
SITE INSPECTION DATE	4/21/2022		
WETLAND LINE VALIDITY	NA		
WETLANDS VERIFICATION (AERIAL PHOTO,	NA		
SOILS SURVEY, EPC FILES)			

# **INFORMATIONAL COMMENTS:**

Wetlands Division staff of the Environmental Protection Commission of Hillsborough County (EPC) inspected the above referenced site in order to determine the extent of any wetlands and other surface waters pursuant to Chapter 1-11, Rules of the EPC. This determination was performed using the methodology described within Chapter 62-340, Florida Administrative Code, and adopted into Chapter 1-11. The site inspection revealed that no wetlands or other surface waters exist within the above referenced parcel.

Please be advised this wetland determination is informal and non-binding. A formal wetland delineation may be applied for by submitting a "WDR30 - Delineation Request Application". Once approved, the formal wetland delineation would be binding for five years.

# AGENCY REVIEW COMMENT SHEET

TO:	<b>ZONING TECHNICIAN, Planning Growth Mana</b>	gement	DAT	TE: 25 Apr. 2022
REV	IEWER: Bernard W. Kaiser, Conservation and E	nvironmenta	al Lands Mana	ngement
APP	LICANT: Todd Pressman	PETITION	NO: RZ-STI	<u> </u>
LOC	ATION: Not listed			
FOL	IO NO: 47345.0000	SEC:	TWN:	RNG:
$\boxtimes$	This agency has no comments.			
	This agency has no objection.			
	This agency has no objection.			
	This agency has no objection, subject to listed of	or attached c	onditions.	
	<del>-</del>			
	This agency objects, based on the listed or attack	ched condition	ons.	
COM	MENTS:			

# WATER RESOURCE SERVICES REZONING REVIEW COMMENT SHEET: WATER & WASTEWATER

PETIT	ION NO.:	STD22-0702	<b>REVIEWED BY:</b>	Randy Rochelle	<b>DATE:</b> <u>6/3/2022</u>
FOLIC	) NO.:	37509.00	00		
			WATER		
				Water Service Area. lity of water service.	The applicant should
	site) additional	. This and/or different	will be the likely p	oint-of-connection, hon determined at the	mately feet from the nowever there could be time of the application
	the County	y's water system	n. The improvement prior to issuan	ts include	d prior to connection to and will need to permits that will create
	WASTEWATER				
				Wastewater Service availability of wastew	Area. The applicant vater service.
	feet from there coul	the site) ld be additional a	This wi	II be the likely point-onts-of-connection de	e), [] (approximately _ of-connection, however termined at the time of
	connection and will no	n to the County <sup>;</sup> eed to be comple	s wastewater syste	em. The improvemer prior to issuance	e completed prior to nts include of any building permits
COMMENTS:					

# VERBATIM TRANSCRIPT

# HILLSBOROUGH COUNTY, FLORIDA BOARD OF COUNTY COMMISSIONERS

	X
IN RE:	)
ZONE HEARING MASTER HEARINGS	)
	$\times$

ZONING HEARING MASTER HEARING
TRANSCRIPT OF TESTIMONY AND PROCEEDINGS

BEFORE:

SUSAN FINCH

Land Use Hearing Master

DATE:

Monday, May 16, 2022

TIME:

Congluding at 10:14 p.m.

Concluding at 10:14 p.m.

PLACE:

Robert W. Saunders, Sr. Public

Library

Ada T. Payne Community Room

1505 N. Nebraska Avenue Tampa, Florida 33602

Reported via Cisco Webex Videoconference by:

Christina M. Walsh, RPR
Executive Reporting Service
Ulmerton Business Center
13555 Automobile Blvd., Suite 130
Clearwater, FL 33762
(800) 337-7740

	Page 128
1	HILLSBOROUGH COUNTY, FLORIDA
2	BOARD OF COUNTY COMMISSIONERS
3	ZONING HEARING MASTER HEARINGS May 16, 2022
4	ZONING HEARING MASTER: SUSAN FINCH
5	
6	C7:
	Application Number: RZ-STD 22-0702 Applicant: Jose R. & Pedro J. Rodriguez
7	Location: 6400 Hartford St. Folio Number: 047345.0000
8	Acreage: 4.61 acres, more or less Comprehensive Plan: R-6
9	Service Area: Urban Existing Zoning: ASC-1
10	Request: Rezone to CN
11	
12	
13	
14	
15	
16	
17	
18	
19	
20	
21	
22	
23	
24	
25	

Page 129 MR. GRADY: The next item is agenda item 1 2 C-7, Rezoning-Standard 22-0702. The applicant is José R. and Pedro J. Rodriguez. The request is to 4 rezone from Agricultural Single-Family 5 Conventional-1 (unintelligible) lot size 1 acre to Commercial Neighborhood, and the applicant is 6 proposing restrictions. So it'll be Commercial 8 Neighborhood with Restrictions. Chris Grandlienard will provide staff 9 10 recommendation after presentation by the applicant. HEARING MASTER FINCH: All right. Before 11 12 the applicant begins, we did have a number of 13 people come in the room after the break. 14 So if you plan to speak tonight and if you 15 could just turn off your cell phones -- if you plan 16 to speak tonight on this case or any other case on 17 the rest of the agenda and you have not been sworn 18 in, if you could please stand and raise your right 19 hand, and I'll swear you in. If you're online as 20 well. 21 Do you solemnly swear that the testimony 22 you're about to provide is the truth, the whole 23 truth, and nothing but the truth? 24 (Witnesses affirmed to the oath.) 25 HEARING MASTER FINCH: Thank you so much.

Page 130 All right. Please proceed with the 1 2 applicant. Good evening. MR. PRESSMAN: Good evening, Hearing Officer. Todd Pressman, 200 2nd Avenue South, 4 5 No. 451 in St. Petersburg, Florida. This is a 4.61-acre lot located at 6400 6 Hartford Street. Currently zoned ASC-1, seeking 8 CN-R Restricted, and I do have a PowerPoint for 9 you. Thank you. 10 Rezoning-Standard 0702. Next slide, please. HEARING MASTER FINCH: You said you were 11 12 adding the restriction. That first slide didn't 13 have the restriction on it. MR. PRESSMAN: That would be -- that would 14 15 be my error. There are some restrictions. Thank 16 you for catching that. 17 HEARING MASTER FINCH: No problem. 18 MR. PRESSMAN: We have a Greater Palm River 19 area. Next slide, please. 20 And looking a little closer, 6400 Hartford 21 Street, Tampa. Next slide, please. This is as the 22 property appraiser has it. Next slide, please. 23 So surrounding uses on one side is a school, 24 although it's further -- located further away. 25 There are some very Heavy Industrial-type uses:

Page 131 Bulk Express, Premiere Trailer Leasing, Eagle 1 2 Transport Corp, and S&S Freight. Those are uses in the immediate vicinity and they're operating. Next 4 slide, please. Under zoning, the site is in purple. 5 6 zoning is located across the street. A large swath of Manufacturing zoning is located across the 8 street. There's some CI and M further down the street on Hartford. Next slide, please. 10 Future Land Use Category, a very large area is Light Industrial with a couple of SMU-6s in the 11 12 immediate vicinity. Next slide, please. 13 So as indicated, it's a 4.61-acre lot. 14 ASC-1 to CN-R. We have a number of restrictions 15 which are in direct response to concerns raised by 16 the staff. The first is a use restricted to an 17 outdoor and indoor venue banquet reception use 18 facility. 19 And Ms. Soto is here with her niece, 20 correct, and she'll speak in a few minutes. 21 is their family business. All the family works in 22 different capacities on a frequent uses -- on 23 frequent use that they have. 24 The events of the property -- restriction 25 No. 2, events of the property will only occur on

Page 132

Friday, Saturday, and Sunday. Friday events would only occur after school hours. Next slide, please.

The third restriction is existing fence which surrounds the entire property must remain in place. And, four, events are between 4:00 p.m. and midnight other than like setting up the event and cleaning up the event. Next slide, please.

So the main access to the site is on

Hartford, but I think it's important to note that
the school main access is on the roadway very far
to the north. You can see the school is oriented
in that direction, and -- and the main access,
again, for the school is not interfered with or
imposed with access to this site. Next slide,
please.

So, again, this is a close-up of the school. You can see all the activity, like traffic, orientation school is strictly at 36th Avenue South. Next slide, please.

Another important feature is U.S. Fish and Wildlife Wetlands mapper showing the site, and next door is a wetland area. So it provides a significant buffer and separation, even though there's nothing on the school grounds there provides a natural, thick, wild buffer between the

Page 133

1 two. Next slide, please.

And there's a fence around the other property. You can see that by the aerial. Next slide, please. We do have abutting neighborhood support to demonstrate to you. Next slide, please.

We have support surrounding the site to the north and on the west on the other side. Next slide, please. This is the one property owner who signed the letter in support, and they are supportive of the use. And this is the other owner who is also supporting the site. Next slide, please.

Current locational waiver filed. We've addressed that by geographical and operational elements that I've indicated to you. We have great buffering and fencing. Obviously, the restrictions are pretty widespread per use and also the infrequent operational times.

We talked about the orientation of school, the widespread nature of the area; and intensive uses and zoning in the immediate area that are located. Next slide, please.

Staff's main concern as I have them and as I had some communication with them was compatibility with the residential. We've documented their

Page 134 support very clearly to you here. And secondly, 1 2 noise or issues emanating from the site to the school. We have clearly documented a restricted 4 no-school-hour activity whatsoever. Next slide, 5 please. So in summary, there's some intensive 6 zoning, Future Land Use Categories to the immediate 8 area right across the street. Wide swath of it. Extensive and far reaching restrictions and 9 10 abutting uses are either in support or have been 11 addressed to zero impact. 12 With that, I'd like to ask Ms. Soto to come 13 If you would, please. She does have a series 14 of pictures I'd like to show you. And she has a 15 few comments, but I'd like the (unintelligible). 16 If you'll go to the overhead, please. 17 These are just some of the pictures to show 18 you. 19 HEARING MASTER FINCH: Mr. Pressman, is this 20 an existing use? MR. PRESSMAN: Yes. Yes. I actually should 21 22 have clarified that. Yes, this is an existing use. 23 It's been -- it's been in use for actually a number 24 of years. 25 As the Sotos started communicating and

Page 135 interface with the County to be getting permits and 1 2 be getting usages or use permits are permissible -use permissible activity, the -- they moved forward with the County, and at one point the Code 4 5 Enforcement office made them aware that there was a 6 use that was not permissible with zoning. However, when I checked today, I don't know 8 why, it showed that case had been complied with. don't have an explanation for that. But yes, this site has been in existence, and per the zoning, 10 it's not permissible, and that's why we're here 11 12 today. 13 HEARING MASTER FINCH: I see. Thank you. 14 MR. PRESSMAN: I really should have 15 clarified that up-front. I'm sorry. 16 HEARING MASTER FINCH: That's okay. Please 17 continue. 18 MR. PRESSMAN: So a lot of the -- I'll put these in the file. A lot of these are -- most of 19 these are interior, small -- most of them are 20 21 interior, but they're all small in nature. 22 A lot of it's local families, local groups. 23 Some of their own family, which I've been told is 24 quite large. Just to give you a flavor of, this is 25 a smaller use. It's not very active. It's not

Page 136 very loud, not very involved, not very impacting. 1 But again small in nature. HEARING MASTER FINCH: Is that an existing single-family home that they're -- what is the 4 5 structure of the building on the property? 6 MR. PRESSMAN: It's just a simple clubhouse. 7 HEARING MASTER FINCH: I see. And we'll need your name and address on the record. 8 9 MS. SOTO: Juana Soto, 4103 North Habana Avenue, Tampa, 33607. 10 HEARING MASTER FINCH: All right. And 11 12 you've operated the business? 13 MS. SOTO: We've owned the property for about 45 years. My parents have. We've done all 14 15 family events there. Christmas, christenings, New 16 Year's. 17 In the last couple of years, we have been 18 doing small events, not knowing that it had to do with the zonings. So that's why we're here today, 19 20 to try to get it rezoned. 21 My parents are both retired. So it's a 22 source of income for them. 23 HEARING MASTER FINCH: And so it's -- the 24 property has a clubhouse and that's the only 25 structure on-site?

Page 137 MS. SOTO: There's a bathroom and then just 1 2 like an overhang, like the -- like little -- yeah. It's like barbecue bit area. The only structure itself is the one clubhouse. 4 5 HEARING MASTER FINCH: Does anyone live on 6 the property? 7 MS. SOTO: No. No. 8 HEARING MASTER FINCH: I see. Okay. ahead with your presentation. I didn't mean to 9 10 interrupt. 11 MR. PRESSMAN: I think that pretty much sums 12 it up. The only other point I'll make is that 13 they've had the test of time -- zoning-wise or not, 14 they've had the test of time for a number of years. 15 There's been no complaints filed. 16 So in that regard, they've been operating 17 and has not been an imposition by the school. 18 did receive a couple of e-mails from the school 19 just asking what the request was about. I don't 20 know if they're here today or if there's anything 21 in the record, which I answered. They didn't seem 22 to have any -- have any difficulties. 23 But again, I think it's important to note 24 that it has been operating and has not been a 25 difficulty that we're aware of.

Page 138 HEARING MASTER FINCH: And you don't know 1 how the Code Enforcement became aware of it? MR. PRESSMAN: Code Enforcement became aware 4 as Ms. Soto was interacting with the County for 5 permits that she was moving forward. And it 6 eventually became -- they eventually became aware that there was a difficulty with the zoning. HEARING MASTER FINCH: I see. Okay. Does that complete your presentation? 10 MR. PRESSMAN: Yes, it does. HEARING MASTER FINCH: Thank you so much. 11 12 If you could both sign in with the clerk's office, 13 I appreciate it. 14 Development Services, please. 15 MR. GRANDLIENARD: Chris Grandlienard, 16 Development Services here to present case No. 22-0702. 17 18 It's a rezone from an existing Agricultural 19 Single-Family Conventional to proposed Commercial 20 Neighborhood-Restricted. It's on an approximate 4.67 -- 4.61-acre lot located at 6400 Hartford 21 22 Street. It's in the Urban Service Area and the 23 Greater Palm River Community Plan area. 24 The Residential -- the Future Land Use is 25 Residential-6. RES-6 is to the north and east.

Page 139 Public/Quasi-Public is to the east. That's where 1 the school is. Light Industrial is to the south. The maximum density is six dwelling units per gross acre, .25 FAR. 4 5 Again, the current zoning is ASC-1. 6 north, east, and west is also ASC-1 and immediately to the south is Manufacturing. That's where the 8 trucking company is across the Hartford Street. Approximate 4.61-acre lot is located at 6400 9 10 Hartford Street. Parcels in the area comprised of 11 Single-Family Residential, Light Industrial, Light Industry Commercial, and Institutional. 12 13 The subject parcels are directly adjacent to 14 residential zoned ASC-1 to the north and west. 15 the east, the parcel is adjacent to an elementary 16 school zoned ASC-1. To the south across Hartford Street is a trucking company zoned Manufacturing. 17 18 The applicant has offered the following 19 restrictions to mitigate compatibility concerns: 20 One, the use is restricted to an outdoor and indoor 21 venue banquet reception use facility. 22 Two, events on the property will only occur 23 on Friday, Saturday, and Sunday. Friday events

Executive Reporting Service

existing fence of which surrounds the entire

would only occur after school hours. Number 3, the

24

25

Page 140

property will -- must remain in place.

Number 4, events are between 4:00 p.m. and midnight other than setting up the event and cleaning up the event.

The applicant also requested a waiver for commercial locational criteria as located in Policy 22.8 of the Comprehensive Plan. The subject property is RES-6 of the Future Land Use Map.

The Planning Commission found the proposed use inconsistent with the property as a plan.

Noting the following, subject site does not meet commercial locational criteria as per Objective 22 and Policy 22.2 of the Future Land Use Element.

The applicant has requested a waiver, which is in the record. The site -- number two, the site is not located at a designated commercial node recognized by the community plan.

Three, the Planning Commission staff has compatibility concerns with the proposed use and the residential uses to the west. Staff also noted that the site is adjacent to a school on the east side and noise emanating from outdoor events are a concern.

Zoning staff also has concerns that the reception facility even with the restrictions would

	Page 141
1	adversely impact the adjacent residential to the
2	north and the west of the parcel given that
3	activities will be occurring on weekend nights.
4	Also, the facility appears to be
5	inconsistent with the character of the area on the
6	north side of Hartford Street.
7	Based on the Residential-6 Future Land Use
8	Classification, the surrounding zoning and
9	development pattern, and the proposed uses for the
10	Commercial Neighborhood-Restricted zoning district,
11	staff finds the request not supportable.
12	I'll be glad to answer any questions you may
13	have.
14	HEARING MASTER FINCH: Just one quick
15	question. Was it ever considered for this
16	application to be in discussions with the applicant
17	or the representative to be rezoned to a Planned
18	Development instead?
19	MR. GRANDLIENARD: It was not discussed.
20	HEARING MASTER FINCH: All right. Thank you
21	so much.
22	We'll go to the Planning Commission, please.
23	MS. LLANOS: Karla Llanos, senior planner
24	with Planning Commission staff.
25	The property is approximately 4.66 acres,

Page 142 and it is located within the Urban Service Area and 1 within the limits of the Greater Palm River Area Community Plan. 4 The subject site is in the Coastal High 5 Hazard, so please note that. The subject site has 6 a Future Land Use designation of Residential-6. The applicant is requesting to rezone the property 8 from Agricultural Single Conventional-1 to Commercial Neighborhood with Restrictions to permit 10 an outdoor-indoor venue, banquet, or reception use 11 facility. 12 The property is located north of Hartford 13 Street, and parcels north of that street is 14 characterized more of Agricultural, Single-Family 15 Residential, and Residential support uses. 16 To the south of that street is a trucking 17 company operation. The area has normal business 18 hours of operation, which are typically from 8:00 19 to 5:00. The applicant is proposing the following 20 restrictions: The commercial neighborhood use will 21 only be restricted to indoor-outdoor banquet 22 reception center. 23 Number two, events on the property will 24 occur on Friday after school hours, Saturday, and 25 Sunday. Number 3, the existing fence around the

Page 143 property will remain in place, and No. 4, the 1 2 events will take up -- place from 4:00 p.m. to midnight other than set up and clean up before and after events. 5 Per Policy 22.7, commercial locational 6 criteria and Goal 9 of the Community Design Component, the subject site is not located at a 8 designated community node in the community plan and does not demonstrate how it will avoid strict 10 commercial pattern of the development. 11 Planning Commission staff does not support 12 the waiver and advises that the Board not grant the waiver to commercial locational criteria. 13 Additionally, Objective 16 and its 14 15 accompanying policies 16.1, 16.2, and 16.3 require 16 the protection of the established neighborhoods and 17 compatibility with the surrounding development 18 pattern. 19 The applicant has not addressed how the 20 proposed uses helps protect established 21 neighborhoods and has not addressed noise 22 mitigation. Overall, the proposed rezoning not 23 allowed for development that is consistent with the 24 goals, objectives, and policies of the future of 25 Hillsborough County Comprehensive Plan for the

Page 144

1 unincorporated Hillsborough County.

And that is not compatible with the existing Planned Development pattern found within the area or the standard utility zoning within the area.

So based upon those considerations, Planning
Commission staff finds the Rezoning-Standard
inconsistent with the Future of Hillsborough County
Comprehensive Plan for the unincorporated
Hillsborough County. And I will stand if you have
any questions.

HEARING MASTER FINCH: I just have one, and that is to clarify what the qualifying intersection is that would -- you're measuring from floor locational criteria. What is that intersection?

MS. LLANOS: Right. So it's listed under Policy 22.7, and there's certain criteria. So we take whatever the nearest intersection is, and it's usually listed in our maps.

So we would look at whether or not there is a nearby collector or arterial road, and then we will use the intersection from there, and we will measure out depending on where the area it is.

So in this case, I believe it's -- let me double check staff report and I will confirm with you. So Hartford Street, by the way, is a county

Executive Reporting Service

Page 145 collector, and 66 Street is a local road as 1 mentioned in the staff report. And according to Policy 22.7 -- one second. HEARING MASTER FINCH: Thank you. That's 5 fine. 6 MS. LLANOS: So, Madam Hearing Officer, when we measure the commercial locational criteria, we will look at the 2040 Cost Affordable Capacity Improvement Map. So that is part of public record, and we will look to see whether or not the road is 10 identified on that map, and then we will measure 11 12 out specifically. 13 And I apologize because the rezoning app is 14 not working real well. So this is what we 15 typically use is the 2040 Cost Affordable 16 Transportation Map. 17 HEARING MASTER FINCH: Understood. testified that Hartford is indicated. It must be 18 shown on the 2040 as a collector; is that correct? 19 20 MS. LLANOS: Yes. So --HEARING MASTER FINCH: What is the 21 22 intersection? 23 MS. LLANOS: The intersection, it's with a 24 local road. So it's too far away. 25 HEARING MASTER FINCH: Understood. So is

	Page 146
1	there an intersection that you're measuring that is
2	the node? Maybe I'm not phrasing the question
3	properly.
4	What is the closest node? How far are they
5	away from meeting it is my question, perhaps?
6	MS. LLANOS: Correct. Let me try to pull it
7	up, and I'll tell you exactly how far it is. Just
8	bear with me. I apologize.
9	HEARING MASTER FINCH: No problem. And you
10	didn't know that I was going to ask this. So if
11	you'd like, I can keep going and then come back to
12	you, give you an opportunity to look it up.
13	MS. LLANOS: Please. Yes, I would
14	appreciate that. Thank you.
15	HEARING MASTER FINCH: Perfect. No problem.
16	So we'll come back to the Planning Commission for
17	that question in just a moment.
18	But in the meantime, let me call for anyone
19	that would like to speak in support? Anyone in
20	support of this application? No one in the room.
21	No one online.
22	Anyone in opposition to this request? I see
23	one hand, two two hands. Okay. Do we have
24	anybody only? All right. So you have 15 minutes
25	total.

Page 147 So if you want to go ahead and come forward, 1 2 we'll do seven and a half minutes per speaker. if you could start by giving us your name and 4 address. Just pull that microphone down to you a 5 little bit. 6 MS. FERNANDEZ: Thelma Fernandez, and I live at 6610 36th Avenue South. I'm just west of the school and I'm 9 1/2 acres across the field from 8 9 them. And the cops are called every weekend, if not 10 every other weekend because of the noise. 11 ordinance is 10:00 o'clock. It needs to be turned 12 off at 10:00. 13 14 The cross street that you're looking for is 15 either Hartford goes out to Highway 41 and it dumps 16 into 41, or it goes to the new subdivision that 17 they just built, the Tower Dairy, and that's 70th 18 Street. 19 And if you go north on 70th, just before you 20 get to Causeway Boulevard, there's an arena in 21 there that they have weddings. We never hear them. 22 They're every weekend. We've never had the police 23 called there, but we call every weekend on these

They have continually disregarded everybody

24

25

people.

Page 148 in the neighborhood. Even if they do shut down to 1 2 clean up, they raise the music back up. It's 2:00, 3:00, 4:00 o'clock in the morning before it closes 4 down. 5 As a matter of fact, hospice was in my house 6 March 30th. My mother-in-law passed away, my husband's mother. On the 27th, the hospice nurse 8 called the police. It was that bad. Mom couldn't even sit in the bed. It rattles the cabinets. 9 10 China cabinets, you can't sleep, you can't move. 11 There's other people in the neighborhood. 12 Chris and Julie Cassada, my husband, my son, April 13 Horn, Mike and Jennifer Transue, Chris and Tammy 14 Transue, Jennifer Cathcart, her son Jared, Mike and 15 Ileana Costa, Mike Jr. Costa, and Leo Castellano. 16 They're all against this. They're older. 17 These people are like my mother-in-law. 18 96 years old. None of them want this in the 19 neighborhood. 20 Back in the '70s, when this property was 21 first started, it was just flat land, and we've 22 been there since the -- Lucas and Judy were there 23 in the '60s. It was a pole barn built. 24 facility that they're telling you -- the little 25 building, it is a pole barn that was closed in over

Page 149

1 the years.

5

11

12

13

14

15

16

17

18

19

20

21

22

23

24

25

About three years ago, they had a big party.

There was about 40 or 50 cars in there. They had

to call tow trucks to get them in and out because

it was rainy season and they sunk down.

It's -- the land is wet. I don't care what
their land looks like. I don't care what they do
as long as it doesn't interfere with what we do in
our house and how I live. I've been there
42 years. Why should I change my way of living

It wasn't zoned for that. It's never been zoned for that. It's always had Code Enforcement called on them. There are open cases. The case that was just recently closed by Code Enforcement was because they didn't have enough staff with COVID. They had to run COVID and they didn't have anybody to go out to maintain the cases.

because they want to start a venue? I'm sorry.

So right now, Code Enforcement is aware of it. They've been out there, but they only do them on the weekends. Saturday night, they start at 2:00, 3:00 in the afternoon and go to 2:00, 3:00, 4:00 o'clock in the morning. How would you like to rest like that?

It's ridiculous to live with them, and I'm

Page 150 sorry, I'm against it and most of the neighborhood 1 is. And across the street from me, directly in front of me, there's 9 1/2 acres. The gentleman's 4 building 34 homes in there and it backs up. 5 And the school, if you look at that picture 6 that they gave you, the center of the school, there's a courtyard. The noise bounces in the 8 courtyard and bounces into our neighborhood. can't rest. We can't do anything. And the traffic 9 10 that it's bringing in, we have -- we don't have a centerline down. Most of our streets don't even 11 12 have sidewalks. People ride horses. 13 I mean, you know, it's a rural neighborhood. The cars that come in, it's the 40, 50 cars for 14 15 each one or a hundred for a venue for one night. 16 Our neighborhood can't take that. Our streets 17 can't take that. And if they go out at 8:00, 9:00, 18 10:00 o'clock at night, you've got kids. 19 Something's going to happen. 20 They're on go-carts. They're on four-wheelers. You know, it's a rural neighborhood 21 22 and someone's going to get hurt. Thank you. 23 HEARING MASTER FINCH: Thank you for your testimony. If you could please sign in. 24 25 Next, please. Good evening, sir.

Page 151

1 MR. COOK: Good evening. My name is W.L.
2 Sexton Cook, Jr. I've resided at 6210 36th Avenue
3 South since August of 1963. That was a year after
4 I was released from the Berlin Crisis by President
5 Kennedy.

In the past, not lately, they've had parties that start at 2:00 o'clock in the afternoon. They never shut down at midnight unless a deputy sheriff managed to go by there when we would call. The noise is so loud, I have first generation double-glazed windows.

I have -- I have to sleep in a south bed, bathroom because my bad back. My wife can't hear too much from the front bedroom, but my south bedroom I can hear it through the double-glass windows. And you can't sleep if you -- this drumming. They will play the drums -- heavy on drums.

And I expect some ethnic backlash because

I'm -- I look like a cracker, but I'm half Spanish.

I didn't speak English until I was six years old.

And I don't like their music. I grew up with Latin music. I didn't speak English until I was six. My father spoke Spanish, Italian, and English.

And it's just too much. I'm opposed to that

Page 152 rezoning. If they want to build -- build four --1 build four houses, I'm fine with that. But I don't want that Ybor City moved 200 yards south of my house. 5 That's what it's going to be because I have 6 seen big trucks there on Saturday morning unloading, and I know they ain't have zoning for 8 beer. And the building was originally a pole barn. 9 They closed it in. Did they ever get a permit to build that building? I doubt seriously. 10 HEARING MASTER FINCH: All right. That does 11 12 complete what you wanted to say? 13 MR. COOK: I can't -- I get angry because 14 it's been bull crap for years. 15 HEARING MASTER FINCH: All right. 16 you, sir. I really appreciate you coming down. Ιf 17 you could, please, sign in with the clerk's office. 18 All right. Just one last look. Anybody 19 else want to speak in opposition to this request? 20 No one online. All right. Then we'll close 21 opposition testimony. 22 Let me go back to the Planning Commission 23 just to answer the one question. 24 MS. LLANOS: Correct. Okay. So after 25 looking it up, it's on the 2040 Cost Affordable

	Page 153
1	Map. The nearest qualifying intersection is
2	Madison and 78th. That is over 10,000 feet
3	linear feet away.
4	HEARING MASTER FINCH: Away. Okay.
5	MS. LLANOS: So it's way over what we would
6	consider (unintelligible) waivers.
7	HEARING MASTER FINCH: Thank you. That's
8	the clarification I was looking for. Thank you for
9	that testimony. I appreciate it.
10	All right. So we closed opposition
11	testimony. Let me go back to the Development
12	Services. Mr. Grady, any other comments?
13	MR. GRADY: Nothing further.
14	HEARING MASTER FINCH: All right. Then
15	we'll go back to the applicant, who has five
16	minutes for rebuttal.
17	MR. PRESSMAN: How much time do we have?
18	HEARING MASTER FINCH: Five minutes for
19	rebuttal.
20	MR. PRESSMAN: Let me first well, this is
21	from the staff report. This is the Future Land Use
22	Map from the staff report. The Planning Commission
23	staff made a big point that the north part of
24	Hartford, that site is not compatible.
25	But as you can see, the tremendous amount of

Page 154 the area is Light Industrial, including the north 1 part of Hartford. And between the site and the industrial is the property owner who supports, and 4 then you have the school next door. 5 Now, the school itself is also a very 6 intensive use. Hundreds of kids coming and going twice a day. So to say that the character of it 8 is, as I took note, is residential rural, I think is drastically wrong, number one. That they're sandwiched between those two uses. 10 11 So, apparently, the area is actually much 12 different than that. We have addressed every staff 13 condition by the restrictions for use, hours, days, 14 and buffer as well as the abutting neighbors. 15 And I can tell you that what's on the record 16 as of today about Code Enforcement is much 17 different than what the two folks said. My check 18 of it today is that they were in compliant, and 19 there were a couple of earlier cases and those, as 20 I saw, were in compliance as well. 21 I pulled up the Hillsborough County 22 Sheriff's Office about calls at 6400 Hartford 23 Street, and they show none. That's a quick check 24 on my phone. I'd have to research that. 25 But as far as I can see on those calls,

Page 155 there were none on this site. There's two on 36, 1 2 the one on Madison, which are far two lower south. Do you want --4 MS. SOTO: I just want to address --5 HEARING MASTER FINCH: Sure. Give us your name first. 6 7 MS. SOTO: Oh, I'm sorry. Juana Soto. 8 The -- at midnight, my father personally is there for every event. So the turning up of the music, of cleaning until 4:00 or 5:00 in the 10 morning is not so. 11 12 As far as the building and the permit, that 13 was done with permitting. Everything -- we've owned the property since 1974. So I just wanted to 14 15 clarify that. 16 MR. PRESSMAN: So, Ms. Soto, is putting on the record that her father arrives at each event 17 18 and closes at midnight; is that correct? 19 MS. SOTO: He does. 20 MR. PRESSMAN: Have you had any --21 MS. SOTO: We stay and we clean ourselves. 22 So it's not a hired staff. No one's hired off the 23 street. Family themselves, we clean it. So 24 there's no -- my dad is a stickler about that; 25 11:00 o'clock, the music is off.

Executive Reporting Service

Page 156 And there's no beer trucks coming in and 1 2 out. We don't sell liquor. We don't have trucks coming in and out of the property. MR. PRESSMAN: With great respect to the two 4 5 residents who spoke and I do have respect for anyone that comes down here, if -- I would -- I 6 would just suggest if there was that much of an 8 issue of noise and impact -- and these folks live 9 on the other side of the school, which is very far away -- very clearly, we would have heard from 10 other neighbors and other people. And we wouldn't 11 12 have the abutting neighbors in support. Thank you. 13 HEARING MASTER FINCH: All right. Thank you for that. 14 15 With that, we'll close Rezoning 22-0702 and 16 go to the next case. 17 18 19 20 21 22 23 24 25

### EXHIBITS SUBMITTED DURING THE ZHM HEARING

SIGN-IN SHEET: RFR, (2015) DATE/TIME: 5/14/2692	ZHM PHM, LUHO HEARING MASTER: Susan Fineh  PAGE 1 OF 5
PLEASE PRINT CLE	ARLY, THIS INFORMATION WILL BE USED FOR MAILING
APPLICATION # RZ 22-0423	MAILING ADDRESS PO BOX 273417  CITY Tampa STATE FL ZIP 368 PHONE
APPLICATION# RZ 226456	PLEASE PRINT NAME David Wright  MAILING ADDRESS PO Box 273417  CITY Tampa STATE FL ZIP 3368PHONE (813) 230-747
APPLICATION# RZ18-6798	MAILING ADDRESS 401 E Jacky 50  CITY 1/14 STATE PZ ZIP 3361 PHONE
APPLICATION# RZ 18-0798	MAILING ADDRESS PO BOX 1115  CITY STATE F1 ZIP 33575 PHONE 813.812.9760
APPLICATION# RZ 18-0798	NAME WICLIAM BREDGEARE  MAILING ADDRESS 109 2 <sup>NJ</sup> ST NW  CITY RUSKIN STATE FT ZIP 3>5 20 PHONE 917-617-700
APPLICATION#  RZQG-1257	MAILING ADDRESS / E Kenve by Ble/ Sac 3700 Tomped  CITY TAM DU STATE FL ZIP 3500 PHONE S. 22.27  8421

LUHO
HEARING MASTER: Sugan Finch
PAGE 2 OF 5 SIGN-IN SHEET: RFR, ZHM PHM, LUHO DATE/TIME: 5/16/2622 PLEASE PRINT CLEARLY, THIS INFORMATION WILL BE USED FOR MAILING **APPLICATION #** MAILING ADDRESS 10408 Blooming dal Auchue CITY Riverview STATE ZIP 375 PHONE 813-309-661 PLEASE PRINT LUKE LIROT **APPLICATION #** R Z 20-125 MAILING ADDRESS 2240 BELLENIR RD. "190 CITY CLEARWATER STATE FL ZIP 33764 PHONE 727'536.2100 PLEASE PRINT **APPLICATION #** NAME MAILING ADDRESS STATE FL ZIP 33908 HONE (239)560-5864 **APPLICATION #** NAME RAM A. CALCO IR. MAILING ADDRESS 18422 SWAN LAKE 1 Dr. 20-1253 CITY LUT 2 STATE FL ZIB35/9 PHONE 813 '50 PLEASE PRINT JAY A. Muffly **APPLICATION #** RZ 26-1253 MAILING ADDRESS 107 STH AVE CITY LUTZ STATE FL ZIP 3354 PHONE 949-2224 **APPLICATION #** RZ 28-1257 MAILING ADDRESS 505 012 Grove Da CITY Luta STATE ZIP 33548 PHONE 813-949

SIGN-IN SHEET: RFR, ZHM. PHM, LUHO DATE/TIME: 5/14/2022 HEARING MASTER: SUSAN FINCH					
PLEASE PRINT CLEARLY, THIS INFORMATION WILL BE USED FOR MAILING					
APPLICATION #	PLEASE PRINT NAME Isabelle albert				
RZ 22-6586	MAILING ADDRESS 1000 Washley Dr. Suite 900				
	CITY Tempe STATE PC ZIP 33 629 PHONE 813 331 0976				
APPLICATION#	PLEASE PRINT NAME  ATOM Breickente				
RZ 22-8498	MAILING ADDRESS 4477 W. / GENNERS BUD				
	CITY AM PA STATE ZIP 336 PHONE (P17) 229-7200				
APPLICATION#	PLEASE PRINT COLD KINSSIMUS				
RZ 22-6697	MAILING ADDRESS DO DAT Aug. # 451				
	CITY The Pole STATE To ZIP 3770/PHONE SOUR-				
APPLICATION #	NAME Suckerser				
12 22-649	MAILING ADDRESS 4427 J. KENNEDT BLUD				
	CITY AMPA STATE ZIP 376° PHONE (813)229-?>				
APPLICATION #	PLEASE PRINT TOWN MARP UE				
RZ 22-0699	MAILING ADDRESS / Z 40/ Aust ZAul				
	CITY Then 2/05/55 ATE TIZIP PHONE 6/3				
APPLICATION#	PLEASE PRINT Juana SO+0				
KZ 220102	MAILING ADDRESS 4103 N. Herbana Aul				
	CITY TOC STATE PLONE & 33.447				

SIGN-IN SHEET: RFR, ZHM PHM, LUHO
DATE/TIME: 5/W/2622 HEARING MASTER: Sugan Finch

PLEASE PRINT CLE	PLEASE PRINT CLEARLY, THIS INFORMATION WILL BE USED FOR MAILING				
APPLICATION #	PLEASE PRINT DOUBLE TO SURE OF				
RZ-22-676.	MAILING ADDRESS 200 14 14 5. #456  CITY F. Pele STATE (4 ZIP 374 PHONE 404 7 76				
	· ·				
RZ 22-6762	MAILING ADDRESS LOLO - 36TH ALL SU-				
	CITY   STATE   ZIP 369 PHONE 813-215-1154				
APPLICATION#  RZ 22-6762	PLEASE PRINT NAME W.L Sexter Cook Tr				
16.2	MAILING ADDRESS 6210 36 Thur So				
	CITY Tame STATE EL ZIP 3419 PHONE PROSE				
APPLICATION# RZ 22-0439	NAME DAVIS M. Smith				
1 1 22 00	MAILING ADDRESS 401 E. Julison Strol St. 2100				
	CITY Imp STATE F/ ZIP 3360) PHONE 8/3 225-50/				
APPLICATION #	PLEASE PRINT NAME JESSICA ICEMAN				
07 27-0439	MAILING ADDRESS 401 Fast Jackson St # 21W				
	CITY Tampa STATE FL ZIP 3360ZPHONE 813-222-300				
APPLICATION #	PLEASE PRINT MALL MOLL				
RZ 22-6441	MAILING ADDRESS 325 5 RW				
	CITY Janpa STATE T ZIP ZIP PHONE				

SIGN-IN SHEET: RFR, ZHM PHM, LUHO DATE/TIME: 5/14/2122 HEARIN LUHO
HEARING MASTER: SUSAn Finch

PAGE 5 OF 5 **PLEASE** PRINT CLEARLY. THIS INFORMATION WILL BE USED FOR MAILING **APPLICATION #** NAME TODD AMADEN R7 22-8441 MAILING ADDRESS 8515 Parm KIVED \_\_\_STATE FL ZIP33419 PHONE 421 - 784 PLEASE PRINT **APPLICATION #** MAILING ADDRESS 3923 Coconut Palm Dr: R7 22 6441 \_\_state <del>/ <</del> zip \_\_\_\_phone PLEASE PRINT GROWN **APPLICATION #** R> 22-8441 MAILING ADDRESS 12916 Para Rd STATE ZIP 33675 PHONE PLEASE PRINT **APPLICATION #** NAME . RZ 22-8441 \_ STATE FL ZIP 33635PHONE 542-838) PLEASE PRINT NAME Kum' Cer held **APPLICATION #** MAILING ADDRESS 101 E Komery 18hd Ste 3700 CITY THYPH STATE FL ZIBBGOZ PHONES 13-227842 PLEASE PRINT **APPLICATION #** NAME \_\_\_ 22-6452 MAILING ADDRESS 3816 CITY Tampa STATE FL ZIP 33624 PHONE (813) 394-099 HEARING TYPE: ZHM, PHM, VRH, LUHO DATE: <u>5/16/2022</u>

HEARING MASTER: Susan Finch PAGE: 1 OF 1

APPLICATION #	SUBMITTED BY	EXHIBITS SUBMITTED	HRG. MASTER YES OR NO
MM 22-0452	Brian Grady	1. Revised Staff Report	Yes (copy)
MM 22-0452	Kami Corbett	2. Applicant Presentation Packet	No
RZ 22-0439	Brian Grady	1. Revised Staff Report	Yes (copy)
RZ 22-0439	Jessica Icerman	2. Applicant Presentation Packet	Yes (copy)
RZ 18-0798	Brian Grady	1. Revised Staff Report	Yes (copy)
RZ 18-0798	Mark Bentley	2. Applicant Presentation Packet	Yes (copy)
RZ 18-0798	Sandy Council	3. Opposition Presentation Packet	No
RZ 20-1253	Kami Corbett	1. Applicant Presentation Packet	No
RZ 20-1253	Dr. Dale Merryman	2. Applicant Presentation Packet	No
RZ 20-1253	Sam Calco	3. Opposition Presentation Packet	No
RZ 20-1253	Jay A. Muffly	4. Opposition Presentation Packet	No
RZ 20-1253	Susan Guess	5. Opposition Presentation Packet	No
RZ 20-1253	Christopher Capkovic	6. Opposition Presentation Packet	No
RZ 22-0580	Isabelle Albert	1. Applicant Presentation Packet	No
RZ 22-0697	Todd Pressman	1. Applicant Presentation Packet	No
RZ 22-0702	Todd Pressman	1. Applicant Presentation Packet	No
RZ 22-0441	William Molloy	1. Applicant Presentation Packet	No
RZ 22-0441	Susan Martin	2. Opposition Presentation Packet	No

### MAY 16, 2022 - ZONING HEARING MASTER

The Zoning Hearing Master (ZHM), Hillsborough County, Florida, met in Regular Meeting, scheduled for Monday, May 16, 2022, at 6:00 p.m., held virtually.

Susan Finch, ZHM, calls the meeting to order and leads in the pledge of allegiance to the flag.

### A. WITHDRAWALS AND CONTINUANCES

Brian Grady, Development Services, introduces staff and reviews changes/withdrawals/continuances.

### C.1. RZ 22-0423

Brian Grady, Development Services, calls RZ 22-0423.

David Wright, applicant rep, requests continuance for RZ 22-0423.

Susan Finch, ZHM, calls proponents/opponents/grants continuance for RZ 22-0423.

### C.2. RZ 22-0456

Brian Grady, Development Services, calls RZ 22-0456.

David Wright, applicant rep, requests continuance for RZ 22-0456.

Susan Finch, ZHM, calls proponents/opponents/grants continuance for RZ 22-0456.

Brian Grady, Development Services, continues changes/withdrawals/continuances.

Susan Finch, ZHM, overview of ZHM process.

Senior Assistant County Attorney Cameron Clark overview of oral argument/ZHM process.

Susan Finch, ZHM, Oath.

Brian Grady, Development Services, introduces staff.

### B. REMANDS

### B.1. RZ 18-0798

- Brian Grady, Development Services, calls RZ 18-0798.
- Mark Bentley, applicant rep, presents testimony.
- Susan Finch, ZHM, questions to applicant rep.
- Mark Bentley, applicant rep, answers ZHM questions.
- Susan Finch, ZHM, questions to applicant rep.
- Mark Bentley, applicant rep, answers ZHM questions.
- Brian Grady, Development Services, staff report.
- Susan Finch, ZHM, questions to Development Services.
- Brian Grady, Development Services, answers ZHM questions.
- Karla Llanos, Planning Commission, staff report.
- Susan Finch, ZHM, calls proponents/opponents.
- Sandy Council, opponent, provides testimony
- William Bredbenner, opponent, provides testimony.
- Susan Finch, ZHM, calls Development Services/applicant rebuttal.
- Mark Bentley, applicant rep, gives rebuttal.
- Susan Finch, ZHM, questions to applicant rep.
- Mark Bentley, applicant rep, answers ZHM questions.
- Susan Finch, ZHM, questions to Development Services.
- Brian Grady, Development Services, answers.
- Susan Finch, ZHM, calls applicant rebuttal/closes RZ 18-0798.

### B.2. RZ 20-1253

- Brian Grady, Development Services, calls RZ 20-1253.
- Kami Corbett, applicant rep, presents testimony.
- Dr. Dale Meryman, applicant rep, presents testimony.
- Susan Finch, ZHM, questions to applicant rep
- Dr. Dale Meryman, answers ZHM questions.
- Kami Corbett, applicant rep, continues testimony.
- Brian Grady, Development Services, staff report.
- Karla Llanos, Planning Commission, staff report.
- Susan Finch, ZHM, calls proponents/opponents.
- Luke Lirot, opponent, provides testimony
- Max Forgey, opponent, provides testimony.
- Sam Calco, opponent, provides testimony.
- Jay A. Muffly, opponent, provides testimony.
- Susan Guess, opponent, provides testimony.
- Sam Calco, opponent, continues testimony.
- Kami Corbett, applicant rep, questions to opponent.
- Susan Guess, opponent, answers applicant rep questions.
- Kami Corbett, applicant rep, provides rebuttal.
- Dr. Dale Merryman, applicant rep, provides rebuttal.
- Kami Corbett, applicant rep, continues rebuttal.
- Susan Finch, ZHM, closes RZ 20-1253.

### C. REZONING STANDARD (RZ-STD):

### C.3. RZ 22-0580

- Brian Grady, Development Services, calls RZ 22-0580.
- Isabelle Albert, applicant rep, presents testimony.
- Isis Brown, Development Services, staff report.
- Exarla Llanos, Planning Commission, staff report.
- Susan Finch, ZHM, calls proponents/opponents/Development Services/applicant rebuttal/closes RZ 22-0580.

### C.4. RZ 22-0690

- Brian Grady, Development Services, calls RZ 22-0690.
- Clayton Bricklemyer, applicant rep, presents testimony.
- ☑ Isis Brown, Development Services, staff report.
- Karla Llanos, Planning Commission, staff report.
- Susan Finch, ZHM, calls proponents/opponents/Development Services/applicant rebuttal/closes RZ 22-0690.

### C.5. RZ 22-0697

- Brian Grady, Development Services, calls RZ 22-0697.
- Todd Pressman, applicant rep, presents testimony.
- Chris Grandlienard, Development Services, staff report.
- Karla Llanos, Planning Commission, staff report.
- Susan Finch, ZHM, calls proponents/opponents/Development Services/applicant rebuttal/closes RZ 22-0697.

### C.6. RZ 22-0699

- Brian Grady, Development Services, calls RZ 22-0699.
- Clayton Bricklemyer, applicant rep, presents testimony.
- Isis Brown, Development Services, staff report.
- Karla Llanos, Planning Commission, staff report.
- Susan Finch, ZHM, calls proponents/opponents/closes RZ 22-0699.
- Susan Finch, ZHM, reopens RZ 22-0699.
- Deff Marple, opponent, provides testimony.
- Susan Finch, ZHM, questions to opponent.
- Deff Marple, opponent, answers ZHM questions.
- Clayton Bricklemyer, applicant rep, provides rebuttal.
- Susan Finch, ZHM, questions to applicant rep.
- Clayton Bricklemyer, applicant rep, answers ZHM questions and continues rebuttal.
- Susan Finch, ZHM, closes RZ 22-0699.
- Susan Finch, ZHM, calls break.
- Susan Finch, ZHM, resumes meeting.

### C.7. RZ 22-0702

- Brian Grady, Development Services, calls RZ 22-0702.
- Susan Finch, ZHM, Oath.
- Todd Pressman, applicant rep, presents testimony.
- Susan Finch, ZHM, questions to applicant rep.
- Todd Pressman, applicant rep, answers ZHM questions and continues testimony.

- Susan Finch, ZHM, questions to applicant rep.
- Todd Pressman, applicant rep, answers ZHM questions and continues testimony.
- Susan Finch, ZHM, questions to applicant rep.
- Juana Soto, applicant rep, answers ZHM questions
- Todd Pressman, applicant rep, continues testimony.
- Susan Finch, ZHM, questions to applicant rep.
- Todd Pressman, applicant rep, answers ZHM questions and continues testimony.
- Chris Grandlienard, Development Services, staff report.
- Susan Finch, ZHM, questions to Development Services.
- Chris Grandlienard, Development Services, answers ZHM questions.
- Karla Llanos, Planning Commission, staff report.
- Susan Finch, ZHM, questions to Planning Commission.
- Exarla Llanos, Planning Commission, answers ZHM questions.
- Susan Finch, ZHM, questions to Planning Commission.
- Exarla Llanos, Planning Commission, answers ZHM questions.
- Susan Finch, ZHM, calls proponents/opponents.
- Thelma Fernandez, opponent, provides testimony.
- W. L. Saxton Cook Jr., opponent, provides testimony.
- Exarla Llanos, Planning Commission, answers ZHM questions.
- Susan Finch, ZHM, calls Development Services/applicant rebuttal.
- Todd Pressman, applicant rep, provides rebuttal.

- Juana Soto, applicant, provides rebuttal.
- Susan Finch, ZHM, closes RZ 22-0702.
- D. REZONING-PLANNED DEVELOPMENT (RZ-PD) & MAJOR MODIFICATION (MM):

### D.1. RZ 22-0439

- Brian Grady, Development Services, calls RZ 22-0439.
- Dessica Icerman, applicant rep, provides testimony.
- David M. Smith, applicant rep, provides testimony
- Susan Finch, ZHM, questions to applicant rep.
- David M. Smith, applicant rep, answers ZHM questions.
- Israel Monsanto, Development Services, staff report.
- Susan Finch, ZHM, questions to Development Services.
- Israel Monsanto, Development Services, answers ZHM questions.
- Karla Llanos, Planning Commission, staff report.
- Susan Finch, ZHM, calls proponents/opponents/Development Services/applicant rebuttal.
- Dessica Icerman, applicant rep, provides rebuttal.
- Susan Finch, ZHM, questions to applicant rep.
- Dessica Icerman, applicant rep, answers ZHM questions.
- Susan Finch, ZHM, closes RZ 22-0439.

### D.2. RZ 22-0441

- Brian Grady, Development Services, calls RZ 22-0441.
- Susan Finch, ZHM, Oath.
- William Molloy, applicant rep, presents testimony.

- Susan Finch, ZHM, questions to applicant rep
- William Molloy, applicant rep, answers ZHM questions and continues testimony.
- Todd Amaden, applicant rep, provides testimony.
- William Molloy, applicant rep, continues testimony
- Palex Azan, applicant rep, provides testimony.
- William Molloy, applicant rep, continues testimony.
- Michelle Heinrich, Development Services, staff report.
- Exarla Llanos, Planning Commission, staff report.
- Susan Finch, ZHM, calls proponents/opponents.
- Gerod Vernon, opponent, presents testimony.
- Susan Martin, opponent, presents testimony.
- Susan Finch, ZHM, calls Development Service/applicant rebuttal.
- William Malloy, applicant rep, provides rebuttal.
- Susan Finch, ZHM, closes RZ 22-0441.

### D.3. MM 22-0452

- Brian Grady, Development Services, calls MM 22-0452.
- Kami Corbett, applicant rep, presents testimony.
- Susan Finch, ZHM, questions to applicant rep.
- Kami Corbett, applicant rep, answers ZHM questions.
- Timothy Lampkin, Development Services, staff report.
- Karla Llanos, Planning Commission, staff report.
- Susan Finch, ZHM, calls proponents/opponents/Development Services

- Susan Finch, ZHM, questions to Development Services.
- Timothy Lampkin, Development Services, answers ZHM questions.
- Kami Corbett, applicant rep, provides rebuttal.
- Dallas Evans, applicant rep, provides rebuttal.
- Susan Finch, ZHM, closes MM 22-0452.

### ADJOURNMENT

Susan Finch, ZHM, adjourns meeting.

Application No. R2 22 0702

Name: 104 Pre 15 man

Entered at Public Hearing: ZHM

Exhibit # Date: 5/16/2222

RZ-STD-0702


ASC-1 to CN

SMU-6

USTRIAL


SITE

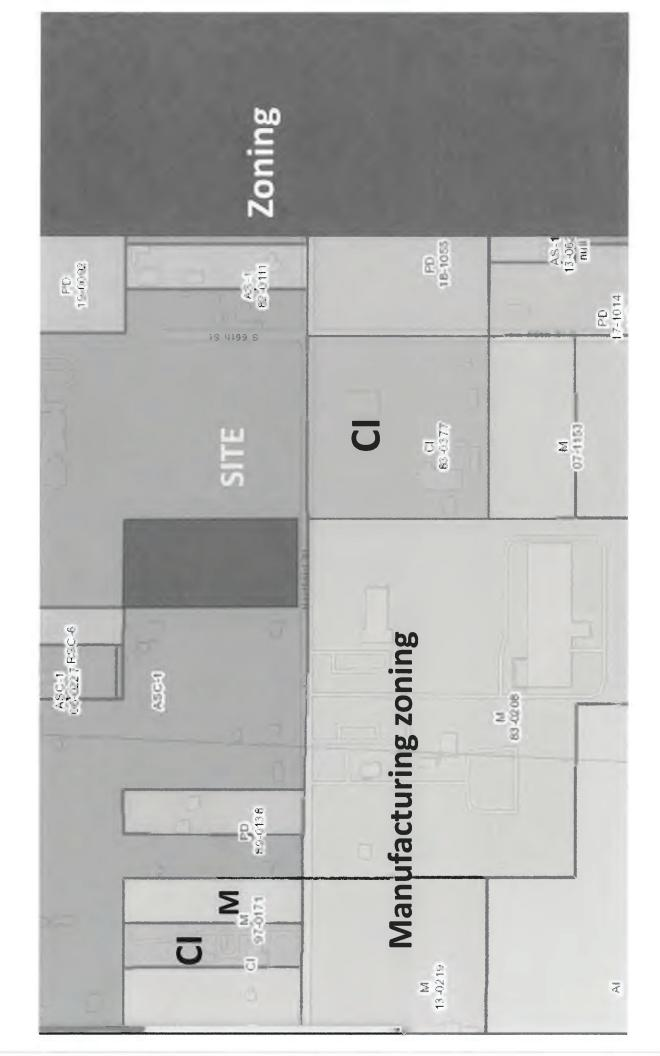












Future Land Use categories 9-NWS 9-0MS 8 MG 48 POP LIGHT INDUSTRIAL

**4.61** acre lot

ASC-1 to CN-R

## RESTRICTIONS:

- 1) The use is restricted to an outdoor and indoor venue/banquet/reception use facility
- 2) Events on the property will only occur on Friday, Saturday and Sunday. Friday events would only occur after school hours.

## ...Restrictions


- the entire property, must remain in place. 3) The existing fence of which surrounds
- 4) Events are between 4 PM and midnight, other than setting up the event and cleaning up the event



School







# **Abutting Neighbor Support**

## SUPPORT C C

## Hillsborough County Rezoning Application 22-0702, 6400 Hartford Street Letter of Support

application 21-0702. As an abutting property owner, we are supportive of the Please accept this letter as a communication of support in regard to zoning banquet/indoor & outdoor venue/event reception facility as proposed.

Thank you.

TS ACI Reyre

Address, Street, City and State

Address

Sate

## Hillsborough County Rezoning Application 22-0702, 6400 Hartford Street Letter of Support

application 21-0702. As an abutting property owner, we are supportive of the Please accept this letter as a communication of support in regard to zoning banquet/indoor & outdoor venue/event reception facility as proposed.

Thank you.

Antonio Garcia Reyes X Lorge (UC)

Name/Property Owner

6211 36th Are S. Tampa F133019

Address, Street, City and State

Gall 36th Ares,

conne

Sistaga

Date

Locational Waiver addressed by geographical and operational elements that provide compatibility:

- Great buffering, fencing

Restrictions; use & infrequent operational times

Orientation of school

- Widespread nature of the area

Intensive uses and zoning in immediately located

# Staff's Main Concerns:

- Compatibility with residential to the West & North. Documented their support
- Noise emanating from the site to the school Documented no school hour activity





























































## PARTY OF RECORD



#### **Additional / Revised Information Sheet**

	Office Use Only	
Application Number: 22-0702	Received Date:	Received By:

The following form is required when submitted changes for any application that was previously submitted. A cover letter

project size the cover lette	ing a summary of the changes and/or additional r must list any new folio number(s) added. Additi ditional/revised documents being submitted wit	onally, the second page of this form must be	
Application Number:	702 Applicant's Name:	Rodriguez/Pressman, agent	
Reviewing Planner's Name	Grandlienard :	5.4.22 Date:	
Application Type:  Planned Development (	(PD)	e (PRS) 🗵 Standard Rezoning (RZ)	
☐ Variance (VAR)	Development of Regional Impact (DRI)	☐ Major Modification (MM)	
Special Use (SU)	Conditional Use (CU)	Other	
Current Hearing Date (if ap	pplicable):		
Will this revision add land t If "Yes" is checked on the ab	result in a new hearing date as all reviews will be	th $st$ on the next page.	
Email this forn	n along with all submittal items indicated on ZoningIntake-DSD@hcflgov.ne		
titled according to its cont	nat and minimum resolution of 300 dpi. Each ite tents. All items should be submitted in one email ne. Maximum attachment(s) size is 15 MB.	•	
For additional help and	submittal questions, please call (813) 277-1633 o	or email ZoningIntake-DSD@hcflgov.net.	
	ribed above are the only changes that have been submission and certification.	made to the submission. Any further changes	
	/ null har	5.4.22	
	Signature	Date	



#### Identification of Sensitive/Protected Information and Acknowledgement of Public Records

Pursuant to <u>Chapter 119 Florida Statutes</u>, all information submitted to Development Services is considered public record and open to inspection by the public. Certain information may be considered sensitive or protected information which may be excluded from this provision. Sensitive/protected information may include, but is not limited to, documents such as medical records, income tax returns, death certificates, bank statements, and documents containing social security numbers. While all efforts will be taken to ensure the security of protected information, certain specified information, such as addresses of exempt parcels, may need to be disclosed as part of the public hearing process for select applications.

Additionally, parcels exempt under <u>Florida Statutes §119.071(4)</u> will need to contact <u>Hillsborough County</u> <u>Development Services</u> to obtain a release of exempt parcel information.

=	eking an exemption from public o Chapter 119 FS?	scrutiny of selected information submitted with your application  No
I hereby co	nfirm that the material submitte Includes sensitive and/or prote	
_	Type of information included ar	
×	Does not include sensitive and/	or protected information.
Please note: S	ensitive/protected information will not be a	ccepted/requested unless it is required for the processing of the application.
the data be	eing held from public view. Also	will be reviewed to determine if the applicant can be processed with by signing this form I acknowledge that any and all information in the not required by law to be protected.
Signature:	(Must be signe	d by applicant or authorized representative)
Intake Staff	f Signature:	Date:



#### Additional / Revised Information Sheet

Please indicate below which revised/additional items are being submitted with this form.

Incl	luded	Submittal Item	
1		Cover Letter*+ If adding or removing land from the project site, the final list of folios must be included	
2		Revised Application Form*+	
3		Copy of Current Deed* Must be provided for any new folio(s) being added	
4		Affidavit to Authorize Agent* (If Applicable) Must be provided for any new folio(s) being added	
5		Sunbiz Form* (If Applicable) Must be provided for any new folio(s) being added	
6		Property Information Sheet*+	
7		Legal Description of the Subject Site*+	
8		Close Proximity Property Owners List*+	
9		<b>Site Plan*+</b> All changes on the site plan must be listed in detail in the Cover Letter.	
10		Survey	
11		Wet Zone Survey	
12		General Development Plan	
13		Project Description/Written Statement	
14		Design Exception and Administrative Variance requests/approvals	
15		Variance Criteria Response	
16		Copy of Code Enforcement or Building Violation	
17		Transportation Analysis	
18		Sign-off form	
19	$\boxtimes$	Other Documents (please describe):	
		2 abutting neighbors support letters	

<sup>\*</sup>Revised documents required when adding land to the project site. Other revised documents may be requested by the planner reviewing the application.

<sup>\*</sup>Required documents required when removing land from the project site. Other revised documents may be requested by the planner reviewing the application.

#### Letter of Support Hillsborough County Rezoning Application 22-0702, 6400 Hartford Street

Please accept this letter as a communication of support in regard to zoning application 21-0702. As an abutting property owner, we are supportive of the banquet/indoor & outdoor venue/event reception facility as proposed.

Thank you.

Date

Antonio Garcia Reyes X Jorge DC-YG Name/Property Owner

LO211 36<sup>th</sup> Aue S. Tampa F133619

Address, Street, City and State

LO211 36<sup>th</sup> Aue S.

Address

51312022

### Letter of Support Hillsborough County Rezoning Application 22-0702, 6400 Hartford Street

Please accept this letter as a communication of support in regard to zoning application 21-0702. As an abutting property owner, we are supportive of the banquet/indoor & outdoor venue/event reception facility as proposed.

Name/Property Owner	
SRB6 36 AUE S TAMPA F Address, Street, City and State	/ 336(9
Address	
5/1/22 Date	

Thank you.