Rezoning A	pplication:	PD 22-0682		Hillsborough
Zoning Hearing	Master Date:	June 13, 2022		Hillsborough County Florida
BOCC Land Use	Meeting Date:	August 25, 2022		Development Services Department
1.0 APPLICATIO	N SUMMARY		1004	
Applicant:	Falcone & Associa	tes, LLC		
FLU Category:	CMU-12		RSC 6	
Service Area:	Urban		RDC-12 BE	
Site Acreage:	Approximately 17	acres	Risce	
Community Plan Area:	East Lake/Orient P	ark	RSC-6	
Overlay:	None		RSC-6	

Introduction Summary:

The applicant seeks to develop an approximately 17-acre unified development consisting of a 264-unit apartment complex, an additional four "carriage apartment" units, and a 3.73-acre publicly accessible privately owned park with amenities.

The property consists of a 15.67-acre portion zoned PD 06-0468, which is currently limited to 180 townhome units with conditions pursuant to PD 06-0468. This development wrapped around an approximate 1.33-acre, AS-0.4 (Agricultural, Single-Family Estate) zoning. The AS-0.4 property is developed with a single-family dwelling.

Zoning:	Existi	Proposed	
District(s)	PD 06-0468	AS-0.4	PD 22-0682
Typical General Use(s)	Townhomes	Single-Family Residential/Agricultural	Multifamily with Park
Acreage	15.67 acres	1.33 acres	17 acres
Density/Intensity	±11.49 du/ac.	1 du/2.5 ac.	20 du/ac. 8.1 ac. (flex area) 12 du/ac. 8.9 ac.
Mathematical Maximum*	180 Townhomes (PD)	1 dwelling	268 MF dwellings

*number represents a pre-development approximation

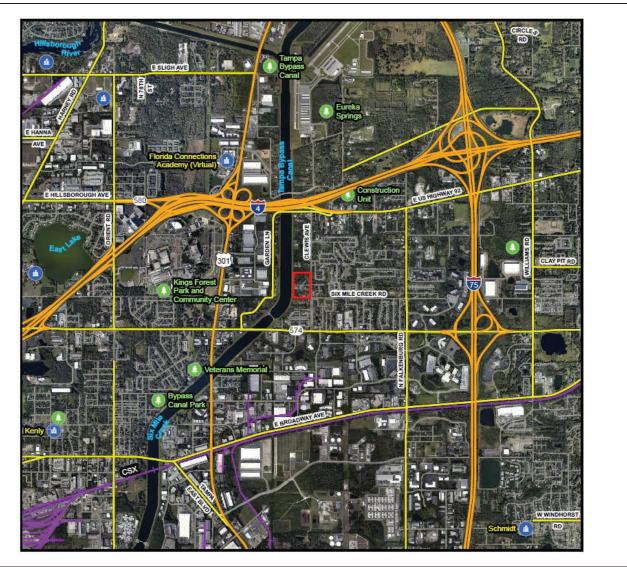
Development Standards:		Existing		Proposed
District(s)	PD 06-0468		AS-0.4	PD 22-0682
Setbacks/Buffering and Screening	20' setback. Structures over 20' not subject to increased setbacks.		50' front 25' side 50' rear	Side/Rear/Front: 20' Buffer / Type "B" Buffer Building Setbacks: 50'
Height 45' (35' adj folio 4048			50'	Up to 45'
Additional Information:				
PD Variation(s)		None requested as part of this application		
Waiver(s) to the Land Develo	None Requested			

APPLICATION NUMBER:	PD 22-0682	
ZHM HEARING DATE:	June 13, 2022	
BOCC LUM MEETING DATE:	August 25, 2022	Case Reviewer: Tim Lampkin, AICP

Planning Commission Recommendation:	Development Services Recommendation:
Consistent with conditions	Supportable

2.0 LAND USE MAP SET AND SUMMARY DATA

2.1 Vicinity Map



Context of Surrounding Area:

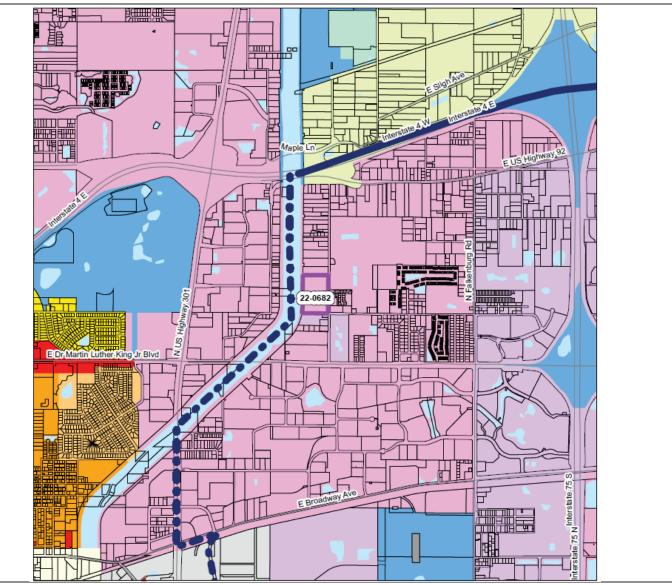
The site is located in the East Lake/Orient Park community on the west side of Clewis Avenue. The surrounding area is predominantly a mixture of single and multi-family residential, with a mobile home park to the northeast. The Hillsborough River bypass canal is located immediately to the west of the subject site.

The site is within close proximity to Sabal Park, an employment center and is within the Interstate 75 corridor, which encourages urban level intensities. Transit service is provided along Dr. Martin Luther King, Jr. Blvd. connecting this site with the Brandon Mall.

ZHM HEARING DATE: June 13, 2022

BOCC LUM MEETING DATE: August 25, 2022

2.2 Future Land Use Map



Subject Site Future Land Use Category:	CMU-12 (Community Mixed Use -12)
Maximum Density/F.A.R.:	20 dwelling per acre (CMU-12)
Typical Uses:	Typical uses in the CMU-12 include residential, community scale retail commercial, office uses, research corporate park uses, light industrial multi- purpose and clustered residential and mixed-use projects at appropriate locations.

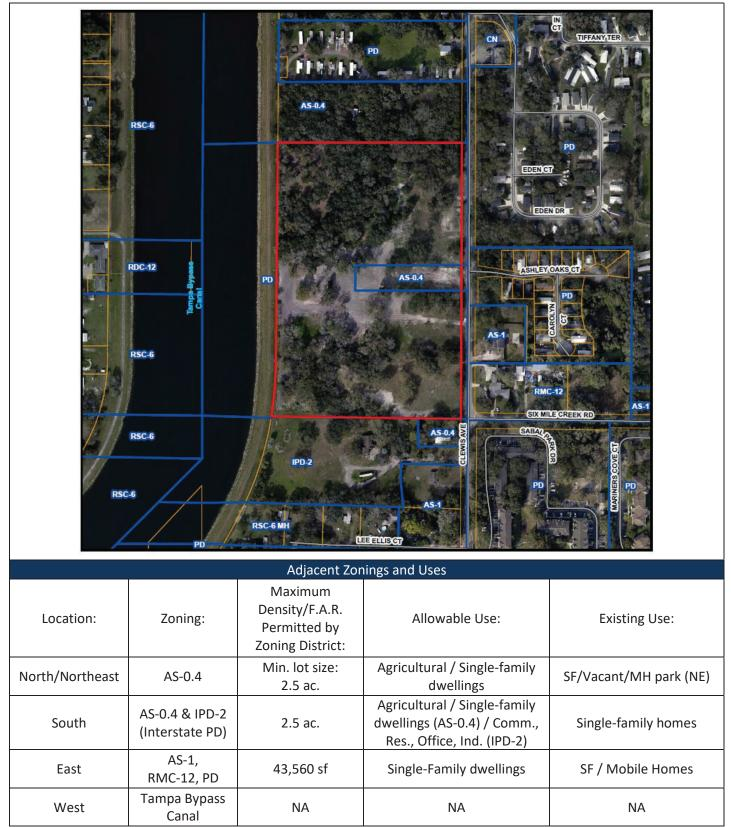
Т

BOCC LUM MEETING DATE: Augus

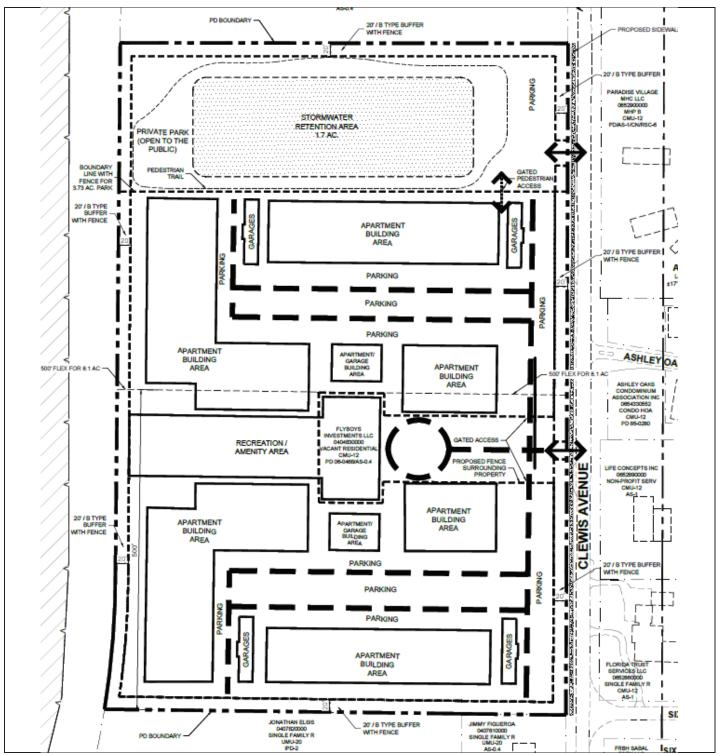
June 13, 2022 August 25, 2022

Case Reviewer: Tim Lampkin, AICP

2.3 Immediate Area Map



2.4 Proposed Site Plan (partial provided below for size and orientation purposes. See Section 8.0 for full site plan)



APPLICATION NUMBER:	PD 22-0682	
ZHM HEARING DATE:	June 13, 2022	
BOCC LUM MEETING DATE:	August 25, 2022	Case Reviewer: Tim Lampkin, AICP

3.0 TRANSPORTATION SUMMARY (FULL TRANSPORTATION REPORT IN SECTION 9 OF STAFF REPORT)

Adjoining Roadways (check if applicable)					
Road Name	Classification	Current Conditions	Select Future Improvements		
Clewis Ave.	County Local - Rural	2 Lanes ⊠Substandard Road □Sufficient ROW Width	 Corridor Preservation Plan Site Access Improvements Substandard Road Improvements Other 		

Project Trip Generation Not applicable for this request					
	Average Annual Daily Trips	A.M. Peak Hour Trips	P.M. Peak Hour Trips		
Existing	1,327	84	102		
Proposed	1,461	96	118		
Difference (+/-)	+134	+12	+16		

*Trips reported are based on net new external trips unless otherwise noted.

Connectivity and Cross Access Not applicable for this request					
Project Boundary	Primary Access	Additional Connectivity/Access	Cross Access	Finding	
North		None	None	Meets LDC	
South		None	None	Meets LDC	
East	Х	None	None	Meets LDC	
West		None	None	Meets LDC	
Notes:					

Design Exception/Administrative Variance				
Road Name/Nature of Request Type Finding				
Clewis Ave/Substandard Roadway Design Exception Requested Approvable				
	Choose an item.	Choose an item.		
Notes:				

4.0 Additional Site Information & Agency Comments Summary				
Transportation	Conditions Requested	Additional Information/Comments		
□ Design Exception/Adm. Variance Requested ☑ Off-Site Improvements Provided	□ Yes □N/A ⊠ No	⊠ Yes □ No	See report.	

4.0 ADDITIONAL SITE INFORMATION & AGENCY COMMENTS SUMMARY

INFORMATION/REVIEWING AGENCY

INFORMATION/REVIEWING AGENCI				
Environmental:	Comments Received	Objections	Conditions Requested	Additional Information/Comments
Environmental Protection Commission	⊠ Yes □ No	□ Yes ⊠ No	⊠ Yes □ No	EPC staff may identify other legitimate concerns at any time prior to final project approval.
Natural Resources	⊠ Yes □ No	□ Yes ⊠ No	⊠ Yes □ No	
Conservation & Environ. Lands Mgmt.	⊠ Yes □ No	□ Yes ⊠ No	□ Yes ⊠ No	
Check if Applicable:	🛛 Potable W	Vater Wellfield Pro	tection Area	
Wetlands/Other Surface Waters	🗆 Significan	t Wildlife Habitat		
\Box Use of Environmentally Sensitive Land	🗌 Coastal H	igh Hazard Area		
Credit	🗆 Urban/Su	burban/Rural Scer	nic Corridor	
☑ Wellhead Protection Area	🗌 Adjacent	to ELAPP property		
\Box Surface Water Resource Protection Area	\Box Other			
Public Facilities:	Comments Received	Objections	Conditions Requested	Additional Information/Comments
Transportation Design Exc./Adm. Variance Requested Off-site Improvements Provided 	⊠ Yes □ No	□ Yes ⊠ No	⊠ Yes □ No	
Service Area/ Water & Wastewater	⊠ Yes □ No	□ Yes ⊠ No	⊠ Yes □ No	
Hillsborough County School Board Adequate ⊠ K-5 ⊠6-8 ⊠9-12 □N/A Inadequate □ K-5 □6-8 □9-12 □N/A	⊠ Yes □ No	□ Yes ⊠ No	□ Yes ⊠ No	This is an analysis for adequate facilities only and is NOT a determination of school concurrency. A school concurrency review will be issued PRIOR TO preliminary plat or site plan approval.
Impact/Mobility Fees (Fee estimate is based on a 1,200 square foo Mobility: \$5,995 * 268 units = \$1,606,660 Parks: \$1,555 * 268 units = \$416,740 School: \$3,891 * 268 units = \$1,042,788 Fire: \$249 * 268 units = \$66,732 Total Multi-Family (1-2 story) = \$3,132,920	t, Multi-Family	units 1-2 story)		

AFFLICATION NOWIDEN. FD 22-0002				
ZHM HEARING DATE:June 13, 2022BOCC LUM MEETING DATE:August 25, 2022	Case Reviewer: Tim Lampkin, AICP			
Comprehensive Plan:	Comments Received	Findings	Conditions Requested	Additional Information/Comments
Planning Commission				
□ Meets Locational Criteria □N/A	□ Yes	□ Inconsistent	□ Yes	
Locational Criteria Waiver Requested		Consistent	🖾 No	
□ Minimum Density Met □ N/A				

5.0 IMPLEMENTATION RECOMMENDATIONS

DD 33 0691

5.1 Compatibility

The site is located in the East Lake/Orient Park community on the west side of Clewis Avenue. The surrounding area is predominantly a mixture of single and multi-family residential, with a mobile home park to the northeast. The Hillsborough River bypass canal is located immediately to the west of the subject site.

The request is to develop an approximately 17-acre unified development consisting of a 264-unit apartment complex, an additional four "carriage apartment" units, and a 3.73-acre publicly accessible privately owned park with amenities. The park will be owned and maintained by the multi-family apartment complex. The applicant requests to rezone the site to PD to develop a maximum of 268 multi-family dwelling units and a publicly accessible park.

The subject site is surrounded by CMU-12 to the north, east and west, and Urban Mixed Use-20 (UMU-20) to the south. The request includes a flex of the Urban Mixed Use-20 (UMU-20) Future Land Use designation to the south (8.1 acres). The proposal is consistent with the Flex Provision Policies 7.2 and 7.3. The applicant is proposing a density of 268 units, which is approximately 15.7 dwelling units per acre. The request includes a 500' flex of the UMU-20 to the south which is 8.1 acres. The proposed density utilizing the flex provision is consistent with the intended density for the CMU-12. The density calculations are as follows:

- 12 du/acre x 8.9 acres of CMU-12 = 106 units
- 20 du/acre x 8.1 acres of UMU-20 = 162 units
- Total of 268 residential units

Pursuant to Section 6.06.06, addressing compatibility with the adjacent residential the applicant has proposed a 20-foot buffer with Type B screening surrounding the perimeter of the property consistent with the Land Development Code. The application does not request any variations to Land Development Code Parts 6.06.00 (Landscaping/Buffering). The site will comply with and conform to all other applicable policies and regulations, including but not limited to, the Hillsborough County Land Development Code.

The property lies within the City of Tampa Water Service Area. A 4-inch wastewater force main exists adjacent to the site, and is located within the west right-of-way of Clewis Avenue. The subject property is within the Urban Service Area and would require connect to the County's potable water and wastewater systems.

The proposed development falls within Zone "A" on the Airport Height Zoning Map. The Aviation Authority recommends that potential buyers should be informed that this location is in close proximity to Tampa Executive Airport and will be subject to aircraft overflight. The property falls outside of the 65 dnl noise contour and is a compatible use, but occupants may be subject to noise from aircraft operating to and from the airport. The airport suggests a noise reduction level of at least 25 db be incorporated into the design.

The subject site meets the intent of the East Lake Orient Park Community Plan. The Plan proposes a publicly accessible new park with amenities in conjunction with the approval of new residential development.

APPLICATION NUMBER:	PD 22-0682	
ZHM HEARING DATE:	June 13, 2022	
BOCC LUM MEETING DATE:	August 25, 2022	Case Reviewer: Tim Lampkin, AICP

5.2 Recommendation

Based on the above consideration, staff finds the request **APPROVABLE**.

6.0 PROPOSED CONDITIONS

Approval of the request, subject to the conditions listed below, is based on the general site plan submitted May 24, 2022.

- 1. Development shall be limited to 268 multi-family residential units, with a 3.73-acre publicly accessible private park located on the northern portion of the unified site plan.
 - Minimum Building Setback
 - from all Property lines: 50 feet
 - Maximum Building Height: 45 feet
 - Maximum Impervious Area: 75 percent
- 2. The subject property shall be subject to buffering and screening requirements of Section 6.06.06 of the Hillsborough County Land Development Code. The following standards shall comply.
 - 2.1 A minimum of 20-foot buffer with Type "B" screening shall be provided along the perimeter of the property.
- 3. The proposed area designated as a private park shall consist of a total of +/- 3.73 acres. The uses within the private park (open to the pubic) shall include the following elements: walking paths, bicycle rack, benches, shade trees, observation deck, dog park, wayfinding signage, pond, and open space.
- 4. Since the developer is proposing a publicly accessible park which will be privately owned and maintained by the property owner, public access to the property must be ensured. As such, prior to or concurrent with the initial increment of development, the developer shall record in the Official Records of Hillsborough County a public access easement over the sidewalks and driveways which connect the proposed publicly accessible park with the vehicular and pedestrian access on Clewis Avenue and the pedestrian access connection between the apartment complex and the park. Said vehicular and pedestrian on Clewis Avenue shall be ungated.
- 5. The project shall be permitted one full access connection on Clewis Avenue serving the residential development and one full access connection on Clewis Avenue to serve the publicly accessible park.
- 6. If PD 22-0682 is approved, the County Engineer will approve a Design Exception (dated May 18, 2022) which was found approvable by the County Engineer (on May 31, 2022) for Clewis Avenue substandard road improvements. As Clewis Avenue is a substandard local roadway, the developer will be required to construct +/-1,530 feet of new 5-foot sidewalk on the west side of the roadway along the project frontage and south to the existing sidewalk.
- 7. Notwithstanding anything on the PD site plan or herein these conditions to the contrary, bicycle and pedestrian access may be permitted anywhere along the project boundaries.
- 8. The subject rezoning includes parcels that are within the Urban Service Area and would require connection to the County's potable water and wastewater systems. Approval of this application does not ensure that water will be available at the time when the applicant seeks permits to actually develop.

June 13, 2022 August 25, 2022

- 9. Approval of this zoning petition by Hillsborough County does not constitute a guarantee that the Environmental Protection Commission of Hillsborough County (EPC) approvals/permits necessary for the development as proposed will be issued, does not itself serve to justify any impact to wetlands, and does not grant any implied or vested right to environmental approvals.
- 10. The construction and location of any proposed wetland impacts are not approved by this correspondence, but shall be reviewed by EPC staff under separate application pursuant to the EPC Wetlands rule detailed in Chapter 1-11, Rules of the EPC, (Chapter 1-11) to determine whether such impacts are necessary to accomplish reasonable use of the subject property.
- 11. Prior to the issuance of any building or land alteration permits or other development, the approved wetland / other surface water (OSW) line must be incorporated into the site plan. The wetland/ OSW line must appear on all site plans, labeled as "EPC Wetland Line", and the wetland must be labeled as "Wetland Conservation Area" pursuant to the Hillsborough County Land Development Code (LDC).
- 12. Final design of buildings, stormwater retention areas, and ingress/egresses are subject to change pending formal agency jurisdictional determinations of wetland and other surface water boundaries and approval by the appropriate regulatory agencies.
- 13. Prior to Preliminary Plat or Site Development Plan approval, all trees qualifying as Grand Oaks as defined by the Land Development Code and as confirmed by the Natural Resource staff of Planning and Growth Management Department shall be shown on the Preliminary Plat or Site Development Plan. The location of vehicular use areas, buildings and stormwater treatment ponds may be modified to meet Grand Oak and other tree preservation and/or natural resource requirements of the Land Development Code provided the required building setback, buffer areas and building massing requirements are maintained. Notwithstanding the modifications allowed pursuant to this condition, the developer acknowledges that the Grand Oak, tree preservation and/or natural resource requirements may prevent development of the maximum number of units permitted by the rezoning.
- The proposed site falls within Zone "A" on the Airport Height Zoning Map. Any structure including 14. construction equipment that exceeds 70 feet Above Mean Sea Level or requested by FAA may require an Airport Height Zoning Permit and must be reviewed by the Airport Zoning Director.
- 15. If the notes and/or graphics on the site plan are in conflict with specific zoning conditions and/or the Land Development Code (LDC) regulations, the more restrictive regulation shall apply, unless specifically conditioned otherwise. References to development standards of the LDC in the above stated conditions shall be interpreted as the regulations in effect at the time of preliminary site plan/plat approval.
- 16. The Development of the project shall proceed in strict accordance with the terms and conditions contained in the Development Order, the General Site Plan, the land use conditions contained herein, and all applicable rules, regulations, and ordinances of Hillsborough County.
- 17. In accordance with LDC Section 5.03.07.C, the certified PD general site plan shall expire for the internal transportation network and external access points, as well as for any conditions related to the internal transportation network and external access points, if site construction plans, or equivalent thereof, have not been approved for all or part of the subject Planned Development within 5 years of the effective date of the PD unless an extension is granted as provided in the LDC. Upon expiration, re-certification of the PD General Site Plan shall be required in accordance with provisions set forth in LDC Section 5.03.07.C.

APPLICATION NUMBER:	PD 22-0682
ZHM HEARING DATE:	June 13, 2022
BOCC LUM MEETING DATE:	August 25, 2022

Zoning Administrator Sign Off:

J/Brian Grady Fri Jun 3 2022 08:34:45

SITE, SUBDIVISION AND BUILDING CONSTRUCTION IN ACCORDANCE WITH HILLSBOROUGH COUNTY SITE DEVELOPMENT PLAN & BUILDING REVIEW AND APPROVAL.

Approval of this re-zoning petition by Hillsborough County does not constitute a guarantee that the project will receive approvals/permits necessary for site development as proposed will be issued, nor does it imply that other required permits needed for site development or building construction are being waived or otherwise approved. The project will be required to comply with the Site Development Plan Review approval process in addition to obtain all necessary building permits for on-site structures.

SITE, SUBDIVISION AND BUILDING CONSTRUCTION IN ACCORDNACE WITH HILLSBOROUGH COUNTY SITE DEVELOPMENT PLAN & BUILDING REVIEW AND APPROVAL.


Approval of this re-zoning petition by Hillsborough County does not constitute a guarantee that the project will receive approvals/permits necessary for site development as proposed will be issued, nor does it imply that other required permits needed for site development or building construction are being waived or otherwise approved. The project will be required to comply with the Site Development Plan Review approval process in addition to obtain all necessary building permits for on-site structures.

APPLICATION NUMBER:	PD 22-0682
ZHM HEARING DATE:	June 13, 2022
BOCC LUM MEETING DATE:	August 25, 2022

Case Reviewer: Tim Lampkin, AICP

7.0 ADDITIONAL INFORMATION AND/OR GRAPHICS

8.0 PROPOSED SITE PLAN (FULL)



APPLICATION NUMBER:	PD 22-0682	
ZHM HEARING DATE:	June 13, 2022	
BOCC LUM MEETING DATE:	August 25, 2022	Case Reviewer: Tim Lampkin, AICP

9.0 FULL TRANSPORTATION REPORT (see following pages)

AGENCY REVIEW COMMENT SHEET

TO: Zoning Technician, Development Services Department

REVIEWER: Richard Perez, AICP

PLANNING AREA/SECTOR: ELOP/ Central

DATE: 5/31/2022

PETITION NO: PD 22-0682

AGENCY/DEPT: Transportation

	This agency has no comments.
	This agency has no objection.
X	This agency has no objection, subject to the listed or attached conditions.
	This agency objects for the reasons set forth below.

CONDITIONS OF APPROVAL

- 1. The project shall be permitted one full access connection on Clewis Ave. serving the residential development and one full access connection on Clewis Ave. to serve the publicly accessible park.
- 2. Since the developer is proposing a publicly accessible park which will be privately owned and maintained by the property owner, public access to the property must be ensured. As such, prior to or concurrent with the initial increment of development, the developer shall record in the Official Records of Hillsborough County a public access easement over the sidewalks and driveways which connect the proposed publicly accessible park with the vehicular and pedestrian access on Clewis Ave. and the pedestrian access connection between the apartment complex and the park.

Said vehicular and pedestrian on Clewis Ave. shall be ungated.

- 3. If PD 22-0682 is approved, the County Engineer will approve a Design Exception (dated May 18, 2022) which was found approvable by the County Engineer (on May 31, 2022) for Clewis Ave. substandard road improvements. As Clewis Ave. is a substandard local roadway, the developer will be required to construct +/-1,530 feet of new 5-foot sidewalk on the west side of the roadway along the project frontage and south to the existing sidewalk
- 4. Notwithstanding anything on the PD site plan or herein these conditions to the contrary, bicycle and pedestrian access may be permitted anywhere along the project boundaries.

PROJECT SUMMARY AND ANALYSIS

The applicant is requesting a rezoning from PD 06-0468 and AS-0.4 to Planned Development for a single parcel totaling +/-17 ac. The PD 06-0468 is approved for 180 town home units. The proposed PD is seeking approval for up to 268 multi-family dwelling units and +/-3.73-acre publicly accessible park which will be owned and maintained by the multi-family apartments.

As required by the Development Review Procedures Manual (DRPM), the applicant submitted a trip generation and site access analysis. Additional transportation analysis was requested by staff to evaluate the functional classification of the project access, as further discussed below in the "Transportation Infrastructure Serving the Site" section of this report. Staff has prepared a comparison of the trips potentially generated under the existing and proposed zoning designations, utilizing a generalized worst-case scenario. The information below is largely based on data from the Institute of Transportation Engineer's Trip Generation Manual, 10th Edition.

Approved Uses:

Zoning, Land Use/Size (ITE LUC)	24 Hour Two-	Total Peak Hour Trips	
	Way Volume	AM	PM
PD: 180-Units Townhome (220)	1,318	83	101
AS-0.4: 1-Unit Single Family Detached (210)	9	1	1
Total Trips:	1,327	84	102

Proposed Uses:

Zoning, Land Use/Size (ITE LUC)	24 Hour Two-	Total Peak Hour Trips	
	Way Volume	AM	PM
PD: 268-Units Multi-Family (221)	1,458	96	118
PD: 3.73-Acre Park (411)	3	0	0
Total Tri	ps: 1,461	96	118

Trip Generation Difference:

Zoning, Land Use/Size	24 Hour Two-	Total Peak Hour Trips	
	Way Volume	AM	PM
Difference (+/-)	+134	+12	+16

The proposed rezoning is anticipated to have an increased maximum trip generation potential of 134 daily trips, 12 am and 16 pm peak hours trips for the subject site.

TRANSPORTATION INFRASTRUCTURE SERVING THE SITE

Clewis Ave. is a 2-lane, substandard, publicly maintained, local roadway characterized by +/- 10-foot wide travel lanes within a +/- 50 to 60-foot wide right-of-way along the project's frontage. There is a sidewalk on the east side of the roadway and no bicycle lanes within the vicinity of the project. The applicant's traffic study indicated that with existing and project traffic the roadway will not exceed the 5,000 AADT traffic capacity for a local roadway (after which it would be considered to be a collector roadway).

Pursuant to the Hillsborough County Transportation Technical Manual, a rural local roadway shall meet the typical section TS-7 standard. TS-7 standard includes 12-foot-wide lanes, 8-foot shoulders with 5 foot paved, and 5-foot wide sidewalks on both sides and swales within a minimum of 96 feet of right-of-way. Clewis Ave. is not included in the Hillsborough County Corridor Preservation Plan.

The applicant is requesting a design exception to construct a sidewalk along the project frontage and south of the project +/-480 feet to connect to the existing sidewalk on the west side of Clewis Ave. in lieu of improving the roadway to standard. See the Design Exception request section below for additional detail.

SITE ACCESS AND CONNECTIVITY

The PD proposes two full access connections on Clewis Ave.; one access for the multi-family residential component and a separate one for the publicly accessible park. The PD site plan also proposes gated pedestrian access between the residential and park uses.

Public access easements are being required over project driveways and sidewalks to allow for public access to the privately maintained but publicly accessible park which is being proposed. Additionally, the vehicular and pedestrian access to Clewis Ave. shall remain ungated to ensure public access.

REQUESTED DESIGN EXCEPTION: CLEWIS AVE.

As Clewis Ave. is a substandard local roadway, the applicant's Engineer of Record (EOR) submitted a Design Exception request for Clewis Ave. (May 18, 2022) to determine the specific improvements that would be required by the County Engineer. Based on factors presented in the Design Exception request, the County Engineer found the Design Exception request approvable (on May 31, 2022). The developer will be required to construct a new 5-foot sidewalk along the project frontage and extending south +/-480 feet on the west side of the roadway to connect to the existing sidewalk on the west side of Clewis Ave.

If this zoning is approved, the County Engineer will approve the Design Exception request.

ROADWAY LEVEL OF SERVICE (LOS) INFORMATION

Clewis Ave. is not a regulated roadway in the Hillsborough County 2020 Level of Service Report.

Perez, Richard

From:	Williams, Michael
Sent:	Tuesday, May 31, 2022 7:53 PM
То:	Steven Henry
Cc:	Suzanne Walker; Heinrich, Michelle; Perez, Richard; Tirado, Sheida; PW-CEIntake; Lampkin, Timothy
Subject:	FW: PD 22-0682 DE Review
Attachments:	22-0682 DEReq 05-31-22.pdf
Importance:	High

Steve,

I have found the attached Design Exception (DE) for PD 22-0682 APPROVABLE.

Please note that it is you (or your client's) responsibility to follow-up with my administrative assistant, Ingrid Padron (<u>padroni@hillsboroughcounty.org</u> or 813-307-1709) after the BOCC approves the PD zoning or PD zoning modification related to below request. This is to obtain a signed copy of the DE/AV.

If the BOCC denies the PD zoning or PD zoning modification request, staff will request that you withdraw the AV/DE. In such instance, notwithstanding the above finding of approvability, if you fail to withdraw the request, I will deny the AV/DE (since the finding was predicated on a specific development program and site configuration which was not approved).

Once I have signed the document, it is your responsibility to submit the signed AV/DE(s) together with your initial plat/site/construction plan submittal. If the project is already in preliminary review, then you must submit the signed document before the review will be allowed to progress. Staff will require resubmittal of all plat/site/construction plan submittals that do not include the appropriate signed AV/DE documentation.

Lastly, please note that it is critical to ensure you copy all related correspondence to <u>PW-CEIntake@hillsboroughcounty.org</u>

Mike

Michael J. Williams, P.E.

Director, Development Review County Engineer Development Services Department

P: (813) 307-1851 M: (813) 614-2190 E: <u>Williamsm@HillsboroughCounty.org</u> W: HCFLGov.net

Hillsborough County 601 E. Kennedy Blvd., Tampa, FL 33602

Facebook | Twitter | YouTube | LinkedIn | HCFL Stay Safe

Please note: All correspondence to or from this office is subject to Florida's Public Records law.

From: Tirado, Sheida <TiradoS@hillsboroughcounty.org> Sent: Tuesday, May 31, 2022 5:47 PM To: Williams, Michael <WilliamsM@HillsboroughCounty.ORG> Cc: Perez, Richard <PerezRL@hillsboroughcounty.org> Subject: PD 22-0682 DE Review Importance: High

Hello Mike,

The following DE for this zoning case is approvable to me, please include the following people in your email.

<u>shenry@lincks.com</u> <u>swalker@stearnsweaver.com</u> <u>HeinrichM@HillsboroughCounty.ORG</u> <u>lampkint@hillsboroughcounty.org</u> <u>PerezRL@hillsboroughcounty.org</u>

Best Regards,

Sheida L. Tirado, PE (she/her/hers)

Transportation Review Manager Development Services Department

P: (813) 276-8364 E: <u>tirados@HCFLGov.net</u> W: <u>HCFLGov.net</u>

Hillsborough County 601 E. Kennedy Blvd., Tampa, FL 33602

Facebook | Twitter | YouTube | LinkedIn | HCFL Stay Safe

Please note: All correspondence to or from this office is subject to Florida's Public Records law.





May 18, 2022

Mr. Michael Williams, PE County Engineer Development Review Director Hillsborough County 601 East Kennedy Blvd., 20th Floor Tampa, FL 33602

Re: Clewis Avenue Apartments Folio Number – 040483.0000 PD 22-0682 Lincks Project No. 22014

The purpose of this letter is to request a Design Exception to the Hillsborough County Transportation Technical Manual per Section 1.7.2 to meet Land Development Code Section 6.04.03L for Clewis Avenue from Dr. Martin Luther King Jr Boulevard to the Project Access. The developer proposes to rezone the property to Planned Development (PD) to allow following land uses:

- Multi-Family 268 Dwelling Units
- Park 1.7 Acres

The access for the subject parcel is to be as follows:

- One (1) full access to Clewis Avenue to serve the Multi-Family Development
- One (1) full access to Clewis Avenue to serve the Park

According to Hillsborough County Functional Classification Map, Clewis Avenue is a local road. The subject site is within the Hillsborough County Urban Service Area.

Table 1 provides the trip generation for the proposed development.

The request is for a Design Exception to TS-7 of the Hillsborough County Transportation Technical Manual for Clewis Avenue from the Sabal Ridge entrance to the Project Access. This segment of Clewis Avenue is currently a two (2) lane roadway. The following exceptions are requested to accommodate the proposed project:

- 1. Right of Way TS-7 has 96 feet of right of way. The existing right of way along Clewis Avenue varies between 50 and 60 feet.
- 2. Lanes TS-7 has 12 foot travel lanes. The existing lanes on Clewis Avenue are approximately 10 to 11 feet.

5023 West Laurel Street Tampa, FL 33607 813 289 0039 Telephone 8133 287 0674 Telefax www.Lincks.com Website

- 3. Shoulders TS-7 has 8 foot shoulders with 5 feet paved. There are unpaved shoulders along the segment of roadway.
- 4. Sidewalk TS-7 has 5 foot sidewalks on both sides of the roadway. There is sidewalk on the east side of Clewis Avenue to Six Mile Creek Road.

The justification for the Design Exception is as follows:

- 1. The subject parcel has limited frontage along Clewis Avenue.
- 2. The developer proposes to construct 5 foot sidewalk along the property frontage and extend the sidewalk south to connect to the existing sidewalk. This would provide a continuous sidewalk from the project to Dr. Martin Luther King Jr Boulevard.

Figure 1 illustrates the limits of the proposed improvements.

Based on the above, it is our opinion, the proposed improvements to Clewis Avenue will mitigate the impact of the project and meet the intent of the Transportation Technical Manual to the extent feasible.

Please do not hesitate to contact us if you have any questions or require any additional information. Best Regards. Steven J Henry President Lincks & Associates, Inc. P.E. #51555

Based on the information provided by the applicant, this request is:

_____ Disapproved

_____ Approved

_____ Approved with Conditions

If there are any further questions or you need clarification, please contact Sheida L. Tirado, P.E., (813) 276-8364, TiradoS@hillsboroughcounty.org.

Sincerely,

Michael J. Williams

Hillsborough County Engineer

Ľ	otal	105	0	105
eak Hoi	In Out Total	64 41 105	0	41
PM P	듸	64	01	64
u			0	106
Peak Ho	In Out Total	24 82 106	0	82
AM F	티	24	0	24
Daily	Trip Ends	1,217	-I	1,218
	Size	268 DU's	1.7 AC	Total
Ш	LUC	221	411	
	Land Use	Multi-Family	Park	

ESTIMATED PROJECT TRIP ENDS (1)

TABLE 1

(1) Source: ITE Trip Generation Manual, 11th Edition, 2021.



FIGURE 1

APPENDIX

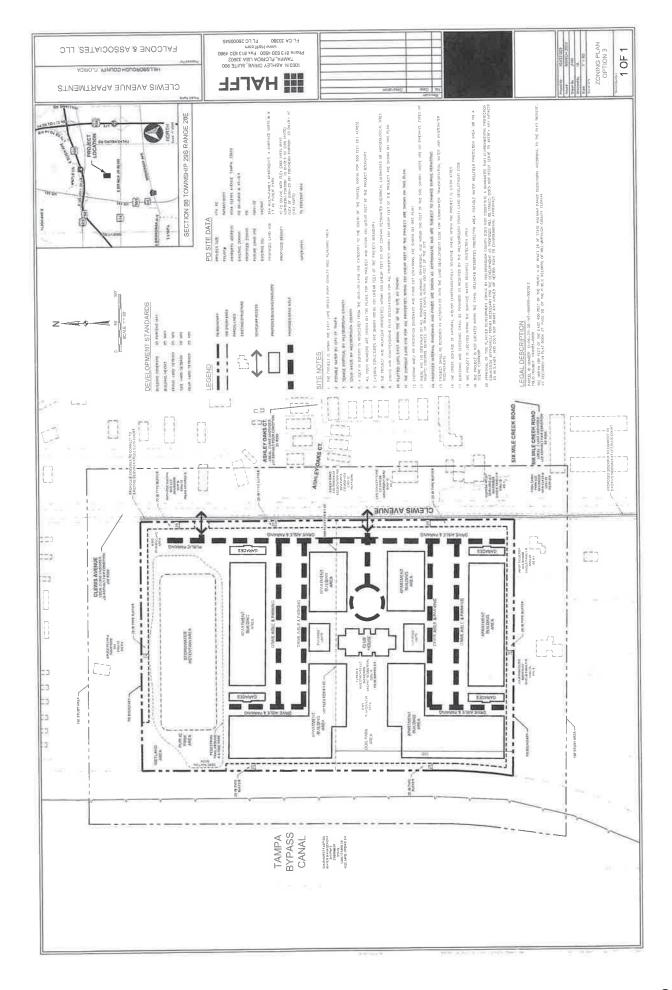


LINCKS & ASSOCIATES, INC.

PD PLAN



LINCKS & ASSOCIATES, INC.

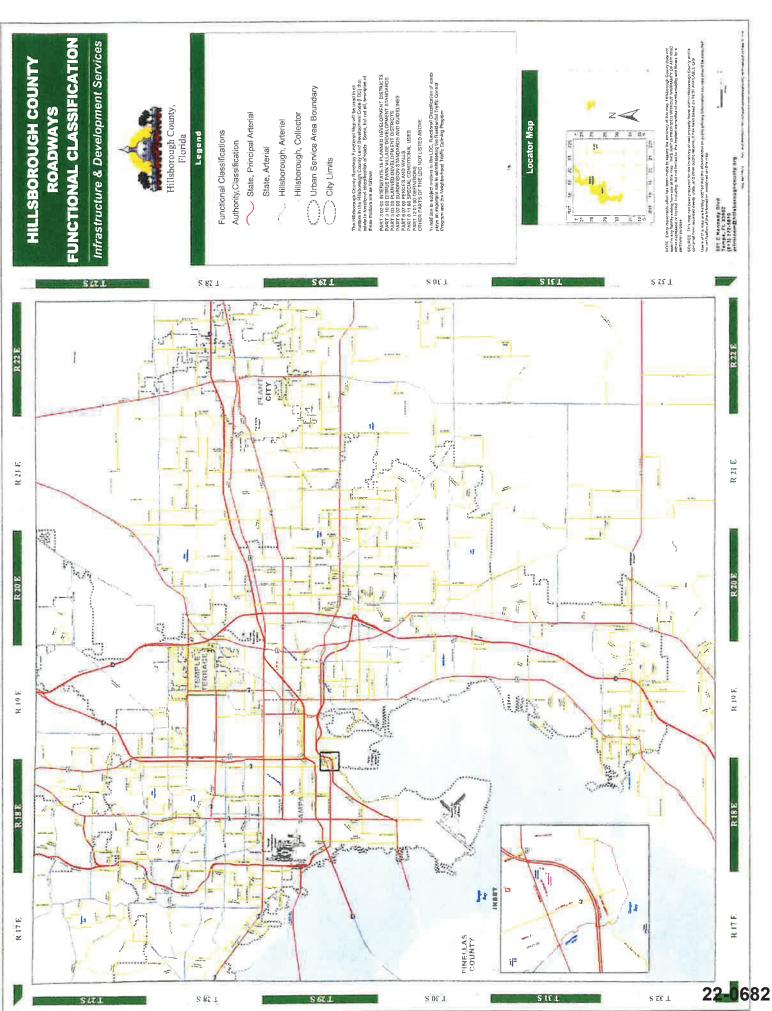


HILLSBOROUGH COUNTY ROADWAY FUNCTIONAL CLASSIFICATION MAP



LINCKS & ASSOCIATES, INC.

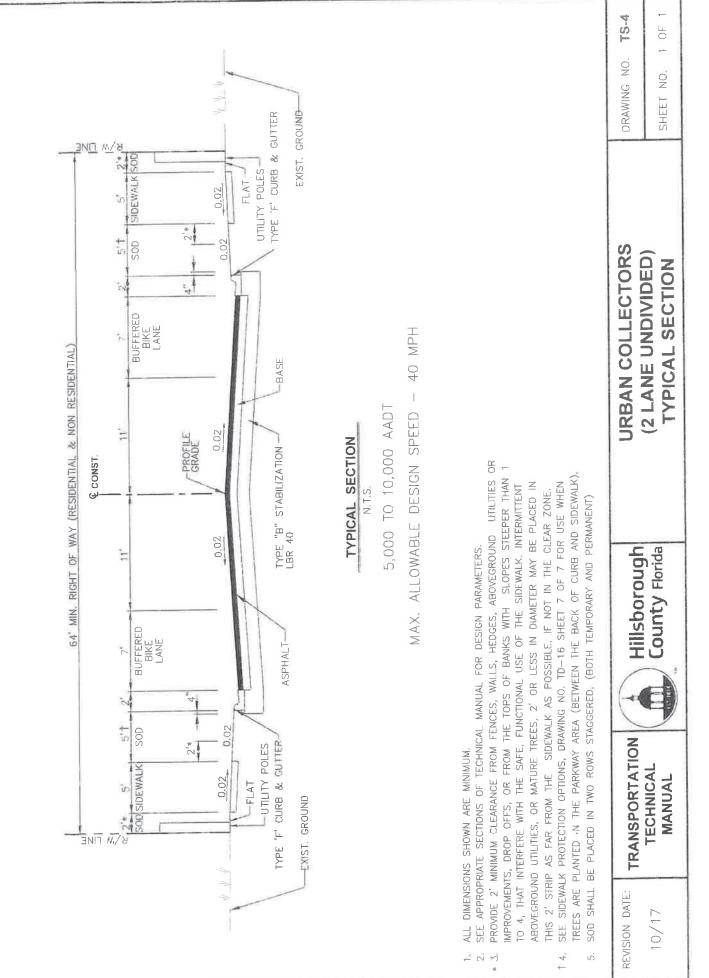
Received May 31, 2022 Development Services



TS-4



LINCKS & ASSOCIATES, INC.



Received May 31, 2022 Development Services

3.0 TRANSPORTATION SUMMARY (FULL TRANSPORTATION REPORT IN SECTION 9 OF STAFF REPORT)

Adjoining Roadways (check if applicable)			
Road Name	Classification	Current Conditions	Select Future Improvements
Clewis Ave.	County Local - Rural	2 Lanes ⊠ Substandard Road □Sufficient ROW Width	 Corridor Preservation Plan Site Access Improvements Substandard Road Improvements Other

Project Trip Generation Not applicable for this request			
	Average Annual Daily Trips	A.M. Peak Hour Trips	P.M. Peak Hour Trips
Existing	1,327	84	102
Proposed	1,461	96	118
Difference (+/-)	+134	+12	+16

*Trips reported are based on net new external trips unless otherwise noted.

Connectivity and Cross Access Not applicable for this request				
Project Boundary	Primary Access	Additional Connectivity/Access	Cross Access	Finding
North		None	None	Meets LDC
South		None	None	Meets LDC
East	Х	None	None	Meets LDC
West		None	None	Meets LDC
Notes:		•		·

Design Exception/Administrative Variance		
Road Name/Nature of Request	Туре	Finding
Clewis Ave/Substandard Roadway	Design Exception Requested	Approvable
	Choose an item.	Choose an item.
Notes:		

4.0 Additional Site Information & Agency Comments Summary			
Transportation	Objections	Conditions Requested	Additional Information/Comments
 Design Exception/Adm. Variance Requested Off-Site Improvements Provided 	□ Yes □N/A ⊠ No	⊠ Yes □ No	See report.

COUNTY OF HILLSBOROUGH LAND USE HEARING OFFICER'S RECOMMENDATION

Application number:	RZ-PD 22-0682
Hearing date:	June 13, 2022
Applicant:	Falcone & Associates, LLC
Request:	Rezone to Planned Development
Location:	4504 Clewis Avenue, Tampa
Parcel size:	17 acres +/-
Existing zoning:	PD 06-0468 and AS-0.4
Future land use designation:	CMU-12 (12 du/ga; 0.50 FAR)
Service area:	Urban
Community planning area:	East Lake Orient Park

A. APPLICATION REVIEW

DEVELOPMENT SERVICES STAFF REPORT APPLICATION REVIEW SUMMARY AND RECOMMENDATION

Rezoning A	pplication:	PD 22-0682		Hillsborough
Zoning Hearing	Master Date:	June 13, 2022		County Florida
BOCC Land Use	Meeting Date:	August 25, 2022		Development Services Department
1.0 APPLICATIC	ON SUMMARY			
Applicant:	S. Elise Batsel, Esq Stearns Weaver N			
FLU Category:	CMU-12			
Service Area:	Rural			
Site Acreage:	Approximately 17	acres		
Community Plan Area:	East Lake/Orient P	Park		
Overlay:	None		15C #	

Introduction Summary:

The applicant seeks to develop an approximately 17-acre unified development consisting of a 264-unit apartment complex, an additional four "carriage apartment" units, and a 3.73-acre publicly accessible privately owned park with amenities.

The property consists of a 15.67-acre portion zoned PD 06-0468, which is currently limited to 180 townhome units with conditions pursuant to PD 06-0468. This development wrapped around an approximate 1.33-acre, AS-0.4 (Agricultural, Single-Family Estate) zoning. The AS-0.4 property is developed with a single-family dwelling.

Zoning:	Existi	Proposed	
District(s) PD 06-0468		AS-0.4	PD 22-0682
Typical General Use(s)	Townhomes	Single-Family Residential/Agricultural	Multifamily with Park
Acreage	15.67 acres	1.33 acres	17 acres
Density/Intensity	±11.49 du/ac.	1 du/2.5 ac.	20 du/ac. 8.1 ac. (flex area) 12 du/ac. 8.9 ac.
Mathematical Maximum*	180 Townhomes (PD)	1 dwelling	268 MF dwellings

*number represents a pre-development approximation


Development Standards:		Existi	ng	Proposed
District(s)	PD 06-0468		AS-0.4	PD 22-0682
Setbacks/Buffering and Screening	20' setback. Structures over 20' not subject to increased setbacks.		50' front 25' side 50' rear	Side/Rear/Front: 20' Buffer / Type "B" Buffer Building Setbacks: 50'
Height 45' (35' adj folio 4048			50'	Up to 45'
Additional Information:				
PD Variation(s)		None requested as part of this application		
Waiver(s) to the Land Develo	None Requested			

APPLICATION NUMBER:	PD 22-0682	
ZHM HEARING DATE:	June 13, 2022	
BOCC LUM MEETING DATE:	August 25, 2022	Case Reviewer: Tim Lampkin, AICP

Planning Commission Recommendation:	Development Services Recommendation:
Consistent with conditions	Supportable

2.0 LAND USE MAP SET AND SUMMARY DATA

2.1 Vicinity Map



Context of Surrounding Area:

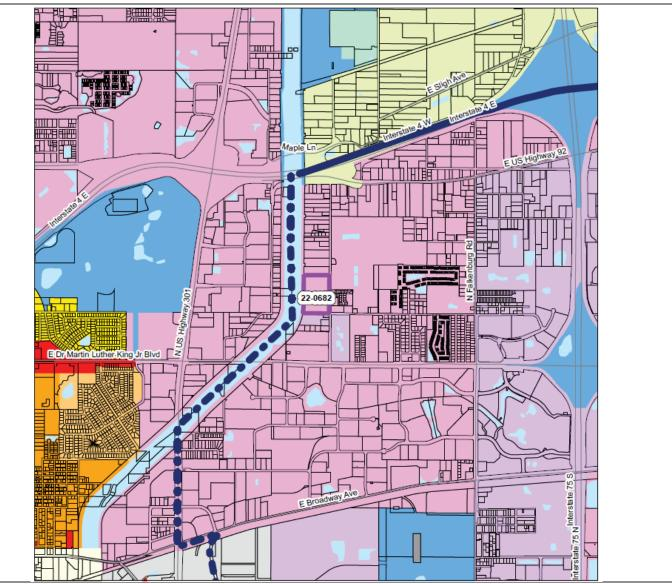
The site is located in the East Lake/Orient Park community on the west side of Clewis Avenue. The surrounding area is predominantly a mixture of single and multi-family residential, with a mobile home park to the northeast. The Hillsborough River bypass canal is located immediately to the west of the subject site.

The site is within close proximity to Sabal Park, an employment center and is within the Interstate 75 corridor, which encourages urban level intensities. Transit service is provided along Dr. Martin Luther King, Jr. Blvd. connecting this site with the Brandon Mall.

ZHM HEARING DATE: June 13, 2022

BOCC LUM MEETING DATE: August 25, 2022

2.2 Future Land Use Map

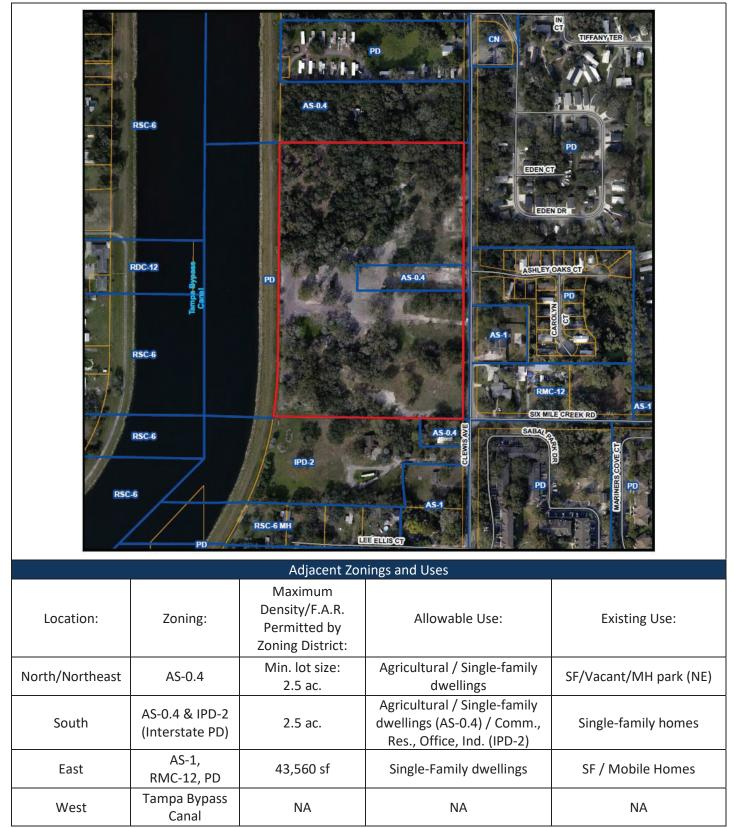


Subject Site Future Land Use Category:	CMU-12 (Community Mixed Use -12)
Maximum Density/F.A.R.:	20 dwelling per acre (CMU-12)
Typical Uses:	Typical uses in the CMU-12 include residential, community scale retail commercial, office uses, research corporate park uses, light industrial multi- purpose and clustered residential and mixed-use projects at appropriate locations.

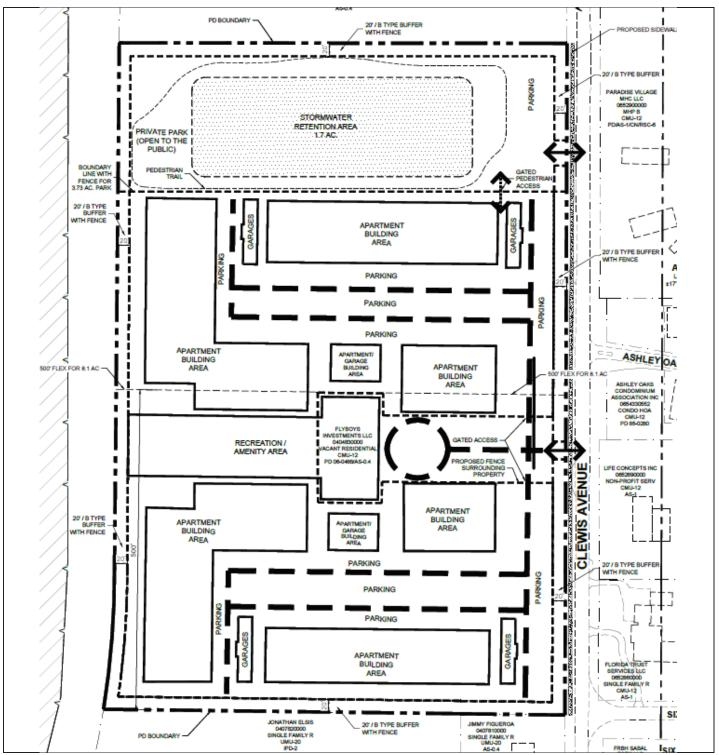
BOCC LUM MEETING DATE: August 25, 2022

Case Reviewer: Tim Lampkin, AICP

2.3 Immediate Area Map



2.4 Proposed Site Plan (partial provided below for size and orientation purposes. See Section 8.0 for full site plan)



APPLICATION NUMBER:	PD 22-0682	
ZHM HEARING DATE:	June 13, 2022	
BOCC LUM MEETING DATE:	August 25, 2022	Case Reviewer: Tim Lampkin, AICP

3.0 TRANSPORTATION SUMMARY (FULL TRANSPORTATION REPORT IN SECTION 9 OF STAFF REPORT)

Adjoining Roadways (check if applicable)					
Road Name	Classification	Current Conditions	Select Future Improvements		
Clewis Ave.	County Local - Rural	2 Lanes ⊠Substandard Road □Sufficient ROW Width	 Corridor Preservation Plan Site Access Improvements Substandard Road Improvements Other 		

Project Trip Generation Not applicable for this request						
	Average Annual Daily Trips A.M. Peak Hour Trips P.M. Peak Hour Trips					
Existing	1,327	84	102			
Proposed	1,461	96	118			
Difference (+/-)	+134	+12	+16			

*Trips reported are based on net new external trips unless otherwise noted.

Connectivity and Cross Access Not applicable for this request					
Project Boundary	Primary Access	Additional Connectivity/Access	Cross Access	Finding	
North		None	None	Meets LDC	
South		None	None	Meets LDC	
East	Х	None	None	Meets LDC	
West		None	None	Meets LDC	
Notes:					

Design Exception/Administrative Variance Not applicable for this request				
Road Name/Nature of Request Type Finding				
Clewis Ave/Substandard Roadway	Design Exception Requested	Approvable		
	Choose an item.	Choose an item.		
Notes:				

4.0 Additional Site Information & Agency Comments Summary				
Transportation	Objections	Conditions Requested	Additional Information/Comments	
 □ Design Exception/Adm. Variance Requested ☑ Off-Site Improvements Provided 	□ Yes □N/A ⊠ No	⊠ Yes □ No	See report.	

4.0 ADDITIONAL SITE INFORMATION & AGENCY COMMENTS SUMMARY

INFORMATION/REVIEWING AGENCY

INFORMATION, REVIEWING AGENCI				
Environmental:	Comments Received	Objections	Conditions Requested	Additional Information/Comments
Environmental Protection Commission	⊠ Yes □ No	□ Yes ⊠ No	⊠ Yes □ No	EPC staff may identify other legitimate concerns at any time prior to final project approval.
Natural Resources	⊠ Yes □ No	□ Yes ⊠ No	⊠ Yes □ No	
Conservation & Environ. Lands Mgmt.	⊠ Yes □ Yes □ No ⊠ No			
Check if Applicable:	🛛 Potable W	Vater Wellfield Pro	tection Area	
Wetlands/Other Surface Waters	🗆 Significan	t Wildlife Habitat		
\Box Use of Environmentally Sensitive Land	🗌 Coastal H	igh Hazard Area		
Credit	Urban/Suburban/Rural Scenic Corridor			
Wellhead Protection Area	\Box Adjacent to ELAPP property			
□ Surface Water Resource Protection Area	□ Other			
Public Facilities:	Comments Received	Objections	Conditions Requested	Additional Information/Comments
Transportation Design Exc./Adm. Variance Requested Off-site Improvements Provided 	⊠ Yes □ No	□ Yes ⊠ No	⊠ Yes □ No	
Service Area/ Water & Wastewater	⊠ Yes □ No	□ Yes ⊠ No	⊠ Yes □ No	
Hillsborough County School Board Adequate ⊠ K-5 ⊠6-8 ⊠9-12 □N/A Inadequate □ K-5 □6-8 □9-12 □N/A	⊠ Yes □ No	□ Yes ⊠ No	□ Yes ⊠ No	This is an analysis for adequate facilities only and is NOT a determination of school concurrency. A school concurrency review will be issued PRIOR TO preliminary plat or site plan approval.
Impact/Mobility Fees (Fee estimate is based on a 1,200 square foor Mobility: \$5,995 * 268 units = \$1,606,660 Parks: \$1,555 * 268 units = \$416,740 School: \$3,891 * 268 units = \$1,042,788 Fire: \$249 * 268 units = \$66,732 Total Multi-Family (1-2 story) = \$3,132,920	t, Multi-Family	Units 1-2 story)		

Case Reviewer: Tim Lampkin, AICP			
Comments	Findings	Conditions	Additional
Received	Requested	Information/Comments	
□ Yes	□ Inconsistent	□ Yes	
□ No	Consistent	🖾 No	
	Received	Comments ReceivedFindingsImage: YesInconsistent	Comments ReceivedFindingsConditions RequestedI YesInconsistentYes

5.0 IMPLEMENTATION RECOMMENDATIONS

5.1 Compatibility

The site is located in the East Lake/Orient Park community on the west side of Clewis Avenue. The surrounding area is predominantly a mixture of single and multi-family residential, with a mobile home park to the northeast. The Hillsborough River bypass canal is located immediately to the west of the subject site.

The request is to develop an approximately 17-acre unified development consisting of a 264-unit apartment complex, an additional four "carriage apartment" units, and a 3.73-acre publicly accessible privately owned park with amenities. The park will be owned and maintained by the multi-family apartment complex. The applicant requests to rezone the site to PD to develop a maximum of 268 multi-family dwelling units and a publicly accessible park.

The subject site is surrounded by CMU-12 to the north, east and west, and Urban Mixed Use-20 (UMU-20) to the south. The request includes a flex of the Urban Mixed Use-20 (UMU-20) Future Land Use designation to the south (8.1 acres). The proposal is consistent with the Flex Provision Policies 7.2 and 7.3. The applicant is proposing a density of 268 units, which is approximately 15.7 dwelling units per acre. The request includes a 500' flex of the UMU-20 to the south which is 8.1 acres. The proposed density utilizing the flex provision is consistent with the intended density for the CMU-12. The density calculations are as follows:

- 12 du/acre x 8.9 acres of CMU-12 = 106 units
- 20 du/acre x 8.1 acres of UMU-20 = 162 units
- Total of 268 residential units

Pursuant to Section 6.06.06, addressing compatibility with the adjacent residential the applicant has proposed a 20-foot buffer with Type B screening surrounding the perimeter of the property consistent with the Land Development Code. The application does not request any variations to Land Development Code Parts 6.06.00 (Landscaping/Buffering). The site will comply with and conform to all other applicable policies and regulations, including but not limited to, the Hillsborough County Land Development Code.

The property lies within the City of Tampa Water Service Area. A 4-inch wastewater force main exists adjacent to the site, and is located within the west right-of-way of Clewis Avenue. The subject property is within the Urban Service Area and would require connect to the County's potable water and wastewater systems.

The proposed development falls within Zone "A" on the Airport Height Zoning Map. The Aviation Authority recommends that potential buyers should be informed that this location is in close proximity to Tampa Executive Airport and will be subject to aircraft overflight. The property falls outside of the 65 dnl noise contour and is a compatible use, but occupants may be subject to noise from aircraft operating to and from the airport. The airport suggests a noise reduction level of at least 25 db be incorporated into the design.

The subject site meets the intent of the East Lake Orient Park Community Plan. The Plan proposes a publicly accessible new park with amenities in conjunction with the approval of new residential development.

APPLICATION NUMBER:	PD 22-0682	
ZHM HEARING DATE:	June 13, 2022	
BOCC LUM MEETING DATE:	August 25, 2022	Case Reviewer: Tim Lampkin, AICP

5.2 Recommendation

Based on the above consideration, staff finds the request **APPROVABLE**.

6.0 PROPOSED CONDITIONS

Approval of the request, subject to the conditions listed below, is based on the general site plan submitted May 24, 2022.

- 1. Development shall be limited to 268 multi-family residential units, with a 3.73-acre publicly accessible private park located on the northern portion of the unified site plan.
 - Minimum Building Setback
 - from all Property lines: 50 feet
 - Maximum Building Height: 45 feet
 - Maximum Impervious Area: 75 percent
- 2. The subject property shall be subject to buffering and screening requirements of Section 6.06.06 of the Hillsborough County Land Development Code. The following standards shall comply.
 - 2.1 A minimum of 20-foot buffer with Type "B" screening shall be provided along the perimeter of the property.
- 3. The proposed area designated as a private park shall consist of a total of +/- 3.73 acres. The uses within the private park (open to the pubic) shall include the following elements: walking paths, bicycle rack, benches, shade trees, observation deck, dog park, wayfinding signage, pond, and open space.
- 4. Since the developer is proposing a publicly accessible park which will be privately owned and maintained by the property owner, public access to the property must be ensured. As such, prior to or concurrent with the initial increment of development, the developer shall record in the Official Records of Hillsborough County a public access easement over the sidewalks and driveways which connect the proposed publicly accessible park with the vehicular and pedestrian access on Clewis Avenue and the pedestrian access connection between the apartment complex and the park. Said vehicular and pedestrian on Clewis Avenue shall be ungated.
- 5. The project shall be permitted one full access connection on Clewis Avenue serving the residential development and one full access connection on Clewis Avenue to serve the publicly accessible park.
- 6. If PD 22-0682 is approved, the County Engineer will approve a Design Exception (dated May 18, 2022) which was found approvable by the County Engineer (on May 31, 2022) for Clewis Avenue substandard road improvements. As Clewis Avenue is a substandard local roadway, the developer will be required to construct +/-1,530 feet of new 5-foot sidewalk on the west side of the roadway along the project frontage and south to the existing sidewalk.
- 7. Notwithstanding anything on the PD site plan or herein these conditions to the contrary, bicycle and pedestrian access may be permitted anywhere along the project boundaries.
- 8. The subject rezoning includes parcels that are within the Urban Service Area and would require connection to the County's potable water and wastewater systems. Approval of this application does not ensure that water will be available at the time when the applicant seeks permits to actually develop.

June 13, 2022 August 25, 2022

- 9. Approval of this zoning petition by Hillsborough County does not constitute a guarantee that the Environmental Protection Commission of Hillsborough County (EPC) approvals/permits necessary for the development as proposed will be issued, does not itself serve to justify any impact to wetlands, and does not grant any implied or vested right to environmental approvals.
- 10. The construction and location of any proposed wetland impacts are not approved by this correspondence, but shall be reviewed by EPC staff under separate application pursuant to the EPC Wetlands rule detailed in Chapter 1-11, Rules of the EPC, (Chapter 1-11) to determine whether such impacts are necessary to accomplish reasonable use of the subject property.
- 11. Prior to the issuance of any building or land alteration permits or other development, the approved wetland / other surface water (OSW) line must be incorporated into the site plan. The wetland/ OSW line must appear on all site plans, labeled as "EPC Wetland Line", and the wetland must be labeled as "Wetland Conservation Area" pursuant to the Hillsborough County Land Development Code (LDC).
- 12. Final design of buildings, stormwater retention areas, and ingress/egresses are subject to change pending formal agency jurisdictional determinations of wetland and other surface water boundaries and approval by the appropriate regulatory agencies.
- 13. Prior to Preliminary Plat or Site Development Plan approval, all trees qualifying as Grand Oaks as defined by the Land Development Code and as confirmed by the Natural Resource staff of Planning and Growth Management Department shall be shown on the Preliminary Plat or Site Development Plan. The location of vehicular use areas, buildings and stormwater treatment ponds may be modified to meet Grand Oak and other tree preservation and/or natural resource requirements of the Land Development Code provided the required building setback, buffer areas and building massing requirements are maintained. Notwithstanding the modifications allowed pursuant to this condition, the developer acknowledges that the Grand Oak, tree preservation and/or natural resource requirements may prevent development of the maximum number of units permitted by the rezoning.
- The proposed site falls within Zone "A" on the Airport Height Zoning Map. Any structure including 14. construction equipment that exceeds 70 feet Above Mean Sea Level or requested by FAA may require an Airport Height Zoning Permit and must be reviewed by the Airport Zoning Director.
- 15. If the notes and/or graphics on the site plan are in conflict with specific zoning conditions and/or the Land Development Code (LDC) regulations, the more restrictive regulation shall apply, unless specifically conditioned otherwise. References to development standards of the LDC in the above stated conditions shall be interpreted as the regulations in effect at the time of preliminary site plan/plat approval.
- 16. The Development of the project shall proceed in strict accordance with the terms and conditions contained in the Development Order, the General Site Plan, the land use conditions contained herein, and all applicable rules, regulations, and ordinances of Hillsborough County.
- 17. In accordance with LDC Section 5.03.07.C, the certified PD general site plan shall expire for the internal transportation network and external access points, as well as for any conditions related to the internal transportation network and external access points, if site construction plans, or equivalent thereof, have not been approved for all or part of the subject Planned Development within 5 years of the effective date of the PD unless an extension is granted as provided in the LDC. Upon expiration, re-certification of the PD General Site Plan shall be required in accordance with provisions set forth in LDC Section 5.03.07.C.

APPLICATION NUMBER:	PD 22-0682
ZHM HEARING DATE:	June 13, 2022
BOCC LUM MEETING DATE:	August 25, 2022

Zoning Administrator Sign Off:

J/Brian Grady Fri Jun 3 2022 08:34:45

SITE, SUBDIVISION AND BUILDING CONSTRUCTION IN ACCORDANCE WITH HILLSBOROUGH COUNTY SITE DEVELOPMENT PLAN & BUILDING REVIEW AND APPROVAL.

Approval of this re-zoning petition by Hillsborough County does not constitute a guarantee that the project will receive approvals/permits necessary for site development as proposed will be issued, nor does it imply that other required permits needed for site development or building construction are being waived or otherwise approved. The project will be required to comply with the Site Development Plan Review approval process in addition to obtain all necessary building permits for on-site structures.

B. HEARING SUMMARY

This case was heard by the Hillsborough County Land Use Hearing Officer on June 13, 2022. Mr. Brian Grady of the Hillsborough County Development Services Department introduced the petition.

Applicant

Ms. Elise Batsel spoke on behalf of the applicant. Ms. Batsel presented the rezoning request and provided testimony as reflected in the hearing transcript, a copy of which is attached to and made a part of this recommendation.

Mr. David Smith provided expert testimony on planning issues related to the rezoning request as reflected in the hearing transcript, a copy of which is attached to and made a part of this recommendation.

Development Services Department

Mr. Tim Lampkin, Hillsborough County Development Services Department, presented a summary of the findings and analysis as detailed in the staff report previously submitted into the record.

Planning Commission

Ms. Melissa Lienhard, Hillsborough County City-County Planning Commission, presented a summary of the findings and analysis as detailed in the Planning Commission report previously submitted into the record.

Proponents

The hearing officer asked whether there was anyone at the hearing in person or online to speak in support of the application. There were none.

Opponents

The hearing officer asked whether there was anyone at the hearing in person or online to speak in opposition to the application. There were none.

Development Services Department

Mr. Grady stated Development Services Department had nothing further.

Applicant Rebuttal

Ms. Batsel stated the applicant had nothing further.

The hearing officer closed the hearing RZ-PD 22-0682.

C. EVIDENCE SUMBITTED

Ms. Batsel submitted into the record at the hearing a copy of the applicant's presentation packet.

D. FINDINGS OF FACT

- 1. The Subject Property consists of approximately 17 acres at 4504 Clewis Avenue, Tampa, located on the west side of Clewis Avenue, north of State Road 574.
- 2. The Subject Property is designated CMU-12 on the Future Land Use Map and is zoned PD 06-0468 and AS-0.4.
- 3. The Subject Property is in the Urban Services Area and is within the geographical boundaries of the East Lake Orient Park Community Plan.
- 4. The Subject Property consists of 15.67 acres zoned PD 06-0468, which allows 180 townhome units, and approximately 1.33 acres zoned AS-0.4 (Agricultural, Single-Family Estate) zoning. The AS-0.4 portion of the Subject Property is developed with a single-family dwelling.
- 5. The applicant is requesting to rezone the Subject Property to allow a 264-unit apartment complex, four carriage apartment units, and a 3.73-acre publicly accessible privately owned park with amenities. Planning Commission staff found the requested rezoning complies with Future Land Use (FLU) policies 19.1 and 19.2, which require two land uses for projects in CMU-12 land use category that are 10 or more acres. The secondary use exceeds the minimum size of 10 percent of the site.
- 6. The applicant is requesting a 500-foot flex of the UMU-20 land use designation to the south, which is 8.1 acres. Planning Commission staff found the proposal is consistent with the flex provisions at FLU policies 7.2 and 7.3 and the proposed density applying the flex provisions is consistent with the intended density for the CMU-12 land use category. Planning Commission staff found the proposed density is compatible with the existing character of development in the area.
- 7. The applicant requested a Design Exception for Clewis Avenue substandard roadway improvements, which the County Engineer found approvable. The developer will be required to construct 1,530 feet +/- of new 5-foot sidewalk on the west side of the roadway along the project frontage and south to the existing sidewalk.
- 8. The area surrounding the Subject Property is predominantly a mixture of single and multi-family residential, with a mobile home park to the northeast. The Hillsborough River bypass canal is located immediately to the west. The Subject Property is in proximity to Sabal Park, which is an employment center, and is within the Interstate 75 corridor, which encourages urban-level intensities.
- 9. Adjacent uses include properties to the north and northeast zoned AS-0.4, some of which are vacant and others developed in single-family residential and a mobile home park; properties to the south zoned AS-0.4 and IPD-2 developed in single-

family homes; properties to the east zoned AS-1, RMC-12, and PD and developed with single-family homes and mobile homes; the bypass canal to the west.

- 10. Development Services staff found the request approvable with the conditions enumerated in the staff report based on the applicant's general site plan submitted May 24, 2022.
- 11. Planning Commission staff found the proposed rezoning meets the intent of the East Lake Orient Park Community Plan, which seeks new park and recreation facilities in conjunction with approval of new residential development. Planning Commission staff found the request compatible with the existing and planned development pattern in the surrounding area and consistent with the *Future of Hillsborough Comprehensive Plan for Unincorporated Hillsborough County*, subject to the conditions proposed by Development Services Department.

E. FINDINGS OF COMPLIANCE OR NON-COMPLIANCE WITH COMPREHENSIVE PLAN

The proposed request for a rezoning to Planned Development is in compliance with, and does further the intent of the Goals, Objectives, and Policies of the *Future of Hillsborough Comprehensive Plan for Unincorporated Hillsborough County* and is compatible with the existing and planned development pattern found in the surrounding area.

F. CONCLUSIONS OF LAW

A development order is consistent with the comprehensive plan if "the land uses, densities or intensities, and other aspects of development permitted by such order...are compatible with and further the objectives, policies, land uses, and densities or intensities in the comprehensive plan and if it meets all other criteria enumerated by the local government." § 163.3194(3)(a), Fla. Stat. (2022). Based on the evidence and testimony submitted in the record and at the hearing, including reports and testimony of Development Services Staff and Planning Commission staff, applicant's testimony and evidence, there is substantial competent evidence demonstrating the requested rezoning to Planned Development is consistent with the *Future of Hillsborough Comprehensive Plan for Unincorporated Hillsborough County*.

G. SUMMARY

The applicant is requesting to rezone the Subject Property to allow a 264-unit apartment complex, four carriage apartment units, and a 3.73-acre publicly accessible privately owned park with amenities. The applicant is requesting a 500-foot flex of the UMU-20 land use designation to the south, which is 8.1 acres. The applicant requested a Design Exception for Clewis Avenue substandard roadway improvements, which the County Engineer found approvable.

H. RECOMMENDATION

Based on the foregoing Findings of Fact and Conclusions of Law, this recommendation is for APPROVAL of the rezoning to Planned Development subject to the conditions enumerated in the staff report based on the applicant's general site plan submitted May 24, 2022.

Pamela Jo Hatley Pamela Jo Hatley PhD, D

Land Use Hearing Officer

July 6, 2022 Date:

Hearing Transcript

	Page 1 SBOROUGH COUNTY, FLORIDA D OF COUNTY COMMISSIONERS
IN RE: ZONE HEARING MASTE HEARINGS)) ER)))
	NG HEARING MASTER HEARING I OF TESTIMONY AND PROCEEDINGS
BEFORE:	PAMELA JO HATLEY Land Use Hearing Master
DATE:	Monday, June 13, 2022
TIME:	Commencing at 6:00 p.m. Concluding at 11:56 p.m.
PLACE:	Robert W. Saunders, Sr. Public Library Ada T. Payne Community Room 1505 N. Nebraska Avenue Tampa, Florida 33602
Reported via	Cisco Webex Videoconference by:
Exec Uln 13555 <i>A</i>	nristina M. Walsh, RPR cutive Reporting Service merton Business Center Automobile Blvd., Suite 130 Clearwater, FL 33762 (800) 337-7740

Executive Reporting Service 20 of 35

	Page 267		
1	HILLSBOROUGH COUNTY, FLORIDA BOARD OF COUNTY COMMISSIONERS		
2	ZONING HEARING MASTER HEARINGS		
3	June 13, 2022		
4	ZONING HEARING MASTER: PAMELA JO HATLEY		
5	-10		
6	D13: Application Number: RZ-PD 22-0682 Applicant: Falcone & Associates, LLC		
7	Location: 4504 Clewis Ave. Folio Number: 040483.0000		
8	Acreage: 17 acres, more or less		
9	Comprehensive Plan: CMU-12 Service Area: Urban		
10	Existing Zoning: PD 06-0468 and AS-0.4 Request: Rezone to Planned Development		
11			
12			
13			
14			
15			
16			
17			
18			
19			
20			
21			
22			
23			
24			
25			

Executive Reporting Service 21 of 35

Page 268 1 MR. GRADY: The next item is agenda item 2 D-13 is Rezoning-PD 22-0682. The applicant is 3 Falcone & Associates, LLC. The request is for 4 rezone from PD and AS-0.4 to Planned Development. 5 Tim Lampkin will provide staff 6 recommendation after presentation by the applicant. 7 HEARING MASTER HATLEY: Okay. 8 MS. BATSEL: Good evening. Madam Hearing Officer and Mr. Grady, I do have documents to 9 submit into the record. 10 11 HEARING MASTER HATLEY: Okay. MS. BATSEL: I do have a PowerPoint. 12 Thank 13 For the record, Elise Batsel with Stearns, you. 14 Weaver, Miller, 401 East Jackson Street. 15 I have submitted a copy of our presentation 16 as well as resumés for experts this evening. Next 17 slide. We're here with all of our team members 18 from anyone from Falcone & Associates. The 19 developer, we have our traffic engineer, Steve 20 Henry, as well as our legal and planning team. Next slide. 21 22 So this property is generally located on the 23 Tampa Bay Bypass Canal between Dr. Martin Luther 24 King Jr. Boulevard and I-4. The canal is 25 immediately to the west of the property. It does

Executive Reporting Service 22 of 35

Page 269 contain plus or minus 17 acres. Next slide. 1 2 The Future Land Use and zoning designations 3 are respectfully CMU-12 and the zoning is PD and a 4 little sliver there you can see of as AS. Next 5 slide. 6 So this is a very interesting area. It's 7 residential. There are mobile home communities, 8 multifamily communities, and single-family scattered throughout. 9 10 The area is predominantly scattered for those uses as well as it is within the 11 Interstate-75 corridor, which encourages urban 12 13 level densities. I think that's very important as 14 we look at this particular property. 15 There is commercial further to the north 16 along MLK Jr. Boulevard, and to the -- sorry, to 17 the south and to the north along I-4. This is kind 18 of sandwiched in between. Next slide. 19 So our request this evening is for 268 20 multifamily units and amenities. We do have a 21 second use on the property to comply with 19.1 of 22 the Comprehensive Plan. We developed a public --23 I'm sorry, a private park that will be open to the 24 public and amenitize that. Talk a little bit more 25 about that.

Executive Reporting Service 23 of 35

We are requesting a flex from the adjacent 1 2 UMU-20. We have satisfied all of the flex provisions and we'll talk about that as well. 3 We 4 are not asking for any variations or waivers to the 5 Land Development Code. 6 There is one roadway design exception, and 7 we have our transportation engineer here to speak 8 as well as Mr. Perez, I believe, is on the line as well. Next slide. 9 This is the southern half of the property. 10 11 This is really the unit-type layout, which is south 12 of the park. As you can see, we have various

13 apartment buildings as well as four -- we call them 14 cottage units. They're above garage units. They 15 kind of add a diversity of housing types to this 16 development.

17 Our proposed density is only 15.7 dwelling 18 units per acre. We're not asking for the max under 19 the flex. Next slide. So the park, which is on 20 the northern portion of the property, which will be 21 open to the public, we did work with Planning 22 Commission and your Development Services staff to 23 come up with a condition that this park would include a variety of things. 24

A walking path, bicycle racks, benches, an

Executive Reporting Service 24 of 35

25

observation deck, a small dog park, a way-finding signage as well as open space as you can see. Next slide.

At this point in time I want to turn it over to David Smith, our planning expert, to talk about compatibility as well as consistency with the Comprehensive Plan.

MR. SMITH: Good evening. David Smith, 401 East Jackson Street, 33602, representing Falcone.

Elise has done a very good framing of the development and its location. The property is located, as you can see on the graphic, in the black square.

14This area is targeted for urban level15development throughout the -- in the Comprehensive16Plan. Other areas in the lighter shades are more17suburban in nature or are not residential18whatsoever as you get into Sabal Park and over19towards the fairgrounds and I-4. Next slide,20please.

Looking at the property CMU-12 requires a PD development. That is why we are here today with that. It allows residential and community uses. The proposed development which proposes residential, a variety of housing types.

Executive Reporting Service 25 of 35

4

5

6

7

8

9

1 As you can see from the site plan, we're 2 talking about multiple building, different shapes. 3 So it's not a uniformed presentation. It doesn't 4 create that walled effect of multifamily 5 development sometime can result in. 6 The area surrounding us has a mix of low 7 density, high density. And I think this is a very 8 good infill-type development. As you come from MLK from the Employment Centers of Sabal and the 9 Employment Centers of 301, you have multifamily 10 11 development coming up to the north and progressing 12 in the corridor. And as you come down from the 13 northern side, there's higher density development off of the commercial sides. 14 15 So this is a very typical situation where 16 you have UMU-20 land use, CMU-12 land use in parts 17 of the community that have been developed at very 18 low densities, and these become prime opportunities 19 for infill development. 20 As indicated, there's no waivers requested. 21 Typically, when you have the residential 22 development that is in an infill situation with low 23 density residential in proximity, you would have 24 several waivers that are typically asked for. 25 We think that this adds to the compatibility

Executive Reporting Service 26 of 35

Page 273 of the project but also the consistency with the 1 2 Comprehensive Plan. Planning Commission, as usual, 3 does a very good job of listing all the policies. 4 This slide just goes through a few of those, 5 which is typical. Again, we're trying to direct 6 population to the Urban Service Area. We are 7 trying to make sure we have compatible development 8 with mass, height, scale, bulk, and massing of the buildings. 9 We're utilizing the flex. The flex does 10 11 meet those criteria. We have the availability of 12 public services. We have compatibility with the 13 surrounding uses by virtue of the placement of the 14 buildings. 15 They're not asking for those reductions in 16 waiver from the two to one in particular. As 17 buildings get higher, there's usually a two-to-one 18 setback, and we meet or exceed those criteria. 19 And the goals and objectives of the 20 Comprehensive Plan are to increase the density and 21 utilize the property efficiently when we have these 22 higher land uses categories in the county. 23 So we also are looking at the neighborhood, 24 excuse me, objectives and which is the creation of like or similar uses. Residential is the 25

Executive Reporting Service 27 of 35

predominant use in the area. We could propose another type of secondary use, but we felt that this private park open to the public was more of a community benefit and provides that second use but also at the same time becoming sensitive to the neighbors.

7 When we look at the East Lake Orient 8 Community Plan, we also have just coincidently a 9 plan that talks about increasing recreational 10 opportunities in trying to maintain the opportunity 11 for people to enjoy the bypass canal.

12 This proposed park will accomplish both of 13 those opportunities. It will go all the way down 14 to the bypass, and it will provide an overlook so 15 people can -- technically, right now, you probably 16 can't get to the water's edge without crossing 17 private property.

18 But in this case, we provide that 19 opportunity with this project. Looking at 20 compatibility, I've kind of touched on a little 21 bit. We're surrounded by diverse housing types. 22 We're proposing a mixed-use multifamily 23 development. 24 We're nearby employment centers, which is 25 where you would like to have the opportunity for

Executive Reporting Service 28 of 35

1

2

3

4

5

6

Page 274

Page 275 shorter trips to employment opportunities in the 1 2 area. The buffers comply or exceed the Land 3 Development Code requirements. 4 Setbacks comply with those setbacks in the 5 two to one and the appropriate height for a 6 mixed-use area, we're looking at a property that is similar to other apartment buildings in the area. 7 8 So with that conclusion is Development Services staff finds it approvable. The Planning 9 10 Commission finds it consistent and supports the 11 vision map and it the community plan and 12 respectfully request a recommendation of approval. 13 Glad to answer any questions. 14 HEARING MASTER HATLEY: Thank you. 15 Development Services. 16 MR. LAMPKIN: Hello. Tim Lampkin, 17 Development Services. 18 And you can see the screen, I'm assuming. 19 The site is located in East Lake Orient Park 20 community. It's located on the west side of Clewis 21 The surrounding area is predominately a Avenue. 22 mixture of single multifamily residential. 23 There is a mobile home park to the east. 24 And the Hillsborough River Bypass Canal is located 25 immediately to the west of the subject site. The

Executive Reporting Service 29 of 35

Page 276 Future Land Use is Community Mixed-Use-12. 1 The 2 property is located in the Urban Service Area. 3 Typical uses in the CMU-12 include 4 residential, community scale, retail, office uses, 5 research corporate park uses, light industrial, 6 multipurpose, cluster, residential, mixed-use 7 projects at appropriate locations. 8 To the subject property includes mostly an 9 existing PD and then there is a smaller portion that's AS-04. To the north is AS-0.4 zoning. 10 The 11 existing use is single-family vacant and mobile 12 home park. 13 To the south is the same designation and 14 interstate is PD and single-family homes -- I think 15 this is the slide from the previous. Hold on. Oh, 16 no, it is. Sorry. And then to the west is Tampa 17 Bypass Canal of the existing use is Tampa Bypass 18 Canal. 19 To the east is single-family mobile homes and to the south are single-family mobile homes and 20 21 the IPD-2 and the AS-0.4 and the AS-1. Here is the 22 It's site plan the applicant just showed. approximately 6.08-acre unified development 23 24 consisting of two areas, and this is actually 25 from -- the request is -- sorry, is to develop a

Executive Reporting Service 30 of 35

Page 277 17-acre unified development consisting of 264-unit 1 2 apartment complex, an additional four apartment units, and 3.7-acre publicly accessible privately 3 owned park with amenities. 4 5 The park will be owned and maintained by the 6 multifamily apartment complex. The applicant 7 requested to rezone the site to PD to develop a 8 maximum of 268 units and a publicly accessible park which is located here. 9 10 Pursuant to -- as the applicant stated, pursuant to Section 6.06.06 addressing capability, 11 12 the applicant has not requested any waivers of 13 that. The applicant also does not request any variations to the Land Development Code 6.06.00. 14 15 And the site will comply with and conform to all 16 other applicable policies and applications. 17 And that concludes staff's presentation 18 unless there are questions. Staff finds the 19 request approvable. 20 HEARING MASTER HATLEY: All right. Thank 21 you. 22 Planning Commission. 23 MS. LIENHARD: Melissa Lienhard, Planning 24 Commission staff. 25 The subject property is located in the

Executive Reporting Service 31 of 35

Community Mixed-Use-12 Future Land Use Category. It is in the Urban Service Area and also located within the limits of the East Lake Orient Park Community Plan.

5 The applicant requests to rezone the site to 6 Planned Development to develop a maximum 268 dwelling units in a publicly accessible park. 7 The 8 proposed residential density in the Urban Service Area is compatible with the existing character of 9 10 development in the area as it is surrounded by the Community Mixed-Use-12 and Urban Mixed-Use-20 11 12 designations for single-family residential and 13 mobile homes.

14 The proposal is consistent with the flex 15 provision Policies 7.1 -- I'm sorry, 7.2 and 7.3 of 16 the Future Land Use Element. The applicant is 17 proposing a density of 268 units, which is 18 approximately 15.7 dwelling units per acre.

19The request includes a 500-foot flex of the20UMU-20 to the south, which is 8.1 acres. The21proposed density utilizing the flex provision is22consistent with the intended density for the CMU-1223Future Land Use Category.

The proposed rezoning meets the intent of Objective 16 and Policy 16.2, 16.3, and 17.7 with

Executive Reporting Service 32 of 35

1

2

3

4

Page 279 regard to compatibility. The proposal includes 1 2 appropriate setbacks, landscape buffers, and 3 fencing around the perimeter of the property. In 4 addition, the stormwater retention on the north 5 part of the property serves as single-family residential that's located to the north. 6 7 The proposed residential apartments and 8 public park is consistent -- I'm sorry, publicly accessible park is consistent with the residential 9 10 density and neighborhood uses that are intended in 11 the CMU-12 Future Land Use Category. 12 Objective 19 and associated Policies 19.1 13 and 19.2 require two land uses for projects in the 14 CMU-12 category that are 10 acres or greater in 15 size. 16 The secondary use must be at least 17 10 percent of the site. The proposal includes a 18 publicly accessible park that is 3.73 acres in size 19 which exceeds this requirement. 20 The applicant has committed to park 21 amenities including walking, bike racks, benches, 22 shade trees, way-finding signage, observation deck, 23 dog park, pond, and open space, which have been 24 memorialize in the conditions of approval. 25 The subject site meets the intent of the

Executive Reporting Service 33 of 35

East Lake Orient Park Community Plan. The plan seeks new park and recreational facilities in conjunction with the approval of new residential development.

In addition, the community plan states the Tampa Bypass Canal should be enjoyed by all, which the proposed park would help facilitate. Finally, the plan seeks to create housing opportunities for a diverse population and income level.

10 The development proposal meets the intent of 11 the housing goals and plan. Based upon those 12 considerations, Planning Commission staff finds the 13 proposed Planned Development consistent with the 14 Future of Hillsborough Comprehensive Plan for 15 unincorporated Hillsborough County subject to the 16 conditions proposed by Development Services. Thank 17 you.

18 HEARING MASTER HATLEY: Okay. Thank you. 19 Is there anyone here or online who wishes to speak 20 in support of this application? I don't see 21 anyone. 22 Is there anyone here or online who wishes to 23 speak in opposition to this application? All 24 right. I don't see anyone. 25

Executive Reporting Service 34 of 35

Development Services, anything further?

1

2

3

4

5

6

7

8

9

		Page 281
1	MR. GRADY: Nothing further.	
2	HEARING MASTER HATLEY: All right.	
3	Applicant? All right. Thank you.	
4	This will close the hearing on PD	22-0682.
5		
6		
7		
8		
9		
10		
11		
12		
13		
14		
15		
16		
17		
18		
19		
20		
21		
22		
23		
24		
25		

Executive Reporting Service 35 of 35

T



Hillsborough County City-County Planning Commission

Unincorporated Hillsborough County Rezoning		
Hearing Date: June 13, 2022 Report Prepared: June 1, 2022	Petition: PD 22-0682 4504 Clewis Avenue West side of Clewis Avenue, north of State Road 574	
Summary Data:		
Comprehensive Plan Finding:	CONSISTENT	
Adopted Future Land Use:	Community Mixed Use-12 (12 du/ga; 0.50 FAR)	
Service Area:	Urban	
Community Plan:	East Lake Orient Park	
Rezoning Request:	Rezone from Planned Development (PD) to PD to develop a maximum of 268 dwelling units and a park open to the public	
Parcel Size (Approx.):	17 +/- acres	
Street Functional Classification:	Clewis Avenue – Local State Road 574 – State Principal Arterial	
Locational Criteria:	N/A	
Evacuation Area:	C, D & E	



Plan Hillsborough planhillsborough.org planner@plancom.org 813 – 272 – 5940 601 E Kennedy Blvd 18th floor Tampa, FL, 33602

<u>Context</u>

- The subject site is located on the west side of Clewis Avenue, north of State Road 574 on approximately 17 acres. The site is in the Urban Service Area and within the limits of the East Lake Orient Park Community Plan.
- The site has a Future Land Use designation of Community Mixed Use-12 (CMU-12), with typical uses such as residential, community scale retail commercial, office uses, research corporate park uses, light industrial multi-purpose and clustered residential and/or mixed-use projects at appropriate locations.
- The subject site is surrounded by CMU-12 to the north, east and west, and Urban Mixed Use-20 (UMU-20) to the south. The Tampa Bypass Canal is located immediately to the west, and there is single family residential and a mobile home park to the north, east and south.
- The subject site is zoned Planned Development (PD) and Agricultural, Single-Family Estate (AS-0.4). In the general vicinity, the site is mainly surrounded by PD and AS-0.4 zoning.
- The applicant requests to rezone the site to PD to develop a maximum of 268 dwelling units and a publicly accessible park. The request includes a flex of the Urban Mixed Use-20 (UMU-20) Future Land Use designation to the south (8.1 acres).

Compliance with Comprehensive Plan:

The following Goals, Objectives and Policies apply to this rezoning request and are used as a basis for a consistency finding.

Future Land Use Element

Urban Service Area

Objective 1: Hillsborough County shall pro-actively direct new growth into the urban service area with the goal that at least 80% of all population growth will occur within the USA during the planning horizon of this Plan. Within the Urban Service Area, Hillsborough County will not impede agriculture. Building permit activity and other similar measures will be used to evaluate this objective.

Policy 1.4: Compatibility is defined as the characteristics of different uses or activities or design which allow them to be located near or adjacent to each other in harmony. Some elements affecting compatibility include the following: height, scale, mass and bulk of structures, pedestrian or vehicular traffic, circulation, access and parking impacts, landscaping, lighting, noise, odor and architecture. Compatibility does not mean "the same as." Rather, it refers to the sensitivity of development proposals in maintaining the character of existing development.

Relationship to the Future Land Use Map

Policy 7.3:

The land use category boundaries may be considered for interpretation as flexible boundaries in accordance with the Flex Provision as follows:

- Through application of the flex provision, the land use category boundaries shall be deemed to extend beyond the precise line to include property adjoining or separated by a man made or natural feature from the existing boundary line.
- The line may be relocated a maximum of 500 feet from the existing land use boundary of the adopted Land Use Plan Map. Right-of-Way is not included in the measurement of the 500 foot flex.
- No new flexes can be extended from an existing flexed area.
- All flexes must be parallel to the land use category line.
- Flexes are not permitted in the Rural Area or in areas specified in Community Plans. Flexes are also not permitted from the Urban Service Area into the Rural Area. All flexes in the Rural Area approved prior to July 2007 are recognized and are not to be considered non-conforming.
- Flexes to increase residential density are not permitted in the Coastal High Hazard Area.
- Flexes are not permitted from a municipality into the unincorporated county.
- A flex must be requested as part of planned development or site plan oriented rezoning application. Major Modification to approved zoning that changes the intensity, density or the range of uses will require that the previous flex request be re-evaluated for consistency and a new flex request may be required.
- Applicants requesting a flex must provide written justification that they meet the criteria for a flex as outlined below.
- The Board of County Commissioners may flex the plan category boundary to recognize or grant a zoning district which is not permitted in the land use category but lies within the distance of a conforming land use category, as described above. Prior to the determination by the Board of County Commissioner, the staff of the Planning Commission shall make a recommendation on the consistency of the request with the Comprehensive Plan

Policy 7.4:

The criteria for consideration of a flex request are as follows:

- The availability and adequacy of public facilities to serve the proposed development accommodated by the flex;
- The compatibility with surrounding land uses and their density and intensity;
- The utilization of the flex furthers other goals, objectives and policies of the Future Land Use Element.

Land Use Categories

Objective 8: The Future Land Use Map will include Land Use Categories which outline the maximum level of intensity or density and range of permitted land uses allowed and planned for an area. A table of the land use categories and description of each category can be found in Appendix A.

Policy 8.1: The character of each land use category is defined by building type, residential density, functional use, and the physical composition of the land. The integration of these factors sets the general atmosphere and character of each land use category. Each category has a range of potentially permissible uses which are not exhaustive, but are intended to be illustrative of the character of uses permitted within the land use designation. Not all of those potential uses are routinely acceptable anywhere within that land use category.

Relationship to Land Development Regulations

Objective 9: All existing and future land development regulations shall be made consistent with the Comprehensive Plan, and all development approvals shall be consistent with those development regulations as per the timeframe provided for within Chapter 163, Florida Statutes. Whenever feasible and consistent with Comprehensive Plan policies, land development regulations shall be designed to provide flexible, alternative solutions to problems.

Policy 9.1: Each land use plan category shall have a set of zoning districts that may be permitted within that land use plan category, and development shall not be approved for zoning that is inconsistent with the plan.

Policy 9.2: Developments must meet or exceed the requirements of all land development regulations as established and adopted by Hillsborough County, the state of Florida and the federal government unless such requirements have been previously waived by those governmental bodies.

Neighborhood/Community Development

Objective 16: Neighborhood Protection – The neighborhood is the functional unit of community development. There is a need to protect existing, neighborhoods and communities and those that will emerge in the future. To preserve, protect, and enhance neighborhoods and communities, all new development must conform to the following policies.

Policy 16.2: Gradual transitions of intensities between different land uses shall be provided for as new development is proposed and approved, through the use of professional site planning, buffering, and screening techniques and control of specific land uses.

Policy 16.3: Development and redevelopment shall be integrated with the adjacent land uses through:

- a) the creation of like uses; or
- b) creation of complementary uses; or

c) mitigation of adverse impacts; and

d) transportation/pedestrian connections

Policy 17.7: New development and redevelopment must mitigate the adverse noise, visual, odor and vibration impacts created by that development upon all adjacent land uses.

Mixed Use Land Use Categories

Objective 19: All development in the mixed use categories shall be integrated and interconnected to each other.

Policy 19.1: Larger new projects proposed in all mixed use plan categories shall be required to develop with a minimum of 2 land uses in accordance with the following:

- Requirements for 2 land uses will apply to properties 10 acres or greater in the RMU-35, UMU-20, and CMU-12 land use categories, and to properties 20 acres or greater in the SMU-6 and NMU-4 land use categories.
- At least 10% of the total building square footage in the project shall be used for uses other than the primary use.

Policy 19.2: In the mixed use land use categories, when two or more uses are required on the same project, then the development shall be implemented through a zoning district that demonstrates street connectivity, description of land uses, and site placement, access locations and internal connections at a minimum.

Community Design Component (CDC)

5.0 NEIGHBORHOOD LEVEL DESIGN 5.1 COMPATIBILITY

OBJECTIVE 12-1: New developments should recognize the existing community and be designed in a way that is compatible with the established character of the surrounding neighborhood.

Policy 12-1.4: Compatibility may be achieved through the utilization of site design techniques including but not limited to transitions in uses, buffering, setbacks, open space and graduated height restrictions, to affect elements such as height, scale, mass and bulk of structures, pedestrian or vehicular traffic, circulation, access and parking impacts, landscaping, lighting, noise, odor and architecture.

Livable Communities Element: East Lake Orient Park Community Plan

Parks, Recreation, and Natural Resources – Protect and enhance East Lake-Orient Park's natural environment.

- Seek new park and recreation facilities in conjunction with the approval of new residential development.
- The Hillsborough River and the Tampa By-Pass Canal are key community assets that should be enjoyed by all. Public access should be maintained in all new developments adjacent to these resources.

Housing – Create housing opportunities.

• Support affordable housing opportunities that accommodate a diverse population and income levels and promote home ownership.

Staff Analysis of Goals Objectives and Policies:

The subject site is located on the west side of Clewis Avenue, north of State Road 574 on approximately 17 acres. The site is in the Urban Service Area and within the limits of the East Lake Orient Park Community Plan. The applicant requests rezone the site to PD to develop a maximum of 268 dwelling units and a publicly accessible park. The request includes a flex of the Urban Mixed Use-20 (UMU-20) Future Land Use designation to the south (8.1 acres).

The subject site is in the Urban Service Area where according to Objective 1 of the Future Land Use Element (FLUE), 80 percent of the county's growth is to be directed. Policy 1.4 requires all new developments to be compatible with the surrounding area, noting that "Compatibility does not mean "the same as." Rather, it refers to the sensitivity of development proposals in maintaining the character of existing development." The proposed residential density in the Urban Service Area is compatible with the existing character of development in the area as it is surrounded by the CMU-12 and UMU-20 designation with single family residential and mobile homes.

The proposal is consistent with the Flex Provision Policies 7.2 and 7.3. The applicant is proposing a density of 268 units, which is approximately 15.7 dwelling units per acre. The

request includes a 500' flex of the UMU-20 to the south which is 8.1 acres. The proposed density utilizing the flex provision is consistent with the intended density for the CMU-12. The density calculations are as follows: 12 du/ga x 8.9 acres of CMU-12 = 106 units, 20 du/ga x 8.1 acres of UMU-20 = 162 units, which totals 268 residential units.

The proposed rezoning meets the intent of Objective 16 and policies 16.2, 16.3, and 17.7. The proposal includes appropriate setbacks, landscape buffers and fencing around the perimeter of the property. In addition, the stormwater retention area in the park on the north side of the property serves as a buffer from the single family residential to the north. The proposed residential apartments and public park is consistent with the residential density and neighborhood uses that are intended in the CMU-12 Future Land Use category.

Objective 19 and associated Policies 19.1 and 19.2 require two land uses for projects in the CMU-12 that are 10 acres or greater. The secondary use must be 10% of the site. The proposal includes a publicly accessible park that is 3.73 acres in size, which exceeds this requirement. The applicant has committed to park amenities including walking paths, bike rack, benches, shade trees, wayfinding signage, observation deck, dog park, pond and open space, which have been memorialized in the Conditions of Approval.

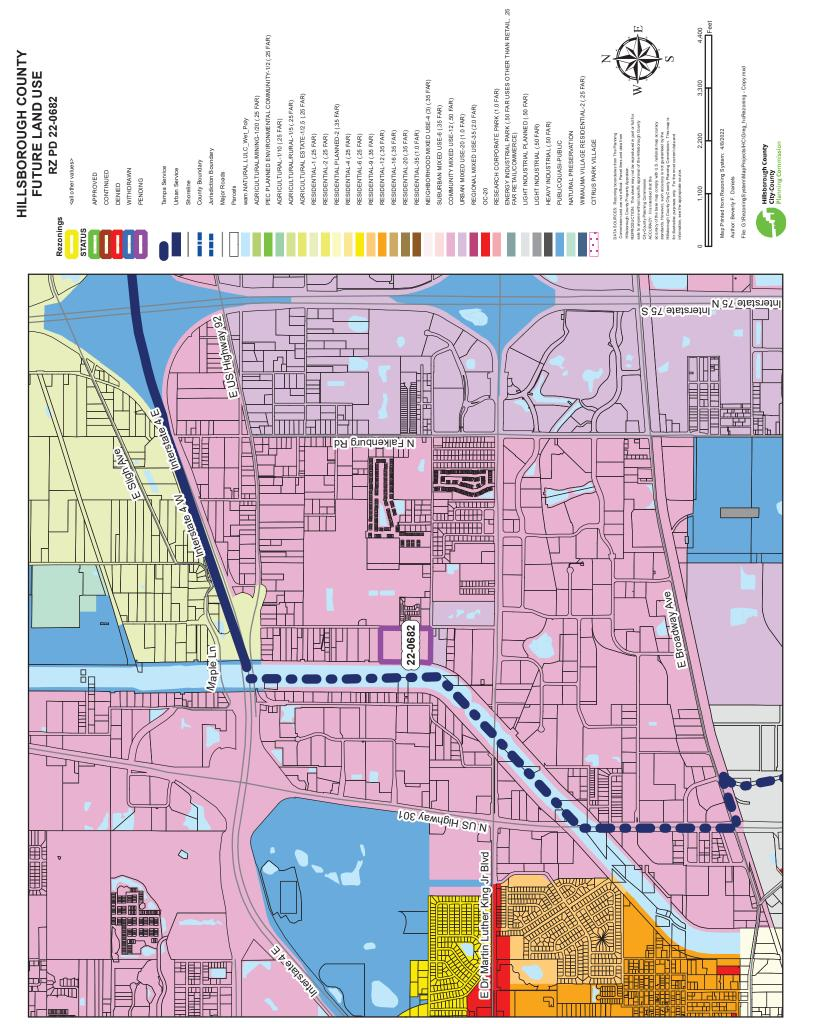
Objective 12-1 and Policy 12-1.4 of the Community Design Component (CDC) discuss how new development shall be compatible with the established character of the surrounding area. The development pattern and character of Clewis Avenue contains residential uses and therefore the proposed residential use is compatible with the surrounding development pattern.

The subject site meets the intent of the East Lake Orient Park Community Plan. The Plan seeks new park and recreation facilities in conjunction with the approval of new residential development. In addition, the Community Plan states that the Tampa Bypass Canal should be enjoyed by all, which the proposed park would help facilitate. Finally, the Plan seeks to create housing opportunities for a diverse population and income level. The proposed development meets the intent of the housing goals in the plan.

Overall, staff finds that the proposed residential apartments and publicly accessible park would facilitate growth within the Urban Service Area and supports the vision of the East Lake Orient Park Community Plan. The proposed Planned Development would allow for development that is consistent with the Goals, Objectives, and Policies of the Future Land Use Element of the *Future of Unincorporated Hillsborough County Comprehensive Plan for Unincorporated Hillsborough County*. The request is compatible with the existing development pattern found within the surrounding area.

Recommendation

Based upon the above considerations, Planning Commission staff finds the proposed Planned Development **CONSISTENT** with the *Future of Hillsborough Comprehensive Plan for Unincorporated Hillsborough County*, subject to the conditions proposed by the Development Services Department.



GENERAL SITE PLAN FOR CERTIFICATION



DEVELOPMENT SERVICES PO Box 1110, Tampa, FL 33601-1110 (813) 272-5600

HILLSBOROUGH COUNTY DEVELOPMENT SERVICES DEPARTMENT

GENERAL SITE PLAN REVIEW/CERTIFICATION

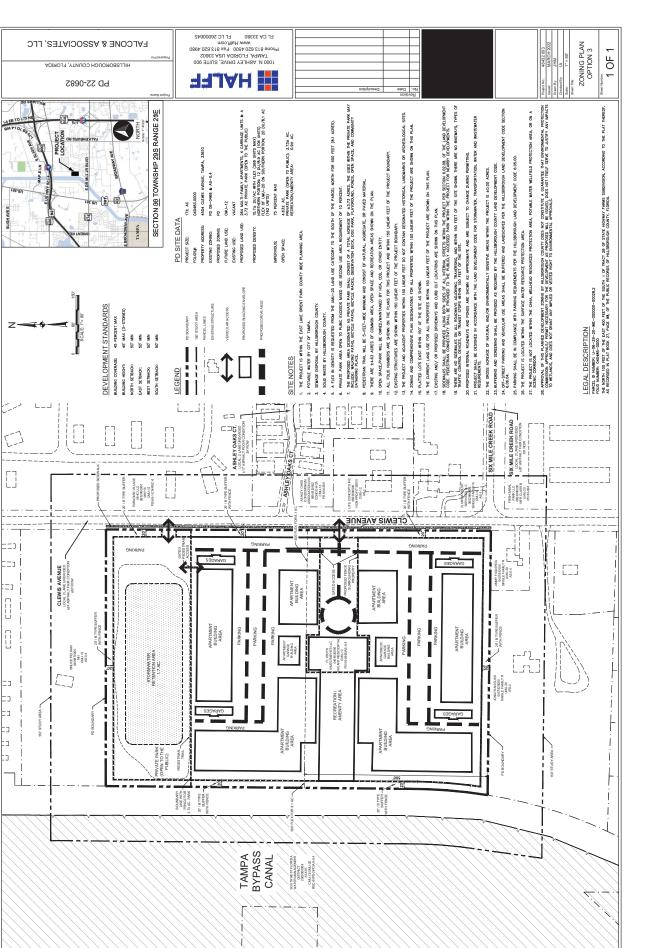
BOARD OF COUNTY COMMISSIONERS

Harry Cohen Ken Hagan Pat Kemp Gwendolyn "Gwen" Myers Kimberly Overman Mariella Smith Stacy R. White COUNTY ADMINISTRATOR Bonnie M. Wise COUNTY ATTORNEY Christine M. Beck INTERNAL AUDITOR Peggy Caskey

DEPUTY COUNTY ADMINISTRATOR Gregory S. Horwedel

Project Name: Clewis Avenue	e appartments			
Zoning File: <u>RZ-PD (22-0682)</u>	Modification: None			
Atlas Page: None	Submitted: 07/28/22			
To Planner for Review: 07/28/22	Date Due: ASAP			
S. Elise Batsel C/O Stearns Weaver Miller	813-223-4800/ ebatsel@stearnsweaver.com			
Right-Of-Way or Land Required for I	Dedication: Yes 🖌 No			
The Development Services Departm	ent HAS NO OBJECTION to this General Site Plan.			
The Development Services Departm Site Plan for the following reasons:	ent RECOMMENDS DISAPPROVAL of this General			
Reviewed by: Tim Lampkin Date: 8/2/22				
Date Agent/Owner notified of Disapp	roval:			





AGENCY COMMENTS

AGENCY REVIEW COMMENT SHEET

TO: Zoning Technician, Development Services Department

REVIEWER: Richard Perez, AICP

PLANNING AREA/SECTOR: ELOP/ Central

DATE: 5/31/2022

PETITION NO: PD 22-0682

AGENCY/DEPT: Transportation

	This agency has no comments.
	This agency has no objection.
X	This agency has no objection, subject to the listed or attached conditions.
	This agency objects for the reasons set forth below.

CONDITIONS OF APPROVAL

- 1. The project shall be permitted one full access connection on Clewis Ave. serving the residential development and one full access connection on Clewis Ave. to serve the publicly accessible park.
- 2. Since the developer is proposing a publicly accessible park which will be privately owned and maintained by the property owner, public access to the property must be ensured. As such, prior to or concurrent with the initial increment of development, the developer shall record in the Official Records of Hillsborough County a public access easement over the sidewalks and driveways which connect the proposed publicly accessible park with the vehicular and pedestrian access on Clewis Ave. and the pedestrian access connection between the apartment complex and the park.

Said vehicular and pedestrian on Clewis Ave. shall be ungated.

- 3. If PD 22-0682 is approved, the County Engineer will approve a Design Exception (dated May 18, 2022) which was found approvable by the County Engineer (on May 31, 2022) for Clewis Ave. substandard road improvements. As Clewis Ave. is a substandard local roadway, the developer will be required to construct +/-1,530 feet of new 5-foot sidewalk on the west side of the roadway along the project frontage and south to the existing sidewalk
- 4. Notwithstanding anything on the PD site plan or herein these conditions to the contrary, bicycle and pedestrian access may be permitted anywhere along the project boundaries.

PROJECT SUMMARY AND ANALYSIS

The applicant is requesting a rezoning from PD 06-0468 and AS-0.4 to Planned Development for a single parcel totaling +/- 17 ac. The PD 06-0468 is approved for 180 town home units. The proposed PD is seeking approval for up to 268 multi-family dwelling units and +/- 3.73-acre publicly accessible park which will be owned and maintained by the multi-family apartments.

As required by the Development Review Procedures Manual (DRPM), the applicant submitted a trip generation and site access analysis. Additional transportation analysis was requested by staff to evaluate the functional classification of the project access, as further discussed below in the "Transportation Infrastructure Serving the Site" section of this report. Staff has prepared a comparison of the trips potentially generated under the existing and proposed zoning designations, utilizing a generalized worst-case scenario. The information below is largely based on data from the Institute of Transportation Engineer's Trip Generation Manual, 10th Edition.

Approved Uses:

Zoning, Land Use/Size (ITE LUC)	24 Hour Two-	Total Peak Hour Trips	
	Way Volume	AM	PM
PD: 180-Units Townhome (220)	1,318	83	101
AS-0.4: 1-Unit Single Family Detached (210)	9	1	1
Total Trips:	1,327	84	102

Proposed Uses:

Zoning, Land Use/Size (ITE LUC)	24 Hour Two-	Total Peak Hour Trips	
	Way Volume	AM	PM
PD: 268-Units Multi-Family (221)	1,458	96	118
PD: 3.73-Acre Park (411)	3	0	0
Total Tri	ps: 1,461	96	118

Trip Generation Difference:

Zoning, Land Use/Size	24 Hour Two-	Total Peak Hour Trips	
	Way Volume		PM
Difference (+/-)	+134	+12	+16

The proposed rezoning is anticipated to have an increased maximum trip generation potential of 134 daily trips, 12 am and 16 pm peak hours trips for the subject site.

TRANSPORTATION INFRASTRUCTURE SERVING THE SITE

Clewis Ave. is a 2-lane, substandard, publicly maintained, local roadway characterized by +/- 10-foot wide travel lanes within a +/- 50 to 60-foot wide right-of-way along the project's frontage. There is a sidewalk on the east side of the roadway and no bicycle lanes within the vicinity of the project. The applicant's traffic study indicated that with existing and project traffic the roadway will not exceed the 5,000 AADT traffic capacity for a local roadway (after which it would be considered to be a collector roadway).

Pursuant to the Hillsborough County Transportation Technical Manual, a rural local roadway shall meet the typical section TS-7 standard. TS-7 standard includes 12-foot-wide lanes, 8-foot shoulders with 5 foot paved, and 5-foot wide sidewalks on both sides and swales within a minimum of 96 feet of right-of-way. Clewis Ave. is not included in the Hillsborough County Corridor Preservation Plan.

The applicant is requesting a design exception to construct a sidewalk along the project frontage and south of the project +/-480 feet to connect to the existing sidewalk on the west side of Clewis Ave. in lieu of improving the roadway to standard. See the Design Exception request section below for additional detail.

SITE ACCESS AND CONNECTIVITY

The PD proposes two full access connections on Clewis Ave.; one access for the multi-family residential component and a separate one for the publicly accessible park. The PD site plan also proposes gated pedestrian access between the residential and park uses.

Public access easements are being required over project driveways and sidewalks to allow for public access to the privately maintained but publicly accessible park which is being proposed. Additionally, the vehicular and pedestrian access to Clewis Ave. shall remain ungated to ensure public access.

REQUESTED DESIGN EXCEPTION: CLEWIS AVE.

As Clewis Ave. is a substandard local roadway, the applicant's Engineer of Record (EOR) submitted a Design Exception request for Clewis Ave. (May 18, 2022) to determine the specific improvements that would be required by the County Engineer. Based on factors presented in the Design Exception request, the County Engineer found the Design Exception request approvable (on May 31, 2022). The developer will be required to construct a new 5-foot sidewalk along the project frontage and extending south +/-480 feet on the west side of the roadway to connect to the existing sidewalk on the west side of Clewis Ave.

If this zoning is approved, the County Engineer will approve the Design Exception request.

ROADWAY LEVEL OF SERVICE (LOS) INFORMATION

Clewis Ave. is not a regulated roadway in the Hillsborough County 2020 Level of Service Report.

Perez, Richard

From:	Williams, Michael
Sent:	Tuesday, May 31, 2022 7:53 PM
То:	Steven Henry
Cc:	Suzanne Walker; Heinrich, Michelle; Perez, Richard; Tirado, Sheida; PW-CEIntake; Lampkin, Timothy
Subject:	FW: PD 22-0682 DE Review
Attachments:	22-0682 DEReq 05-31-22.pdf
Importance:	High

Steve,

I have found the attached Design Exception (DE) for PD 22-0682 APPROVABLE.

Please note that it is you (or your client's) responsibility to follow-up with my administrative assistant, Ingrid Padron (<u>padroni@hillsboroughcounty.org</u> or 813-307-1709) after the BOCC approves the PD zoning or PD zoning modification related to below request. This is to obtain a signed copy of the DE/AV.

If the BOCC denies the PD zoning or PD zoning modification request, staff will request that you withdraw the AV/DE. In such instance, notwithstanding the above finding of approvability, if you fail to withdraw the request, I will deny the AV/DE (since the finding was predicated on a specific development program and site configuration which was not approved).

Once I have signed the document, it is your responsibility to submit the signed AV/DE(s) together with your initial plat/site/construction plan submittal. If the project is already in preliminary review, then you must submit the signed document before the review will be allowed to progress. Staff will require resubmittal of all plat/site/construction plan submittals that do not include the appropriate signed AV/DE documentation.

Lastly, please note that it is critical to ensure you copy all related correspondence to <u>PW-CEIntake@hillsboroughcounty.org</u>

Mike

Michael J. Williams, P.E.

Director, Development Review County Engineer Development Services Department

P: (813) 307-1851 M: (813) 614-2190 E: <u>Williamsm@HillsboroughCounty.org</u> W: HCFLGov.net

Hillsborough County 601 E. Kennedy Blvd., Tampa, FL 33602

Facebook | Twitter | YouTube | LinkedIn | HCFL Stay Safe

Please note: All correspondence to or from this office is subject to Florida's Public Records law.

From: Tirado, Sheida <TiradoS@hillsboroughcounty.org> Sent: Tuesday, May 31, 2022 5:47 PM To: Williams, Michael <WilliamsM@HillsboroughCounty.ORG> Cc: Perez, Richard <PerezRL@hillsboroughcounty.org> Subject: PD 22-0682 DE Review Importance: High

Hello Mike,

The following DE for this zoning case is approvable to me, please include the following people in your email.

<u>shenry@lincks.com</u> <u>swalker@stearnsweaver.com</u> <u>HeinrichM@HillsboroughCounty.ORG</u> <u>lampkint@hillsboroughcounty.org</u> <u>PerezRL@hillsboroughcounty.org</u>

Best Regards,

Sheida L. Tirado, PE (she/her/hers)

Transportation Review Manager Development Services Department

P: (813) 276-8364 E: <u>tirados@HCFLGov.net</u> W: <u>HCFLGov.net</u>

Hillsborough County 601 E. Kennedy Blvd., Tampa, FL 33602

Facebook | Twitter | YouTube | LinkedIn | HCFL Stay Safe

Please note: All correspondence to or from this office is subject to Florida's Public Records law.





May 18, 2022

Mr. Michael Williams, PE County Engineer Development Review Director Hillsborough County 601 East Kennedy Blvd., 20th Floor Tampa, FL 33602

Re: Clewis Avenue Apartments Folio Number – 040483.0000 PD 22-0682 Lincks Project No. 22014

The purpose of this letter is to request a Design Exception to the Hillsborough County Transportation Technical Manual per Section 1.7.2 to meet Land Development Code Section 6.04.03L for Clewis Avenue from Dr. Martin Luther King Jr Boulevard to the Project Access. The developer proposes to rezone the property to Planned Development (PD) to allow following land uses:

- Multi-Family 268 Dwelling Units
- Park 1.7 Acres

The access for the subject parcel is to be as follows:

- One (1) full access to Clewis Avenue to serve the Multi-Family Development
- One (1) full access to Clewis Avenue to serve the Park

According to Hillsborough County Functional Classification Map, Clewis Avenue is a local road. The subject site is within the Hillsborough County Urban Service Area.

Table 1 provides the trip generation for the proposed development.

The request is for a Design Exception to TS-7 of the Hillsborough County Transportation Technical Manual for Clewis Avenue from the Sabal Ridge entrance to the Project Access. This segment of Clewis Avenue is currently a two (2) lane roadway. The following exceptions are requested to accommodate the proposed project:

- 1. Right of Way TS-7 has 96 feet of right of way. The existing right of way along Clewis Avenue varies between 50 and 60 feet.
- 2. Lanes TS-7 has 12 foot travel lanes. The existing lanes on Clewis Avenue are approximately 10 to 11 feet.

5023 West Laurel Street Tampa, FL 33607 813 289 0039 Telephone 8133 287 0674 Telefax www.Lincks.com Website

- 3. Shoulders TS-7 has 8 foot shoulders with 5 feet paved. There are unpaved shoulders along the segment of roadway.
- 4. Sidewalk TS-7 has 5 foot sidewalks on both sides of the roadway. There is sidewalk on the east side of Clewis Avenue to Six Mile Creek Road.

The justification for the Design Exception is as follows:

- 1. The subject parcel has limited frontage along Clewis Avenue.
- 2. The developer proposes to construct 5 foot sidewalk along the property frontage and extend the sidewalk south to connect to the existing sidewalk. This would provide a continuous sidewalk from the project to Dr. Martin Luther King Jr Boulevard.

Figure 1 illustrates the limits of the proposed improvements.

Based on the above, it is our opinion, the proposed improvements to Clewis Avenue will mitigate the impact of the project and meet the intent of the Transportation Technical Manual to the extent feasible.

Please do not hesitate to contact us if you have any questions or require any additional information. Best Regards. Steven J Henry President Lincks & Associates, Inc. P.E. #51555

Based on the information provided by the applicant, this request is:

_____ Disapproved

_____ Approved

_____ Approved with Conditions

If there are any further questions or you need clarification, please contact Sheida L. Tirado, P.E., (813) 276-8364, TiradoS@hillsboroughcounty.org.

Sincerely,

Michael J. Williams

Hillsborough County Engineer

Ľ	otal	105	0	105
eak Hoi	In Out Total	64 41 105	0	41
PM P	듸	64	01	64
ır			0	106
Peak Ho	In Out Total	24 82 106	0	82
AM F	티	24	0	24
Daily	Trip Ends	1,217	-I	1,218
	Size	268 DU's	1.7 AC	Total
Ш	LUC	221	411	
	Land Use	Multi-Family	Park	

ESTIMATED PROJECT TRIP ENDS (1)

TABLE 1

(1) Source: ITE Trip Generation Manual, 11th Edition, 2021.



FIGURE 1

APPENDIX




LINCKS & ASSOCIATES, INC.

PD PLAN



LINCKS & ASSOCIATES, INC.




HILLSBOROUGH COUNTY ROADWAY FUNCTIONAL CLASSIFICATION MAP



LINCKS & ASSOCIATES, INC.


Received May 31, 2022 Development Services



TS-4



LINCKS & ASSOCIATES, INC.



Received May 31, 2022 Development Services

3.0 TRANSPORTATION SUMMARY (FULL TRANSPORTATION REPORT IN SECTION 9 OF STAFF REPORT)

Adjoining Roadways (check if applicable)				
Road Name	Classification	Current Conditions	Select Future Improvements	
Clewis Ave.	County Local - Rural	2 Lanes ⊠ Substandard Road □Sufficient ROW Width	 Corridor Preservation Plan Site Access Improvements Substandard Road Improvements Other 	

Project Trip Generation Not applicable for this request					
	Average Annual Daily Trips	A.M. Peak Hour Trips	P.M. Peak Hour Trips		
Existing	1,327	84	102		
Proposed	1,461	96	118		
Difference (+/-)	+134	+12	+16		

*Trips reported are based on net new external trips unless otherwise noted.

Connectivity and Cross Access Not applicable for this request					
Project Boundary	Primary Access	Additional Connectivity/Access	Cross Access	Finding	
North		None	None	Meets LDC	
South		None	None	Meets LDC	
East	Х	None	None	Meets LDC	
West		None	None	Meets LDC	
Notes:		•		·	

Design Exception/Administrative Variance			
Road Name/Nature of Request Type Finding			
Clewis Ave/Substandard Roadway	Design Exception Requested	Approvable	
	Choose an item.	Choose an item.	
Notes:			

4.0 Additional Site Information & Agency Comments Summary					
TransportationObjectionsConditionsAdditionalRequestedInformation/Comments					
 Design Exception/Adm. Variance Requested Off-Site Improvements Provided 	□ Yes □N/A ⊠ No	⊠ Yes □ No	See report.		

Hartshorn, Sarah

From: Sent: To: Subject: Hartshorn, Sarah Tuesday, April 19, 2022 2:51 PM Clock, Dessa Revised Rezone Comments

Hi Dessa,

EPC has reviewed the revised site plan and request for REZ 22-0682 and has no changes to current comments.

Thank you!

Sarah Hartshorn

Environmental Scientist Wetlands Division (813)627-2600 ext. 1237 I <u>www.epchc.org</u>

Environmental Protection Commission

3629 Queen Palm Drive, Tampa, FL 33619 Our mission is *"to protect our natural resources, environment, and quality of life in Hillsborough County"* Follow us on: <u>Twitter | Facebook | YouTube</u> <u>Track Permit Applications</u>

COMMISSION

Mariella Smith CHAIR Pat Kemp VICE-CHAIR Harry Cohen Ken Hagan Gwendolyn "Gwen" W. Myers Kimberly Overman Stacy White



DIRECTORS

Janet D. Lorton EXECUTIVE DIRECTOR Elaine S. DeLeeuw Admin Division Sam Elrabi, P.E. WATER DIVISION Rick Muratti, Esq. LEGAL DEPT Reginald Sanford, MPH AIR DIVISION Steffanie L. Wickham WASTE DIVISION Sterlin Woodard, P.E. WETLANDS DIVISION

AGENCY COMMENT SHEET

REZONING				
COMMENT DATE: April 13, 2022				
PROPERTY ADDRESS: 4504 Clewis Ave, Tampa, FL				
FOLIO #: 040483.0000				
STR: 06-29S-20E				
REQUESTED ZONING: From PD (AS-0.4) to PD (CMU-12)				
FINDINGS				
YES				
4/12/22				
NA				
Wetland area in NW corner and a ditch running				
along N property line				

The EPC Wetlands Division has reviewed the proposed rezoning. In the site plan's current configuration, a resubmittal is not necessary. If the zoning proposal changes and/or the site plans are altered, EPC staff will need to review the zoning again. This project as submitted is conceptually justified to move forward through the zoning review process as long as the following conditions are included:

- Approval of this zoning petition by Hillsborough County does not constitute a guarantee that the Environmental Protection Commission of Hillsborough County (EPC) approvals/permits necessary for the development as proposed will be issued, does not itself serve to justify any impact to wetlands, and does not grant any implied or vested right to environmental approvals.
- The construction and location of any proposed wetland impacts are not approved by this correspondence, but shall be reviewed by EPC staff under separate application pursuant to the EPC Wetlands rule detailed in Chapter 1-11, Rules of the EPC, (Chapter 1-11) to determine whether such impacts are necessary to accomplish reasonable use of the subject property.
- Prior to the issuance of any building or land alteration permits or other development, the approved wetland / other surface water (OSW) line must be incorporated into the site plan. The wetland/ OSW line must appear on all site plans, labeled as "EPC Wetland Line", and the wetland must be

Environmental Excellence in a Changing World

Environmental Protection Commission - Roger P. Stewart Center 3629 Queen Palm Drive, Tampa, FL 33619 - (813) 627-2600 - www.epchc.org labeled as "Wetland Conservation Area" pursuant to the Hillsborough County Land Development Code (LDC).

• Final design of buildings, stormwater retention areas, and ingress/egresses are subject to change pending formal agency jurisdictional determinations of wetland and other surface water boundaries and approval by the appropriate regulatory agencies.

INFORMATIONAL COMMENTS:

The following specific comments are made for informational purposes only and to provide guidance as to the EPC review process. However, future EPC staff review is not limited to the following, regardless of the obviousness of the concern as raised by the general site plan and EPC staff may identify other legitimate concerns at any time prior to final project approval.

- The subject property contains wetland/OSW areas, which have not been delineated. Knowledge of the actual extent of the wetland and OSW are necessary in order to verify the avoidance of wetland impacts pursuant to Chapter 1-11. Prior to the issuance of any building or land alteration permits or other development, the wetlands/OSWs must be field delineated in their entirety by EPC staff or Southwest Florida Water Management District staff (SWFWMD) and the wetland line surveyed. Once delineated, surveys must be submitted for review and formal approval by EPC staff.
- Chapter 1-11, prohibits wetland impacts unless they are necessary for reasonable use of the property. Staff of the EPC recommends that this requirement be taken into account during the earliest stages of site design so that wetland impacts are avoided or minimized to the greatest extent possible. The size, location, and configuration of the wetlands may result in requirements to reduce or reconfigure the improvements depicted on the plan.
- The Hillsborough County Land Development Code (LDC) defines wetlands and other surface waters as Environmentally Sensitive Areas. Pursuant to the LDC, wetlands and other surface waters are further defined as Conservation Areas or Preservation Areas and these areas must be designated as such on all development plans and plats. A minimum setback must be maintained around the Conservation/Preservation Area and the setback line must also be shown on all future plan submittals.
- Any activity interfering with the integrity of wetland(s) or other surface water(s), such as clearing, excavating, draining or filling, without written authorization from the Executive Director of the EPC or authorized agent, pursuant to Section 1-11.07, would be a violation of Section 17 of the Environmental Protection Act of Hillsborough County, Chapter 84-446, and of Chapter 1-11.

Sjh/mst

Environmental Excellence in a Changing World



Adequate Facilities Analysis: Rezoning

Date: April 28, 2022	Acreage: 17 (+/- acres)
Jurisdiction: Hillsborough County	Proposed Zoning: PD
Case Number: RZ 22-0682	Future Land Use: CMU-12
HCPS #: RZ-447	Maximum Residential Units: 268 Units
Address: 4505 Clewis Avenue, Tampa	Residential Type: Multi-family

Parcel Folio Number(s): 040483.0000

School Data	McDonald Elementary	Jennings Middle	Armwood High
FISH Capacity Total school capacity as reported to the Florida Inventory of School Houses (FISH)	666	1203	2465
2021-22 Enrollment K-12 enrollment on 2021-22 40 th day of school. This count is used to evaluate school concurrency per Interlocal Agreements with area jurisdictions	523	726	2176
Current Utilization Percentage of school capacity utilized based on 40 th day enrollment and FISH capacity	79%	60%	88%
Concurrency Reservations Existing concurrency reservations due to previously approved development. Source: CSA Tracking Sheet as of 04-22-2022	74	107	197
Students Generated Estimated number of new students expected in development based on adopted generation rates. Source: Duncan Associates, School Impact Fee Study for Hillsborough County, Florida, Dec. 2019	31	11	14
Proposed Utilization School capacity utilization based on 40 th day enrollment, existing concurrency reservations, and estimated student generation for application	94%	70%	97%

Notes: Adequate capacity currently exists at McDonald Elementary, Jennings Middle and Armwood High School for the estimated number of students generated by the proposed project.

This is an analysis for adequate facilities only and is NOT a determination of school concurrency. A school concurrency review will be issued PRIOR TO preliminary plat or site plan approval.

Mahlelater

Michelle Orton, General Manager Growth Management and Planning & Siting Hillsborough County Public Schools E: <u>michelle.orton@hcps.net</u> P: 813.272.4896



AVIATION AUTHORITY LAND USE REVIEW

Hillsborough County - OPTIX

DATE: May 26, 2022

PROPOSED USE INFORMATION:

Case No.: 22-0682 Reviewer: Tony Mantegna

Location: Clewis Ave

Folio: 40483.0000

Current use of Land: vacant

Zoning: PD

REQUEST: Multi-family

COMMENTS:

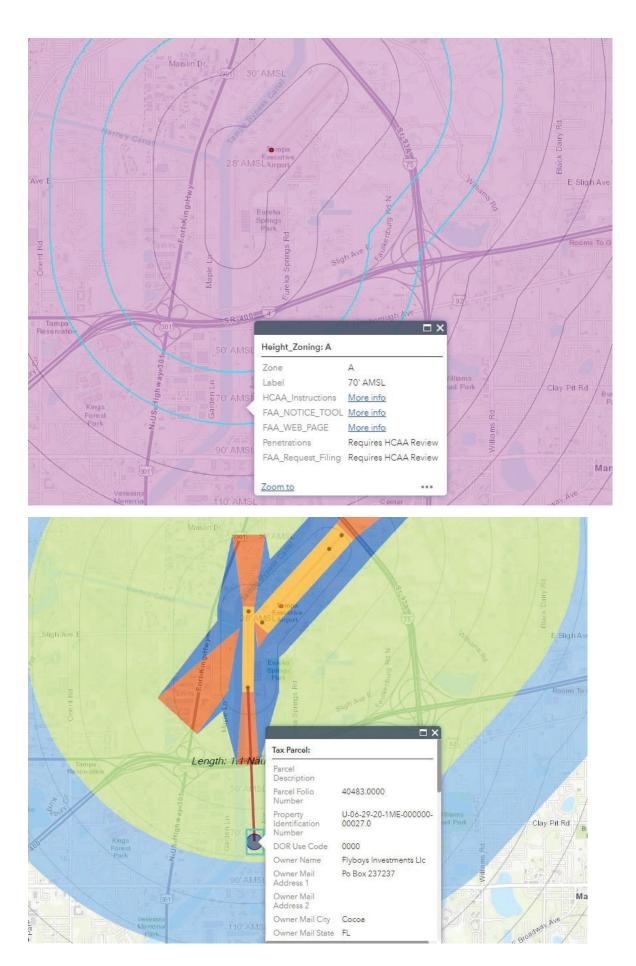
The proposed site falls within Zone "A" on the Airport Height Zoning Map. Any structure including construction equipment that exceeds 70 feet Above Mean Sea Level or requested by FAA may require an Airport Height Zoning Permit and must be reviewed by the Airport Zoning Director.

Compatible without conditions (see comments above) - _____

Not compatible (comments) - _____

Compatible with conditions (see comments above) – <u>Potential buyers should be informed</u> this location is in close proximity to Tampa Executive Airport and will be subject to aircraft overflight. The property falls outside of the 65 dnl noise contour and is a compatible use but occupants may be subjected to noise from aircraft operating to and from the airport. The Aviation Authority suggests a noise reduction level of at least 25 db be incorporated into design.

cc: Aviation Authority Zoning Director/Legal/Records Management/Central Records





NOTE: THIS IS ONLY FOR ESTIMATE PURPOSES, BASED ON THE FEES AT THE TIME THE REVIEW WAS MADE. ACTUAL FEES WILL BE ASSESSED BASED ON PERMIT APPLICATIONS RECEIVED AND BASED ON THE FEE SCHEDULE AT THE TIME OF BUILDING PERMIT APPLICATION.

TO:	Zoning Review, Development Services	DATE: 05/20/2022
REVIEWER:	Ron Barnes, Impact & Mobility Fee Coordinator	
APPLICANT:	Falcone & Associates, LLC	PETITION NO: 22-0682
LOCATION:	4505 Clewis Ave	
FOLIO NO:	040483.0000	

Estimated Fees:

(Fee estimate is based on a 1,200 square foot, Multi-Family Units 1-2 story) Mobility: \$5,995 * 268 units = \$1,606,660 Parks: \$1,555 * 268 units = \$416,740 School: \$3,891 * 268 units = \$1,042,788 Fire: \$249 * 268 units = \$66,732 Total Multi-Family (1-2 story) = \$3,132,920

Project Summary/Description:

Urban Mobility, Northeast Park/Fire - 268 multi-family units

AGENCY COMMENT SHEET

TO:	Zoning/Code Administration, Development Services Department			
FROM:	Review	wer: Ryan L. Joyce Date:	June 02, 2022	
	Agenc	ey: Natural Resources	Petition #: 22-0682	
	()	This agency has no comment		
	()	This agency has no objection	S	
	(X)	This agency has no objection conditions	s, subject to listed or attached	
	()	This agency objects, based or	n the listed or attached issues.	

- 1. An evaluation of the property identified mature trees warranting preservation that may include Grand Oaks. The applicant is encouraged to consult with staff of the Natural Resource Unit for design input addressing these trees prior to submittal of preliminary plans through the Land Development Code's Site Development or Subdivision process.
- 2. This site contains trees that qualify as Grand Oaks as defined by the Land Development Code (LDC). All trees confirmed as a Grand Oak must be accurately located and labeled as such on the submitted preliminary plan/plat through the Site Development/Subdivision Review process. Design efforts are to be displayed on the submitted preliminary plan to avoid adverse impacts to these trees. **This statement should be identified as a condition of the rezoning.**
- 3. Modifications to the approved GSP will be allowed in order to preserve Grand Oaks and other trees and/or Natural Resources requirements.
- 4. Wetlands or other surface waters are considered Environmentally Sensitive Areas and are subject to Conservation Area and Preservation Area setbacks. A minimum setback must be maintained around these areas which shall be designated on all future plan submittals and where land alterations are restricted.
- 5. Approval of this petition by Hillsborough County does not constitute a guarantee that Natural Resources approvals/permits necessary for the development as proposed will be issued, does not itself serve to justify any

WATER RESOURCE SERVICES REZONING REVIEW COMMENT SHEET: WATER & WASTEWATER

PETITION NO.:PD22-0682REVIEWED BY:Randy RochelleDATE:4/26/2022

FOLIO NO.: 40483.0000

WATER

- The property lies within the <u>City of Tampa</u> Water Service Area. The applicant should contact the provider to determine the availability of water service.
- A _____inch water main exists [______ (adjacent to the site), [______ (approximately ______ feet from the site) _______. This will be the likely point-of-connection, however there could be additional and/or different points-of-connection determined at the time of the application for service. This is not a reservation of capacity.
- Water distribution system improvements will need to be completed prior to connection to the County's water system. The improvements include ______ and will need to be completed by the _____ prior to issuance of any building permits that will create additional demand on the system.

WASTEWATER

- The property lies within the _____ Wastewater Service Area. The applicant should contact the provider to determine the availability of wastewater service.
- A <u>4</u> inch wastewater force main exists (adjacent to the site), (approximately <u>feet from the site</u>) and is located with the west Right-of-Way of Clewis Avenue. This will be the likely point-of-connection, however there could be additional and/or different points-of-connection determined at the time of the application for service. This is not a reservation of capacity.
- Wastewater collection system improvements will need to be completed prior to connection to the County's wastewater system. The improvements include ______ and will need to be completed by the ______ prior to issuance of any building permits that will create additional demand on the system.

COMMENTS: <u>The subject rezoning includes parcels that are within the Urban Service Area</u> and would require connection to the County's potable water and wastewater systems impacts to trees, natural plant communities or wildlife habitat, and does not grant any implied or vested right to environmental approvals.

- 6. The construction and location of any proposed environmental impacts are not approved by this correspondence, but shall be reviewed by Natural Resources staff through the site and subdivision development plan process pursuant to the Land Development Code.
- 7. If the notes and/or graphic on the site plan are in conflict with specific zoning conditions and/or the Land Development Code (LDC) regulations, the more restrictive regulation shall apply, unless specifically conditioned otherwise. References to development standards of the LDC in the above stated conditions shall be interpreted as the regulations in effect at the time of preliminary site plan/plat approval.

AGENCY REVIEW COMMENT SHEET

TO: ZONING TECHNICIAN, Planning Growth Manag	DATE: <u>13 Apr. 2022</u>			
REVIEWER: Bernard W. Kaiser, Conservation and Environmental Lands Management				
APPLICANT: Elise Batsel	PETITION NO: <u>RZ-PD 22-0682</u>			
LOCATION: 4505 Clewis Ave, Tampa, FL 33610				
FOLIO NO: <u>40483.0000</u> SEC: <u>06</u> TWN: <u>29</u> RNG: <u>20</u>				

 \square This agency has no comments.

This agency has no objection.

This agency has no objection, subject to listed or attached conditions.

This agency objects, based on the listed or attached conditions.

COMMENTS: _____.

VERBATIM TRANSCRIPT

	Page 1 LLSBOROUGH COUNTY, FLORIDA DARD OF COUNTY COMMISSIONERS
IN RE: ZONE HEARING MA HEARINGS)))
	ONING HEARING MASTER HEARING RIPT OF TESTIMONY AND PROCEEDINGS
BEFORE:	PAMELA JO HATLEY Land Use Hearing Master
DATE:	Monday, June 13, 2022
TIME:	Commencing at 6:00 p.m. Concluding at 11:56 p.m.
PLACE:	Robert W. Saunders, Sr. Public Library Ada T. Payne Community Room 1505 N. Nebraska Avenue Tampa, Florida 33602
Reported v	via Cisco Webex Videoconference by:
	Christina M. Walsh, RPR Executive Reporting Service Ulmerton Business Center 55 Automobile Blvd., Suite 130 Clearwater, FL 33762 (800) 337-7740

	Page 267			
1	HILLSBOROUGH COUNTY, FLORIDA BOARD OF COUNTY COMMISSIONERS			
2				
3	ZONING HEARING MASTER HEARINGS June 13, 2022			
4	ZONING HEARING MASTER: PAMELA JO HATLEY			
5				
6	D13: Application Number: RZ-PD 22-0682			
7	Applicant:Falcone & Associates, LLCLocation:4504 Clewis Ave.			
	Folio Number: 040483.0000			
8	Acreage: 17 acres, more or less Comprehensive Plan: CMU-12			
9	Service Area: Urban			
10	Existing Zoning:PD 06-0468 and AS-0.4Request:Rezone to Planned Development			
11				
12				
13				
14				
15				
16				
17				
18				
19				
20				
21				
22				
23				
24				
25				

Page 268 MR. GRADY: The next item is agenda item 1 2 D-13 is Rezoning-PD 22-0682. The applicant is Falcone & Associates, LLC. The request is for 3 rezone from PD and AS-0.4 to Planned Development. 4 5 Tim Lampkin will provide staff 6 recommendation after presentation by the applicant. 7 HEARING MASTER HATLEY: Okay. 8 MS. BATSEL: Good evening. Madam Hearing Officer and Mr. Grady, I do have documents to 9 submit into the record. 10 HEARING MASTER HATLEY: 11 Okay. 12 MS. BATSEL: I do have a PowerPoint. Thank 13 you. For the record, Elise Batsel with Stearns, 14 Weaver, Miller, 401 East Jackson Street. 15 I have submitted a copy of our presentation 16 as well as resumés for experts this evening. Next slide. We're here with all of our team members 17 18 from anyone from Falcone & Associates. The 19 developer, we have our traffic engineer, Steve 20 Henry, as well as our legal and planning team. Next slide. 21 22 So this property is generally located on the 23 Tampa Bay Bypass Canal between Dr. Martin Luther 24 King Jr. Boulevard and I-4. The canal is 25 immediately to the west of the property. It does

Page 269 contain plus or minus 17 acres. Next slide. 1 2 The Future Land Use and zoning designations are respectfully CMU-12 and the zoning is PD and a 3 4 little sliver there you can see of as AS. Next 5 slide. 6 So this is a very interesting area. It's residential. There are mobile home communities, 7 8 multifamily communities, and single-family scattered throughout. 9 The area is predominantly scattered for 10 those uses as well as it is within the 11 12 Interstate-75 corridor, which encourages urban 13 level densities. I think that's very important as 14 we look at this particular property. 15 There is commercial further to the north 16 along MLK Jr. Boulevard, and to the -- sorry, to 17 the south and to the north along I-4. This is kind 18 of sandwiched in between. Next slide. 19 So our request this evening is for 268 20 multifamily units and amenities. We do have a second use on the property to comply with 19.1 of 21 22 the Comprehensive Plan. We developed a public --23 I'm sorry, a private park that will be open to the 24 public and amenitize that. Talk a little bit more 25 about that.

We are requesting a flex from the adjacent 1 2 UMU-20. We have satisfied all of the flex provisions and we'll talk about that as well. 3 We 4 are not asking for any variations or waivers to the 5 Land Development Code. 6 There is one roadway design exception, and we have our transportation engineer here to speak 7 8 as well as Mr. Perez, I believe, is on the line as well. Next slide. 9 This is the southern half of the property. 10 11 This is really the unit-type layout, which is south 12 of the park. As you can see, we have various

13 apartment buildings as well as four -- we call them 14 cottage units. They're above garage units. They 15 kind of add a diversity of housing types to this 16 development.

17 Our proposed density is only 15.7 dwelling 18 units per acre. We're not asking for the max under 19 the flex. Next slide. So the park, which is on 20 the northern portion of the property, which will be 21 open to the public, we did work with Planning 22 Commission and your Development Services staff to 23 come up with a condition that this park would 24 include a variety of things. 25 A walking path, bicycle racks, benches, an

observation deck, a small dog park, a way-finding
 signage as well as open space as you can see. Next
 slide.

At this point in time I want to turn it over to David Smith, our planning expert, to talk about compatibility as well as consistency with the Comprehensive Plan.

MR. SMITH: Good evening. David Smith, 401 East Jackson Street, 33602, representing Falcone.

Elise has done a very good framing of the development and its location. The property is located, as you can see on the graphic, in the black square.

14This area is targeted for urban level15development throughout the -- in the Comprehensive16Plan. Other areas in the lighter shades are more17suburban in nature or are not residential18whatsoever as you get into Sabal Park and over19towards the fairgrounds and I-4. Next slide,20please.

Looking at the property CMU-12 requires a PD development. That is why we are here today with that. It allows residential and community uses. The proposed development which proposes residential, a variety of housing types.

Executive Reporting Service

4

5

6

7

8

As you can see from the site plan, we're 1 2 talking about multiple building, different shapes. So it's not a uniformed presentation. It doesn't 3 4 create that walled effect of multifamily 5 development sometime can result in. 6 The area surrounding us has a mix of low 7 density, high density. And I think this is a very 8 good infill-type development. As you come from MLK from the Employment Centers of Sabal and the 9 Employment Centers of 301, you have multifamily 10 11 development coming up to the north and progressing 12 in the corridor. And as you come down from the 13 northern side, there's higher density development off of the commercial sides. 14 15 So this is a very typical situation where 16 you have UMU-20 land use, CMU-12 land use in parts 17 of the community that have been developed at very 18 low densities, and these become prime opportunities 19 for infill development. 20 As indicated, there's no waivers requested. 21 Typically, when you have the residential 22 development that is in an infill situation with low 23 density residential in proximity, you would have 24 several waivers that are typically asked for. 25 We think that this adds to the compatibility

Page 273 of the project but also the consistency with the 1 2 Comprehensive Plan. Planning Commission, as usual, does a very good job of listing all the policies. 3 4 This slide just goes through a few of those, 5 which is typical. Again, we're trying to direct population to the Urban Service Area. We are 6 7 trying to make sure we have compatible development 8 with mass, height, scale, bulk, and massing of the buildings. 9 We're utilizing the flex. The flex does 10 11 meet those criteria. We have the availability of 12 public services. We have compatibility with the 13 surrounding uses by virtue of the placement of the 14 buildings. 15 They're not asking for those reductions in 16 waiver from the two to one in particular. As 17 buildings get higher, there's usually a two-to-one 18 setback, and we meet or exceed those criteria. 19 And the goals and objectives of the 20 Comprehensive Plan are to increase the density and 21 utilize the property efficiently when we have these 22 higher land uses categories in the county. 23 So we also are looking at the neighborhood, 24 excuse me, objectives and which is the creation of 25 like or similar uses. Residential is the

predominant use in the area. We could propose another type of secondary use, but we felt that this private park open to the public was more of a community benefit and provides that second use but also at the same time becoming sensitive to the neighbors.

7 When we look at the East Lake Orient 8 Community Plan, we also have just coincidently a 9 plan that talks about increasing recreational 10 opportunities in trying to maintain the opportunity 11 for people to enjoy the bypass canal.

12 This proposed park will accomplish both of 13 those opportunities. It will go all the way down 14 to the bypass, and it will provide an overlook so 15 people can -- technically, right now, you probably 16 can't get to the water's edge without crossing 17 private property.

But in this case, we provide that opportunity with this project. Looking at compatibility, I've kind of touched on a little bit. We're surrounded by diverse housing types. We're proposing a mixed-use multifamily development. We're nearby employment centers, which is

Executive Reporting Service

where you would like to have the opportunity for

25

1

2

3

4

5

6

Page 274

Page 275 shorter trips to employment opportunities in the 1 2 area. The buffers comply or exceed the Land 3 Development Code requirements. 4 Setbacks comply with those setbacks in the 5 two to one and the appropriate height for a 6 mixed-use area, we're looking at a property that is 7 similar to other apartment buildings in the area. 8 So with that conclusion is Development Services staff finds it approvable. The Planning 9 Commission finds it consistent and supports the 10 11 vision map and it the community plan and 12 respectfully request a recommendation of approval. 13 Glad to answer any questions. 14 HEARING MASTER HATLEY: Thank you. 15 Development Services. 16 MR. LAMPKIN: Hello. Tim Lampkin, 17 Development Services. 18 And you can see the screen, I'm assuming. The site is located in East Lake Orient Park 19 20 community. It's located on the west side of Clewis 21 The surrounding area is predominately a Avenue. 22 mixture of single multifamily residential. 23 There is a mobile home park to the east. 24 And the Hillsborough River Bypass Canal is located 25 immediately to the west of the subject site. The

Page 276 Future Land Use is Community Mixed-Use-12. 1 The 2 property is located in the Urban Service Area. 3 Typical uses in the CMU-12 include 4 residential, community scale, retail, office uses, 5 research corporate park uses, light industrial, 6 multipurpose, cluster, residential, mixed-use 7 projects at appropriate locations. 8 To the subject property includes mostly an 9 existing PD and then there is a smaller portion 10 that's AS-04. To the north is AS-0.4 zoning. The 11 existing use is single-family vacant and mobile 12 home park. 13 To the south is the same designation and 14 interstate is PD and single-family homes -- I think 15 this is the slide from the previous. Hold on. Oh, 16 no, it is. Sorry. And then to the west is Tampa 17 Bypass Canal of the existing use is Tampa Bypass 18 Canal. 19 To the east is single-family mobile homes 20 and to the south are single-family mobile homes and 21 the IPD-2 and the AS-0.4 and the AS-1. Here is the 22 It's site plan the applicant just showed. approximately 6.08-acre unified development 23 consisting of two areas, and this is actually 24 25 from -- the request is -- sorry, is to develop a

Page 277 17-acre unified development consisting of 264-unit 1 2 apartment complex, an additional four apartment units, and 3.7-acre publicly accessible privately 3 owned park with amenities. 4 5 The park will be owned and maintained by the 6 multifamily apartment complex. The applicant 7 requested to rezone the site to PD to develop a 8 maximum of 268 units and a publicly accessible park which is located here. 9 10 Pursuant to -- as the applicant stated, pursuant to Section 6.06.06 addressing capability, 11 12 the applicant has not requested any waivers of 13 that. The applicant also does not request any 14 variations to the Land Development Code 6.06.00. 15 And the site will comply with and conform to all 16 other applicable policies and applications. 17 And that concludes staff's presentation 18 unless there are questions. Staff finds the 19 request approvable. 20 HEARING MASTER HATLEY: All right. Thank 21 you. 22 Planning Commission. 23 MS. LIENHARD: Melissa Lienhard, Planning 24 Commission staff. 25 The subject property is located in the

Community Mixed-Use-12 Future Land Use Category. It is in the Urban Service Area and also located within the limits of the East Lake Orient Park Community Plan.

5 The applicant requests to rezone the site to 6 Planned Development to develop a maximum 268 dwelling units in a publicly accessible park. 7 The 8 proposed residential density in the Urban Service Area is compatible with the existing character of 9 10 development in the area as it is surrounded by the Community Mixed-Use-12 and Urban Mixed-Use-20 11 12 designations for single-family residential and 13 mobile homes.

14 The proposal is consistent with the flex 15 provision Policies 7.1 -- I'm sorry, 7.2 and 7.3 of 16 the Future Land Use Element. The applicant is 17 proposing a density of 268 units, which is 18 approximately 15.7 dwelling units per acre.

19The request includes a 500-foot flex of the20UMU-20 to the south, which is 8.1 acres. The21proposed density utilizing the flex provision is22consistent with the intended density for the CMU-1223Future Land Use Category.

24The proposed rezoning meets the intent of25Objective 16 and Policy 16.2, 16.3, and 17.7 with

Executive Reporting Service

1

2

3

Page 279 regard to compatibility. The proposal includes 1 2 appropriate setbacks, landscape buffers, and 3 fencing around the perimeter of the property. In 4 addition, the stormwater retention on the north 5 part of the property serves as single-family residential that's located to the north. 6 The proposed residential apartments and 7 8 public park is consistent -- I'm sorry, publicly accessible park is consistent with the residential 9 10 density and neighborhood uses that are intended in the CMU-12 Future Land Use Category. 11 Objective 19 and associated Policies 19.1 12 13 and 19.2 require two land uses for projects in the CMU-12 category that are 10 acres or greater in 14 15 size. 16 The secondary use must be at least 17 10 percent of the site. The proposal includes a 18 publicly accessible park that is 3.73 acres in size 19 which exceeds this requirement. 20 The applicant has committed to park 21 amenities including walking, bike racks, benches, 22 shade trees, way-finding signage, observation deck, 23 dog park, pond, and open space, which have been 24 memorialize in the conditions of approval. 25 The subject site meets the intent of the

East Lake Orient Park Community Plan. The plan seeks new park and recreational facilities in conjunction with the approval of new residential development.

In addition, the community plan states the Tampa Bypass Canal should be enjoyed by all, which the proposed park would help facilitate. Finally, the plan seeks to create housing opportunities for a diverse population and income level.

10 The development proposal meets the intent of 11 the housing goals and plan. Based upon those considerations, Planning Commission staff finds the 12 13 proposed Planned Development consistent with the Future of Hillsborough Comprehensive Plan for 14 15 unincorporated Hillsborough County subject to the 16 conditions proposed by Development Services. Thank 17 you.

18 HEARING MASTER HATLEY: Okay. Thank you. 19 Is there anyone here or online who wishes to speak 20 in support of this application? I don't see 21 anyone. 22 Is there anyone here or online who wishes to 23 speak in opposition to this application? All 24 right. I don't see anyone. 25 Development Services, anything further?

Executive Reporting Service

1

2

3

4

5

6

7

8

		Page 281
1	MR. GRADY: Nothing further.	
2	HEARING MASTER HATLEY: All right.	
3	Applicant? All right. Thank you.	
4	This will close the hearing on PD	22-0682.
5		
6		
7		
8		
9		
10		
11		
12		
13		
14		
15		
16		
17		
18		
19		
20		
21		
22		
23		
24		
25		

Executive Reporting Service

T

EXHIBITS SUBMITTED DURING THE ZHM HEARING

PAGE / OF /SIGN-IN SHEET: RFR, ZHM, PHM, LUHO HEARING MASTER Damela Jo Hatley DATE/TIME:61300 60M PLEASE PRINT CLEARLY. THIS INFORMATION WILL BE USED FOR MAILING PLEASE PRINT **APPLICATION #** Rebecea NAME ad-0443 ADDRESS 400 N Tampa St Ste 1916 Tampa STATE FC ZIP 33602 PHONE 813 3683064 CITY PLEASE PRINT Jaime Marer **APPLICATION #** ADDRESS LOL E. Kennedy Blud. Ste. 3700 22-0802 CITY (PLEASE PRINT **APPLICATION #** in & Molly NAME //// 33-01 1355 5 Bhu ADDRESS ZIPE PHONE 33LOG STATES CITY PLEASE PRINT ISabulle Whent **APPLICATION #** 22.0103 1000 N. Oshly 12r ADDRESS Tuma STATE PL ZIP 336 PHONE 332-0976 CITY PLEASE PRINT **APPLICATION #** 10-17 V 1/15 NAME 2010 NINI Ci ADDRESS , 440 MOUNCE CITY / 157 STATE /-/ ZIP 33544PHONE 9/-3-949-107-PLEASE PRINT Nick Pullaro **APPLICATION #** 0103 w. magdalene Manor Dr. ADDRESS 1612 40 golaline maran STATE FC ZIP 33613 PHONE 813 962-0196 CITY TAMP

PAGE 2 OF 9 SIGN-IN SHEET: RFR, (ZHM,) PHM, LUHO DATE/TIME: 613/22 6pm HEARING MASTER: Parvela Jo Hatter **PRINT CLEARLY**, THIS INFORMATION WILL BE USED FOR MAILING PLEASE PLEASE PRINT **APPLICATION #** NAME 20103 -115 Hickory **ADDRESS** - ZIP 3354 PHONE 8352-2(9-CITY (STATE > nt. 2670 PLEASE PRINT **APPLICATION #** NAME ADDRESS ZIP 3357 // PHONE 8/3728 CITY PLEASE PRIN **APPLICATION #** NAME 22.010: ADDRESS ZIPZz CITY STATE PLEASE PRINT **APPLICATION #** OVIC Chris NAME AD 22-01 03 05 R 1510 ADDRESS STATE FL ZIP33548 PHONE 813 482-6825 CITY WTZ PLEASE PRINT **APPLICATION #** mills NAME ADDRESS 22.1 STATE <u>FL</u> ZIP <u>37613</u> PHONE <u>813 404 89</u>40 CITY PLEASE PRINT **APPLICATION #** NAME 202 ADDRESS X(220) 536 CITY Cur De STATE + ZIP

DATE/TIME: Col 13/22 6 pm HEARING MASTER: Pounda Jo Hatley SIGN-IN SHEET: RFR, ZHM, PHM, LUHO PLEASE **PRINT CLEARLY**, THIS INFORMATION WILL BE USED FOR MAILING PLEASE PRINT **APPLICATION #** RICCIEMTER ADDRESS 4427 ~ . KENNER BUD SUM 25 CITY LAMPA STATE TE ZIP 536 PHONE (F13) 228-7 PLEASE PRINT **APPLICATION #** Kon Weiner NAME 22-02/5 - V. Cum shen R6 ADDRESS GT STATE ZIP STATE PHONE S/3C CITY Y (ran 668/5500 PLEASE PRINT **APPLICATION #** NAME Leno Mulland .J.0795 ADDRESS 5218 EARENA SPAINES 10 CITY TIMPA STATE FC ZIP 33637 PHONE G13-957-4730 NAME Chill Carport Cliff Cardwel **APPLICATION #** -2-060C ADDRESS 1204 12-4 50 CITY TATA STATE T ZIP35612 PHONE 813 293 1549 NAME SANDOR GASPAR **APPLICATION #** 2.060 ADDRESS 1908 So. 47 TH STREET. CITY TAIMPA STATE FL ZIP 33619 PHONE 908-801-0690 PLEASE PRINT **APPLICATION #** NAME TOdd Pressman 2.04/2 ADDRESS 200 C STATE / ZIP 2370 PHONE 804 - 1760 CITY

SIGN-IN SHEET: RFR, ZHM, PHM, LUHO PAGE $\underline{4}$ OF $\underline{9}$ DATE/TIME: (0/13/22 6PM) HEARING MASTER: Pamela JO Hatte PLEASE **PRINT CLEARLY**, THIS INFORMATION WILL BE USED FOR MAILING PLEASE PRINT. **APPLICATION #** Ma. NAME TU 20-1142 ADDRESS 14031 N. Dale Mabry Highway CITY TAMPA STATE PL ZIP 33618PHONE (813/ 962-6230 PLEASE PRINT **APPLICATION #** NAME Rigoberto Reves 20-1140 ADDRESS 6806 36th Ave Soot CITY TOMOG STATE F/ ZIP 336/9PHONE PLEASE PRINT **APPLICATION #** Isabello alber NAME Ushley pr. # 900 22.0442 ADDRESS STATE ZIP 3362 PHONE 331-092 46 PLEASE PRINT **APPLICATION #** NAME Dowid whight ADDRESS POBOX 273417 21-CITY TOMPOL STATE FL ZIP 336 PHONE NAME San Se Man-Son-Hing **APPLICATION #** ADDRESS 16740 Whirley Rd CITY LOTT STATE F/ ZIP 33558 PHONE PLEASE PRINT TO do **APPLICATION #** Pressnaar 2-0319 ADDRESS NO ZIP 2770 STATE CITY PHONE Y

sign-in sheet: RFR, ZHM PHM, LUHO PAGE 5 OF 9 DATE/TIME: Colizion 6 pm HEARING MASTER: Pamela To Hatley

PLEASE PRINT CLEARLY, THIS INFORMATION WILL BE USED FOR MAILING NAME Mitch GologRAM **APPLICATION #** 12-0319 ADDRESS 11606 Boki IN CITY Thomat OSASSN STATE 71 ZIP 33592PHONE 813-343-1751 NAME Stephonie Elders **APPLICATION #** 87.0329 ADDRESS 11504 BOKE LONE CITY MODESASSA STATE FL ZIP 33592 PHONE BL3-982-NAME RICKY RICHARdson **APPLICATION #** -0319 ADDRESS 11499 BOKi Lane CITY THOMOTOSOSSTATE F/ ZIP 3359 PHONE PLEASE PRINT NAME Michael Yates **APPLICATION #** ADDRESS 400 N. TAMPA ST, 15th FL 22.0319 CITY TAMPA STATE FL ZIP 33602 PHONE SI3 205 8057 NAME PETER PENSA, DICP - AVID GROUP NC **APPLICATION #** 22-1416 ADDRESS 2300 CURLEW RO, STE201 CITY PALMHARBOR STATE PC ZIP 34683 PHONE 727-234-8015 PLEASE PRINT NAME ALLY SCHALLY APPLICATION # 33.0449 ADDRESS 400 N- AShley Dr. Swite 1100 CITY [ample state] zip 35/07- PHONE 850-319-6782

SIGN-IN SHEET: RFR, ZHM, PHM, LUHO PAGE6 OF DATE/TIME: Celizia Lop HEARING MASTER: Parela Jo Hatt. PLEASE **PRINT CLEARLY**, THIS INFORMATION WILL BE USED FOR MAILING NAME ANN POLLACK **APPLICATION #** ADDRESS 433 Central Ave Ste 400 72-0558 CITY StPele STATE FL ZIP337PHONE 813-898-28B6 PLEASE PRINT TVUETT Gardner **APPLICATION #** ADDRESS 400 N. Ashley Dr # 1100 CITY TUMPO STATE H ZIP 33602PHONE Harwell PLEASE PRINT **APPLICATION #** NAME Buddy Har well 22-0561 ADDRESS (1.0 Box 297 CITY Lip souto STATE 5/ ZIP 33531 PHONE PS-671- 4858 James Frankland PLEASE PRINT **APPLICATION #** Frankland NAME 22-0561 Balw 64 154 ADDRESS CITY BALM STATE FL ZIP 33503 PHONE 8/3 LB49856 NAME Michael Yates **APPLICATION #** -2-05lel ADDRESS 400 N TAMPA ST, 15th FL CITY Tampa STATE TZ ZIP 3360ZPHONE &13 205 8057 NAME Waltaman **APPLICATION #** 02-0569 ADDRESS 935 Man Shape She 11 CITY Sover Harsstate IL ZIP 34695 PHONE 727. 773.200

sign-in sheet: RFR, RHM, PHM, LUHO PAGE ZOF 9 DATE/TIME: (213) 22 UPM HEARING MASTER: Payvela JO Hatley

PLEASE PRINT CLEARLY, THIS INFORMATION WILL BE USED FOR MAILING

PLEASE PRINT CLEARLY , THIS INFORMATION WILL BE USED FOR MAILING		
APPLICATION #	PLEASE PRINT NAME Thomas Thomas	
.92-6569	ADDRESS 5715 LITHAN SPRINGS RD	
	CITY LITITIA STATE C ZIP 38447 PHONE	
APPLICATION #	PLEASE PRINT Bill Meyers	
22.0569	ADDRESS 5104 Lithia Springs Rd	
34	CITY LIT KI & STATE F/ ZIP 3354 PHONE 813-495-7522	
APPLICATION #	NAME Elise Batsel	
22-0682	ADDRESS 401 E. Jachnon 89.	
	CITY Tempe STATE PL ZIP BHONE SOFT	
APPLICATION #	PLEASE PRINT NAME David M. Smith	
	PLEASE PRINT NAME Don'P M. Smith ADDRESS 401 E. Jackson strat	
	PLEASE PRINT NAME David M. Smith ADDRESS 401 E. Jackson strat CITY Dayn STATEF/ ZIP 33602 PHONE 813 222 5019	
JJ-0682 APPLICATION #	ADDRESS 401 E. Jackson Stret CITY Tapa STATEF/ ZIP 33602 PHONE 813222 5019	
JJ-0682 APPLICATION #	ADDRESS 401 E. Jackson Stret CITY Pagen STATEF/ ZIP 33602 PHONE 813222 5019 PLEASE PRINT Elise Batsel NAME Elise Batsel ADDRESS 401 E. Jackson 84.	
32.0682	ADDRESS 401 E. Jackson Stret CITY Thym STATE F/ ZIP 33602 PHONE 813222 5019 PLEASE PRINT Elise Batsel NAMEElise Batsel	
$\frac{1}{32.0682}$ APPLICATION # $\frac{32.0682}{0682}$ APPLICATION #	ADDRESS <u>401</u> E. Jackson Stret CITY <u>Pren</u> STATE <u>F</u> / <u>ZIP</u> <u>33602</u> PHONE <u>813222</u> 5019 PLEASE PRINT <u>Elise Batsel</u> ADDRESS <u>401</u> <u>E. Jackson</u> 84. CITY <u>Tampe</u> STATE <u>FL</u> <u>ZIP</u> <u>33606</u> <u>813.2222</u> , 5057	
$\frac{1}{32} \cdot 0682$	ADDRESS 401 E. Jackson struct CITY The STATEF/ ZIP 33602 PHONE & 13 222 501) PLEASE PRINT Elisc Batsel ADDRESS 401 E. Jackson 84. CITY Tampe STATE FL ZIP 33606 813.222, 5057 CITY Tampe STATE FL ZIP 33606 PHONE	
37-0687 APPLICATION # 37-0689	ADDRESS <u>401</u> E. Jackson Stret CITY <u>Pren</u> STATE <u>F</u> / <u>ZIP</u> <u>33602</u> PHONE <u>813222</u> 5019 PLEASE PRINT <u>Elise Batsel</u> ADDRESS <u>401</u> <u>E. Jackson</u> 84. CITY <u>Tampe</u> STATE <u>FL</u> <u>ZIP</u> <u>33606</u> <u>813.2222</u> , 5057	

PAGE OF SIGN-IN SHEET: RFR ZHM, PHM, LUHO DATE/TIME: 6/3/02 6PM HEARING MASTER: PUMER PLEASE PRINT CLEARLY, THIS INFORMATION WILL BE USED FOR MAILING PLEASE PRINT **APPLICATION #** NAME 22-0689 ADDRESS -ZIP CITY STATE PHONE PLEASE PRINT **APPLICATION #** NAME 22-0689 OE7 ATE <u>F</u> ZIP <u>SSY</u> PHONE CITY PLEASE PRINT **APPLICATION #** NAME Kob 22-0689 ADDRESS 212 Konja Lanc CITY Valrico STATE FL ZIP 5359 (PHONE 813 - S23-9202 PLEASE PRINT NAME Kein Ratliff **APPLICATION #** 27-0689 ADDRESS 1814 Citrus Orchard way CITY Val-ico STATE FL ZIP 3359 PHONE 813 5380851 NAME **APPLICATION #** hingloz-10(73-0656 ADDRESS 41 S PV 1VI LO STATE FL ZIP 3359 PHONE 813-478-1041 CITY Malvi PLEASE PRINT charles Bothe **APPLICATION #** 33-0689 NAME ADDRESS *d* <u>2 ZIP33594 PHONE 33267 5476</u> CITY MALLID STATE /

sign-in sheet: RFR ZHM, PHM, LUHO DATE/TIME: 6/13/22 60M HEARING MASTER: POWVERCI TO Hattley				
PLEASE PRINT CLEARLY , THIS INFORMATION WILL BE USED FOR MAILING				
APPLICATION #				
c1 c9	ADDRESS 2240 BELLEAIR RD. *190			
22-6689				PHONE 727 536-2/00
APPLICATION #	PLEASE PRINT NAME			
	ADDRESS		<u>.</u>	
	CITY	STATE	ZIP	PHONE
APPLICATION #	PLEASE PRINT NAME			
	ADDRESS			
	CITY	STATE	ZIP	PHONE
APPLICATION #	PLEASE PRINT NAME			
	ADDRESS			
	CITY	STATE	_ ZIP	PHONE
APPLICATION #	PLEASE PRINT NAME			
	ADDRESS			
				PHONE
APPLICATION #	PLEASE PRINT NAME			
	ADDRESS			
	CITY	STATE	_ZIP	PHONE

HEARING TYPE:

ZHM, PHM, VRH, LUHO

DATE: 6-13-2022

HEARING MASTER: Susan Finch & Pamela Jo Hatley

PAGE: <u>1</u>OF 1____

APPLICATION #	SUBMITTED BY	EXHIBITS SUBMITTED	HRG. MASTER YES OR NO
MM 22-0103	Isabelle Albert	1. Applicant Presentation Packer	No
MM 22-0103	Chris Capkovic	2. Opponent Letters	No
RZ 22-0083	Brian Grady	1. Revised Staff Report	Yes (Copy)
RZ 21-0745	Brian Grady	1. Revised Staff Report	Yes (Copy)
RZ 22-0319	Mitch Gologram	1. Proponent Presentation Packet	No
MM 22-0416	Brian Grady	1. Revised Staff Report	Yes (Copy)
MM 22-0416	Peter Pensa	2. Applicant Presentation Packet	No
RZ 22-0444	Brian Grady	1. Revised Staff Report	Yes (Copy)
MM 22-0558	Anne Pollack	1. Applicant Presentation Packet	No
RZ 22-0561	Buddy Harwell	1. Opponent Presentation Packet	No
MM 22-0569	Mahaniah S. Jahn	1. Applicant Presentation Packet	No
MM 22-0569	Thommen Thomas	2. Opponent Presentation Packet	No
MM 22-0569	Bill Meyers	3. Opponent Presentation Packet	No
RZ 22-0682	Elise Batsel	1. Applicant Presentation Packet	No
MM 22-0689	Brian Grady	1. Revised Staff Report	Yes (Copy)
MM 22-0689	Elise Batsel	2. Applicant Presentation Packet	No
MM 22-0689	Max Forgey	3. Opponent Presentation Packet	No
MM 22-0689	Robert Padilla	4. Opponent Presentation Packet	No

JUNE 13, 2021 - ZONING HEARING MASTER

The Zoning Hearing Master (ZHM), Hillsborough County, Florida, met in Regular Meeting, scheduled for Monday, June 13, 2022, at 6:00 p.m., held virtually.

Pamela Jo Hatley, ZHM, called the meeting to order at 6:00 p.m. and led in the pledge of allegiance to the flag.

Brian Grady, Development Services, reviewed the non-published changes/withdrawals/continuances.

D.2. RZ 21-1337 W/D

Brian Grady, Development Services, announces RZ 21-1337 was withdrawn.

D.8. RZ 22-0443

Brian Grady, Development Services, calls RZ 22-0443.

Rebecca Kerf, applicant rep, presents testimony.

Pamela Jo Hatley, ZHM, calls for proponents/opponents/Development Services/applicant rep/continues RZ 22-0443 to July 25, 2022.

C.3. RZ 22-0802

Brian Grady, Development Services, calls RZ 22-0802.

Jaime Maier, applicant rep, presents testimony.

Pamela Jo Hatley, ZHM, calls for proponents/opponents/Development Services/applicant rep/continues RZ 22-0802 to August 15, 2022.

A. WITHDRAWALS AND CONTINUANCES

Brian Grady, Development Services, continued the review of the changes/withdrawals/continuances.

Pamela Jo Hatley, ZHM, overview of ZHM process.

Assistant County Attorney Cameron Clark overview of oral argument/ZHM process.

Pamela Jo Hatley, ZHM, Oath.

B. REMANDS

B.2. MM 22-0103 Susan Finch

Brian Grady, Development Services, calls MM 22-0103. William Molloy, applicant rep, presents testimony. Isabelle Albert, applicant rep, presents testimony. Susan Finch, questions to applicant rep. Isabelle Albert, applicant rep, answers ZHM questions. Michelle Heinrich, Development Services, staff report. Melissa Lienhard, Planning Commission, staff report. Susan Finch, ZHM, questions to Planning Commission. Melissa Lienhard, Planning Commission, answers ZHM questions. Susan Finch, ZHM, calls for proponents. Betty Willis, proponent, presents testimony. Nick Pullaro, proponent, presents testimony. Natalie Davis, proponent, presents testimony. Susan Finch, ZHM, calls for opponents. Craig Latimer, opponent, presents testimony. Dan Bomesburg, opponent, presents testimony. Chris Capkovic, opponent, presents testimony and submits exhibits. Susan Finch, ZHM, calls for applicant rep/Development Services. Isabelle Albert, applicant rep, presents rebuttal and submits exhibits. William Molloy, applicant rep, presents rebuttal. Susan Finch, ZHM, closes MM 22-0103.

D.4. RZ 22-0083 Susan Finch

Brian Grady, Development Services, calls RZ 22-0083 and submits exhibits. Catherine Hartley, applicant rep, presents testimony. Sarah Combs, applicant rep, presents testimony. Catherine Hartley, applicant rep, continues testimony. Susan Finch, ZHM, questions to applicant rep. Catherine Hartley, applicant rep, answers ZHM questions and continues testimony. Tim Lampkin, Development Services, staff report. Susan Finch, ZHM, questions to Development Services. Tim Lampkin, Development Services, answers ZHM questions. Melissa Lienhard, Planning Commission, staff report. Susan Finch, ZHM, calls for proponents/opponents/Development Services. Catherine Hartley, applicant rep, presents rebuttal. Susan Finch, ZHM, closes RZ 22-0083. B.1. RZ 21-0745 Brian Grady, Development Services, calls RZ 21-0745 and submits exhibits. Clayton Bricklemyer, applicant rep, presents testimony. Tim Lampkin, Development Services, staff report. Melissa Lienhard, Planning Commission, staff report. Pamela Jo Hatley, ZHM, questions to Planning Commission. Melissa Lienhard, Planning Commission, answers ZHM questions. Pamela calls for proponents/opponents/Development JO Hatley, ZHM, Services/applicant rep/closes RZ 21-0745.

MONDAY, JUNE 13, 2022

C. REZONING STANDARD (RZ-STD):

C.1. RZ 22-0295

Brian Grady, Development Services, calls RZ 22-0295.

Rory Weiner, applicant rep, presents testimony.

Isis Brown, Development Services, staff report.

Melissa Lienhard, Planning Commission, staff report.

Pamela Jo Hatley, ZHM, calls for proponents.

Francis Murray, proponent, presents testimony.

Pamela Jo Hatley, ZHM, calls for opponents/Development Services/applicant rep/closes RZ 22-0295.

C.2. RZ 22-0604

Brian Grady, Development Services, calls RZ 22-0604.

Cliff Cardwell, applicant rep, presents testimony.

Brian Grady, Development Services, staff report.

Melissa Lienhard, Planning Commission, staff report.

Pamela Jo Hatley, ZHM, calls for proponents/opponents.

Sandor Gaspar, Opponent, presents testimony.

Brian Grady, Development Services, responds to opponent.

Sandor Gaspar, Opponent, continues testimony.

Pamela Jo Hatley, ZHM, calls for Development Services.

Brian Grady, Development Services, responds to opponent.

Sandor Gaspar, Opponent, continues testimony.

Pamela Jo Hatley, ZHM, calls for applicant rep.

Cliff Cardwell, applicant rep, presents rebuttal.

Pamela Jo Hatley, ZHM, closes RZ 22-0604.

C.4. RZ 22-0812 Brian Grady, Development Services, calls RZ 22-0812. Todd Pressman, applicant rep, presents testimony. Isis Brown, Development Services, staff report. Melissa Lienhard, Planning Commission, staff report. Pamela Jo Hatley, ZHM, calls for proponents/opponents/Development Services/applicant rep/closes RZ 22-0812. REZONING-PLANNED DEVELOPMENT (RZ-PD) & MAJOR MODIFICATION (MM): D.1. RZ 20-1142 Brian Grady, Development Services, calls RZ 20-1142. Tu Mai, applicant rep, presents testimony. Pamela Jo Hatley, ZHM, questions to applicant rep. Tu Mai, applicant rep, answers ZHM questions and continues testimony. Rigoberto Reyes, applicant rep, presents testimony. Michelle Heinrich, Development Services, staff report. Pamela Jo Hatley, ZHM, statement for the record. Michelle Heinrich, Development Services, continues staff report. James Ratliff, Development Services Transportation, staff report. Pamela ZHM, Hatley, questions Jo to Development Transportation. Brain Grady, Development Services, answers ZHM questions. Tu Mai, applicant rep, responds to Development Services and ZHM. Michelle Heinrich, Development Services, continues staff report.

D.

Melissa Lienhard, Planning Commission, staff report.

5

Services

and

🛛 Pamela ZHM, calls for proponents/opponents/Development Jo Hatley, Services/applicant rep. Brian Grady, Development Services, provides rebuttal. James Ratliff, Development Services Transportation, provides rebuttal. Pamela Jo Hatley, ZHM, questions to applicant rep. Brian Grady, Development Services, responds to ZHM. Tu Mai, applicant rep, request continuance. Pamela Jo Hatley, ZHM, continues RZ 22-1142 to July 25, 2022. Pamela Jo Hatley, ZHM, Break. Pamela Jo Hatley, ZHM, Resumes Hearing. D.7. RZ 22-0442 Brian Grady, Development Services, calls RZ 22-0442. Isabelle Albert, applicant rep, request continuance. Pamela Jo Hatley, ZHM, calls for proponents/opponents/Development Services/applicant rep/continues RZ 22-0442 to July 25, 2022. D.3. RZ 21-1338 Brian Grady, Development Services, calls RZ 21-1338. David Wright, applicant rep, presents testimony. Brian Grady, Development Services, staff report. Melissa Lienhard, Planning Commission, staff report. Pamela Jo Hatley, ZHM, calls for proponents Janise Man-Son-Hing, proponent, presents testimony. Pamela Jo Hatley, ZHM, calls for opponents/Development Services. Brian Grady, Development Services, statement for the record. Pamela Jo Hatley, ZHM, calls for applicant rep.

MONDAY, JUNE 13, 2022

David Wright, applicant rep, presents rebuttal. Pamela Jo Hatley, ZHM, closes RZ 21-1338. D.5. RZ 22-0319 Brian Grady, Development Services, calls RZ 22-0319. Todd Pressman, applicant rep, presents testimony. Pamela Jo Hatley, ZHM, questions to applicant rep. Todd Pressman, applicant rep, answers ZHM questions. Michelle Heinrich, Development Services, staff report. Melissa Lienhard, Planning Commission, staff report. Pamela Jo Hatley, ZHM, calls for proponents. Mitch Gologram, proponent, presents testimony and submits exhibits. Stephanie Elders, proponent, presents testimony. Ricky Richardson, proponent, presents testimony. Mitch Gologram, proponent, continues testimony. Pamela Jo Hatley, ZHM, calls for opponents/Development Services/applicant rep. Todd Pressman, applicant rep, presents rebuttal. Pamela Jo Hatley, ZHM, questions to applicant rep. Todd Pressman, applicant rep, answers ZHM questions. Michael Yates, applicant rep, presents rebuttal. Pamela Jo Hatley, ZHM, questions to applicant rep. Michael Yates, answers ZHM questions. Pamela Jo Hatley, ZHM, closes RZ 22-0319.

D.6. MM 22-0416

Brian Grady, Development Services, calls MM 22-0416 and submits exhibits.

Peter Pensa, applicant rep, presents testimony and submitted exhibits.

Sam Ball, Development Services, staff report.

Pamela Jo Hatley, ZHM, questions to Development Services.

Sam Ball, Development Services, answers ZHM questions.

Brian Grady, Development Services, answers ZHM questions.

Melissa Lienhard, Planning Commission, staff report.

Pamela Jo Hatley, ZHM, calls for proponents/opponents/Development Services.

James Ratliff, Development Services Transportation, presents rebuttal.

Pamela Jo Hatley, ZHM applicant rep/closes MM 22-0416.

D.9. RZ 22-0444

Brian Grady, Development Services, calls RZ 22-0444 and submits exhibits.

Alex Schaler, applicant rep, presents testimony.

Tim Lampkin, Development Services, staff report.

Melissa Lienhard, Planning Commission, staff report.

Pamela Jo Hatley, ZHM, calls for proponents/opponents/Development Services/applicant rep.

Alex Schaler, applicant rep, presents rebuttal.

Pamela Jo Hatley, ZHM, closes RZ 22-0444.

D.10. MM 22-0558

Brian Grady, Development Services, calls MM 22-0558.

Anne Pollack, applicant rep, presents testimony and submitted exhibits.

MONDAY, JUNE 13, 2022

Melissa Lienhard, Planning Commission, staff report.

Pamela Jo Hatley, ZHM, calls for proponents/opponents/Development Services/applicant rep/closes MM 22-0558.

D.11. RZ 22-0561

Brian Grady, Development Services, calls RZ 22-0561.

T. Truett Gardner, applicant rep, presents testimony.

Michelle Heinrich, Development Services, staff report.

Melissa Lienhard, Planning Commission, staff report.

Pamela Jo Hatley, ZHM, calls for proponents/opponents.

Buddy Harwell, opponent, presents testimony and submitted exhibits.

James Frankland, opponent, presents testimony.

Pamela Jo Hatley, ZHM, calls for Development Services/applicant rep.

T. Truett Gardner, rep, presents rebuttal.

Michael Yates, applicant rep, presents rebuttal.

Pamela Jo Hatley, ZHM, closes RZ 22-0561.

D.12. MM 22-0569

Brian Grady, Development Services, calls MM 22-0569.

Mahaniah S. Jahn, applicant rep, presents testimony.

Colleen Marshall, Development Services, staff report.

Melissa Lienhard, Planning Commission, staff report.

Pamela Jo Hatley, ZHM, calls for proponents/opponents.

C. Thommen Thomas, opponent, presents testimony and submits exhibits.

Bill Meyers, opponent, presents testimony and submits exhibits.

Pamela Jo Hatley, ZHM, calls for Development Services/applicant rep.

9

MONDAY, JUNE 13, 2022

Mahaniah S. Jahn, applicant rep, presents rebuttal and submits exhibits. Pamela Jo Hatley, ZHM, closes MM 22-0569. D.13. RZ 22-0682 Brian Grady, Development Services, calls RZ 22-0682. Elise Batsel, applicant rep, presents testimony and submits exhibits. David Smith, applicant rep, presents testimony. Tim Lampkin, Development Services, staff report. Melissa Lienhard, Planning Commission, staff report. Pamela Jo Hatley, ZHM, calls for proponents/opponents/Development Services/applicant rep/closes RZ 22-0682. D.14. MM 22-0689 Brian Grady, Development Services, calls MM 22-0689 and will be hard on August 11, 2022 6 p.m. and submits exhibits. Elise Batsel, applicant rep, presents testimony and submitted exhibits. David Smith, applicant rep, presents testimony. Steve Henry, applicant rep, presents testimony. Michelle Heinrich, Development Services, staff report. Melissa Lienhard, Planning Commission, staff report. Pamela Jo Hatley, ZHM, calls for proponents/opponents. Max Forgey, opponent, presents testimony and submits exhibits. Robert Padilla, opponent, presents testimony and submits exhibits. Kevin Ratliff, opponent, presents testimony. Elizabeth Belcher, opponent, presents testimony. Charles Bothe, opponent, presents testimony. Luke Lirot, opponent, presents testimony.

10

Pamela Jo Hatley, ZHM, calls for Development Services/applicant rep.
Brian Grady, Development Services, statement for the record.
Pamela Jo Hatley, ZHM, questions to Development Services.
Brian Grady, Development Services, answers ZHM questions.
Pamela Jo Hatley, ZHM, calls for applicant rep.
Steve Henry, applicant rep, presents rebuttal.
Elise Batsel, applicant rep, presents rebuttal.
Pamela Jo Hatley, ZHM, closes MM 22-0689.
E. ZHM SPECIAL USE
ADJOURNMENT

Pamela Jo Hatley, ZHM, adjourns the meeting at 11:55 p.m.









LINCKS & ASSOCIATES, INC. Engineers - Planners Tampa, Florida

STEARNS WEAVER MILLER

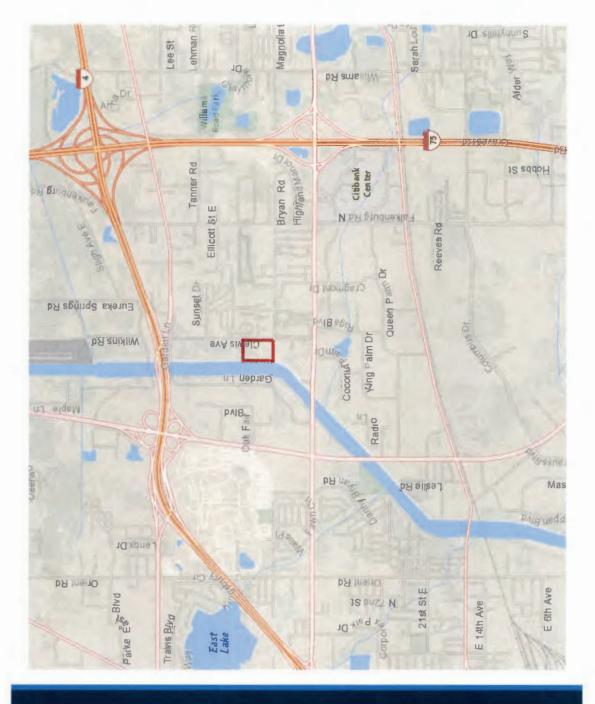
Planned Development PD 22-0682

Zoning Hearing Master June 13, 2022

Team Members	 Developer: Ryan Williams, Falcone & Associates, LLC Civil Engineer: Halff Associates, Inc. Traffic Engineer: Steve Henry, Lincks & Associates, Inc. 	 Legal and Land Planning: Stearns Weaver Miller Elise Batsel, Land Use Counsel David M. Smith, Director of Development and Zoning 	
Tear	> Devel	▶ Legar	

General Location

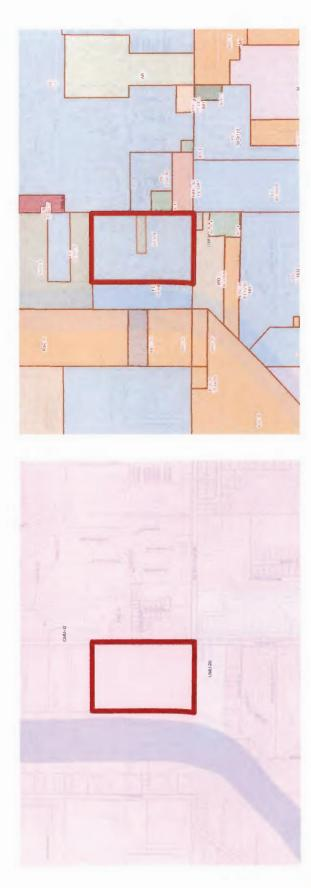
- +/- 17 acres
- Generally located on Tampa Bypass Canal between Dr. Martin Luther King Jr Blvd. and I-4



Future Land Use and Zoning Maps

FLUM CATEGORY: CMU-12


ZONING: PD(180 TOWNHOMES) & AS-0.4



Surrounding Area

- Residential
- Mobile Home Multi-family Single-family

- Commercial Along MLK Jr Blvd.
 - Along I-4

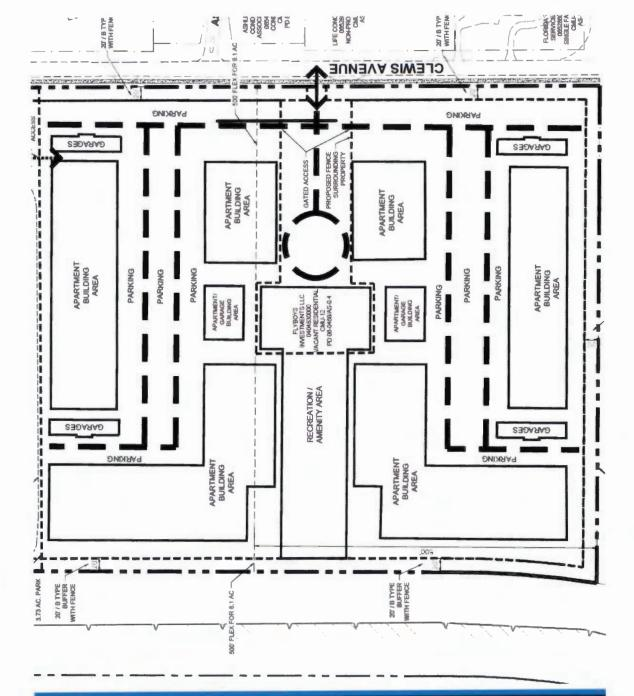



	- amenities he public)	 Flex from adjacent UMU-20 (<u>All Flex Provisions Satisfied</u>) No Variations/Waivers Roadway Design Exception w/ Off-Site Improvements (Propose installation of approximately 1,800' of sidewalk as mitigation) 	
Request	 268 multi-family units + amenities Park (private, open to the public) 	 Flex from adjacent UMU No Variations/Waivers Roadway Design Excepti (Propose installation of approxir 	

Unit Type Layout

- 268 Multi-Family Units
 - 264 Apartments
- 4 Above-Garage Units
- Garages
- Amenities

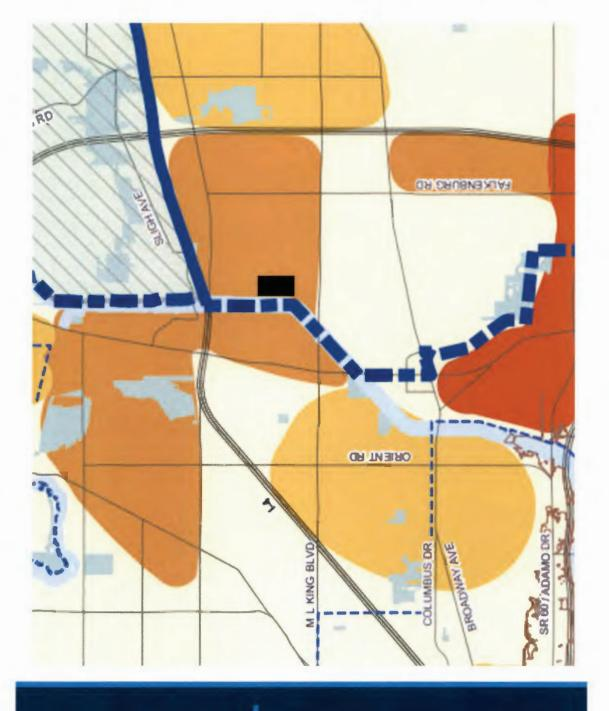
15.7 DU/AC





Area Targeted for Growth – Vision Map Area

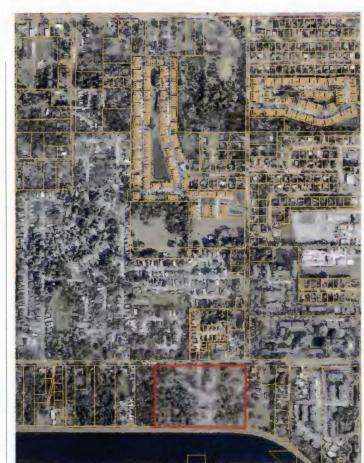
Located in <u>URBAN</u> development area (Level 4).



Comprehensive Plan Consistency

CMU-12

- Requires PD
- > Allows residential & community uses
- > Density
- ▶ 15.7 units per acre with flex
- Complies with all flex provisions
- >No Waivers or Variations



Comprehensive Plan Consistency	Consistent with the Urban Service Area Objectives and Policies related to density and timing of growth:	Objective 1: Hillsborough County shall pro-actively direct new growth into the urban service area with the goal that at least 80% of all population growth will occur within the USA during the planning horizon of this Plan. Within the Urban Service Area, Hillsborough County will not impede agriculture. Building permit activity and other similar measures will be used to evaluate this objective.	Policy 1.4: Compatibility is defined as the characteristics of different uses or activities or design which allow them to be located near or adjacent to each other in harmony. Some elements affecting compatibility include the following: height, scale, mass and built of structures, pedestrian or vehicular traffic, circulation, access and parking impacts, landscaping, lighting, noise, odor and architecture. Compatibility does not mean "the same as." Rather, it refers to the sensitivity of development proposals in maintaining the character of existing development.	 Policy 7.4: The criteria for consideration of a flex request are as follows: The availability and adequacy of public facilities to serve the proposed development accommodated by the flex; The compatibility with surrounding land uses and their density and intensity; The utilization of the flex furthers other goals, objectives and policies of the Future Land Use Element.
Com	 Consistent with the second seco	Objective 1: H growth will oc agriculture. Bl	Policy 1.4: Co each other in vehicular traff same as." Ratl	 Policy 7.4: Th The availab The compa The utilizat

۹.

 Comparison of like uses, or integrated with the adjacent land uses through: Tenst with the Neighborhood/Community Development Objectives and Policies: Every 16.3: Development and redevelopment shall be integrated with the adjacent land uses through: Tenst 16.3: Development and redevelopment shall be integrated with the adjacent land uses through: Tenst 16.3: Development and redevelopment shall be integrated with the adjacent land uses through: Tenst 16.3: Development and redevelopment shall be integrated with the adjacent land uses through: Tenst 10.4: Development and redevelopment shall be integrated with the adjacent land uses in a minimum of 2 land uses in a minimum of 2 land uses in a with the Mixed Use Land Categories of Delevise: Consistent with the Live Land Categories 10 acress or greater in the RMU-35, UMU-20, AND CMU-12 land use categories, an with the Live Deleving and NMU-4 land use categories. A trass 10% of the total building square footage in the project shall be used for uses other than the primary use. A trass 10% of the total building square footage in the project shall be used for uses other than the primary use. A trass 10% of the total building square footage in the project shall be used for uses other than the primary use. A trass totace or greater in SMU-6 and NMU-4 land use categories. A trass 10% of the total building square footage in the project shall be used for uses other than the primary use. A trass 10% of the total building square footage in the project shall be used for uses other than the primary use. A trass totace or greater in SMU-6 and NMU-4 land use categories. A trass 10% of the total building square footage in the project shall be used for uses other than the primary use. A trass totace that the transperiment in the subject shall be used for uses other than the primary use. A trass totace thas that community pla	Comprehensive Plan Consistency	 Consistent with the Neighborhood/Community Development Objectives and Policies: Policy 16.3: Development and redevelopment shall be integrated with the adjacent land uses through: a) the creation of like uses; or b) creation of somplementary uses; or c) mitigation of adverse impacts; and d) transportation/pedestrian connections Consistent with the Mixed Use Land Categories Objectives and Policies: Policy 19.1: Larger new projects proposed in all mixed use plan categories shall be required to develop with a minimum of 2 land uses in accordance with the following: Requirements for 2 land uses will apply to properties 10 acres or greater in the RMU-35, UMU-20, AND CMU-12 land use categories, and to properties 20 acres or greater in SMU-6 and NMU-4 land use categories. At least 10% of the total building square footage in the project shall be used for uses other than the primary use. Consistent with the Livable Communities Element: East Lake Orient Park's natural environment. 	 The Hillsborough River and the Tampa By-Pass Canal are key community assets that should be enjoyed by all. Public access should be maintained in all new developments adjacent to these resources. 	12
--	--------------------------------	---	--	----

Compatibility

- Surrounded by diverse housing types
- Nearby significant commercial uses
- Nearby major employment centers
- >No waivers requested
- Buffers Comply with LDC
- 🎽 North (Park)
- West (Canal)
 East (Clewis Ave)
- South (UMU-20 development potential)
- Setbacks Comply with LDC

Appropriate height for mixed uses in area



2	
($\overline{\mathbf{C}}$
C	2
_	$\frac{1}{2}$
	$\underline{2}$
Ì	5
C	5

- Development Services staff finding: approvable.
- Planning Commission staff finding: consistent.
- > Supports Vision Map
- Respectfully request recommendation of approval

>Legal and Land Planning: Stearns Weaver Miller, PA Traffic Engineer: Lincks & Associates, Inc. Applicant: Falcone & Associates, LLC Civil Engineer: Halff Associates, Inc. Questions?

Adjacent Zoning and Uses

	Existing Use:	SF/Vacant/MH park (NE)	, Single-family homes	SF / Mobile Homes	NA
Adjacent Zonings and Uses	Allowable Use:	Agricultural / Single-family dwellings	Agricultural / Single-family dwellings (AS-0.4) / Comm., Res., Office, Ind. (IPD-2)	Single-Family dwellings	NA
Adjacent Zor	Maximum Density/F.A.R. Permitted by Zoning District:	Min. lot size: 2.5 ac.	2.5 ac.	43,560 sf	NA
	Zoning:	AS-0.4	AS-0.4 & IPD-2 (Interstate PD)	AS-1, RMC-12, PD	Tampa Bypass Canal
	Location:	North/Northeast	South	East	West

16

STEARNS WEAVER MILLER



* Non-Lawyer

PRACTICE AREAS

Land Development

Litigation-Land Use, Environmental & Property Rights Litigation

Environmental

Real Estate

Construction

Planning/GIS Services

Transportation

EDUCATION

M.B.A., Muma College of Business, University of South Florida, 1984

B.A., Furman University, 1975

DAVID M. SMITH

Director of Development & Zoning*, Tampa 813-222-5010 | dsmith@stearnsweaver.com

David M. Smith serves as an in-house consultant in the Land Use and Environmental Department. David's background is in permitting, planning, development, growth management and governmental regulation. He came to the Firm in 1990 from the Hillsborough County Government, where he worked for fourteen and a half years in community development, planning, zoning, and permitting. During his employment with Hillsborough County, he was Manager of Administration and Planning for the County's Community Development Block Grant program, South County Planning Manager and was the County Planning Department representative during all public hearings on the 1989 amendment of the County Comprehensive Plan under the State's Growth Management Act.

He received his undergraduate degree from Furman University and his MBA from the University of South Florida. David's role at the Firm is that of inhouse consultant regarding planning, zoning, permitting, and governmental regulation. His involvement spans all practice areas of the Firm ranging from litigation to transaction. David has also been involved extensively in comprehensive planning, rezoning and land use, as well as eminent domain takings and property rights issues ranging from road widenings and school sites to height restrictions. His expertise and knowledge of zoning, planning, development, and permitting, and his experience managing planners and engineers, provides the Firm with an in-house capability to conduct real estate due diligence, address code enforcement, zoning and development issues, expedite permitting and to assess takings and property rights issues. David provides in-house capability to not only identify key issues but to effectively deal with land use and permitting issues directly or as needed, assemble and coordinate a team of experts to address issues and process a case through the system to conclusion.

REPRESENTATIVE EXPERIENCE

- Obtained a zoning modification on behalf of Piedmont Companies, a developer of Goodwill Industries projects across the country. The 212,000 square foot facility in Hillsborough County will serve a 10-county area, employing over 100 individuals with disabilities and special needs. It is Goodwill Industries-Suncoast, Inc.'s first "build to suit" distribution center in its central Florida territory and will be used as a model for future facilities.
- Negotiated development agreement and zoned 26-acre Housing Authority property for redevelopment into 1,500 units, 180,000 s.f. office, hotel and 85,000 s.f. of retail.

STEARNS WEAVER MILLER

David M. Smith - 2

- Obtained zoning approval for mixed-use residential property in Hillsborough County for 2,200 units.
- Performed due diligence on Florida properties in association with multi-state portfolio purchase.
- Obtained zoning for the first residential tower on the west coast of Florida exceeding fifty stories.
- Coordination of due diligence on numerous hotel and residential project acquisitions and dispositions.
- Appear before local government and regional planning councils as developer applicant representative seeking residential, commercial and mixed-use development approvals.
- Represent developers and investors in acquisition, zoning and development of commercial, hotel, residential and mixed-use projects.
- Represent developers and operators in permitting, code compliance and enforcement matters.
- Represent land owners and developers in annexations and comprehensive plan amendments.
- Represent developers in the Development of Regional Impact process.

PROFESSIONAL & COMMUNITY INVOLVEMENT

- American Planning Association (APA)
- Tampa Bay Builder's Association (TBBA)

PUBLICATIONS

- "Hillsborough County Studying Comprehensive Plan Updates to Facilitate Affordable Housing," Stearns Weaver Miller News Update, July 2, 2021
- "Update: Tampa Bay Local Governments Continue to Enact Burdensome Moratoria," Stearns Weaver Miller News Update, April 30, 2021
- "Hillsborough County Moving Quickly in Proposal to Take Away Density from Rural and Agricultural Landowners," Stearns Weaver Miller News Update, March 4, 2021
- "City of Tampa Holds Important Workshop on Changes in Land Use and Development Policies," Stearns Weaver Miller News Update, November 4, 2020
- "Hillsborough County Sets Aggressive Twelve Program to Remake Development Policies - and Increase Fees," Stearns Weaver Miller News Update, February 12, 2020

STEARNS WEAVER MILLER

David M. Smith - 3

- "Hillsborough County Continues Discussion on Changes in Land Use and Development Policies to Prepare for Smart and Sustainable Growth," Stearns Weaver Miller News Update, January 24, 2020
- "Major Land Use and Development Policies Discussions Continue in Hillsborough County," Stearns Weaver Miller News Update, January 14, 2020
- "Friday Deadline for Hillsborough County's Final Impact Fee Buyback Solicitation," Stearns Weaver Miller News Update, July 17, 2019
- "What's Developing | Spring 2019," Stearns Weaver Miller News Update, April 23, 2019
- "Why Developers and Landowners Should Engage in the U.S. Census Bureau's Designation of Places and Census Tracts Over the Next Three Months," Stearns Weaver Miller News Update, February 20, 2019
- "Opportunities to Reduce Mobility Fees and Monetize Impact Fee Credits as Hillsborough County's Mobility Fee Takes Effect," Stearns Weaver Miller News Alert, January 27, 2017
- "Golf Course Redevelopment Team Update: National and Florida Trends and Recent Local Government Regulatory Responses," Stearns Weaver Miller News Update, July 20, 2016
- "Hillsborough County's Mobility Fee Ordinance Likely to Affect Existing, Ongoing, and Future Projects," Stearns Weaver Miller News Update, April 20, 2016
- "Hillsborough County Releases Draft Mobility Fee Ordinance Ahead of March 24 Commissioner Workshop," Stearns Weaver Miller News Update, March 22, 2016
- "Hillsborough County's Mobility Fee Proposal to Affect Ongoing Projects and Development Agreements," Stearns Weaver Miller News Update, December 11, 2015
- "New Mobility Fees on the Horizon in Hillsborough County," Stearns Weaver Miller News Update, November 23, 2015

STEVEN J. HENRY, P.E. TRANSPORTATION & CIVIL ENGINEER

EDUCATION:	North Carolina State University - 1984 Bachelor of Science in Civil Engineering
REGISTRATION:	Professional Engineer: Florida
RESPONSIBILITIES:	President Senior Project Manager Transportation/Site Planner

PROFESSIONAL EXPERIENCE:

Professional experience includes site engineering, roadway design, and management of engineering studies to evaluate and develop recommendations for public and private projects. Work included the development of final roadway plans for State and City projects, preliminary and final geometric design, interchange design, construction traffic control plans, pavement marking plans, preparing project reports, traffic modelling, Development of Regional Impact Studies, feasibility studies, Environmental Impact Statements, Planned Development Amendment Proposals, Analysis of Development Factors reports, Transportation Analysis studies for rezoning petitions and driveway permits, and site engineering drawings for private developments.

As a former real estate developer, Mr. Henry has been involved in the development of private commercial projects which involved determining the site feasibility, coordination with local and state agencies to obtain approval of projects, and overseeing the construction of the projects.

Mr. Henry has been involved in over 400 rezonings and transportation studies for both private clients and public agencies. Representative projects include:

- Office Depot at Tampa Commons Coordination of all engineering services for new retail/office complex while being primarily responsible for rezoning and land planning services.
- · Luria's Rezoning, transportation planning, and site engineering services for new site in Tampa, Florida.
- Home Depot Planning and engineering services for proposed new store sites and relocations throughout Florida.
- Kash n' Karry Food Stores Development feasibility and transportation planning services for grocery store chain for various sites throughout Florida.
- Barnett Banks, Inc. Preparation of development feasibility studies, site planning, and transportation engineering services for proposed new bank branches throughout the state.
- University Community Hospital (UCH) and UCH-Carrollwood Master planning, site engineering, and transportation services, Hillsborough County, Florida.
- Museum of Science & Industry Transportation and planning services for expansion of existing "hands-on" museum, Hillsborough County, Florida.

- 1

STEVEN J. HENRY, P.E. TRANSPORTATION & CIVIL ENGINEER PAGE 2

, i 🔥 🖒

- Apollo Beach DRI Transportation Analysis (2,500 acre planned unit development), Hillsborough County, Florida.
- Trinity Communities DRI Transportation Analysis (4,000 acre planned unit development), Pasco County, Florida.
- Meadow Point DRI Transportation Analysis (1,800 acre planned unit development), Pasco County, Florida.
- Lakeview DRI Transportation Analysis (3,500 acre planned unit development), Polk County, Florida.
- North Palms Village DRI Transportation Analysis (124 acre planned unit development), Hillsborough County, Florida
- Tri-County Business Park DRI Transportation Analysis (Industrial Park), Hillsborough County, Florida
- Tampa Palms Transportation Analysis (8,500 acre planned unit development), Tampa, Florida.
- Polk Power Station Transportation Analysis (4,000 acre new power station).
- State Road 39 Project Development & Environmental Study.

PROFESSIONAL AFFILIATIONS:

Institute of Transportation Engineers American Planning Association Tampa Bay FSUTMS Users Group

PROFESSIONAL ENGAGEMENTS:

 1991-Date Lincks & Associates, Inc. Tampa, Florida
 1990-1991 Skorman-Waxman Development Corp. Tampa, Florida
 1987-1991 Lincks & Associates, Inc. Tampa, Florida
 1985-1987 DSA Group, Inc. Tampa, Florida

PARTY OF RECORD

