PD Modification Application: MM 22-0782

Zoning Hearing Master Date:

July 25, 2022

September 13, 2022



Development Services Department

BOCC Land Use Meeting Date: REVISED REPORT

1.0 APPLICATION SUMMARY

Applicant:	Turning Point of Tampa
FLU Category:	CMU-12
Service Area:	Urban
Site Acreage:	1.36
Community Plan Area:	Town N' Country
Overlay:	None
Request:	Major Modification to PD 04-1683



Request Summary:

Allow for a 34 10 beds Professional Residential Facility, Health Care Practitioner offices, Administrative Offices and Intensive Outpatient care. No increase in square footage is proposed.

Existing Approvals:

PD 04-1683 (as most recently modified by MM 11-0247) is approved for a maximum of 9,800 14,000 square feet of professional/administrative office and a Professional Residential Facility. The facility is permitted a maximum of 10 residents.

Proposed Modification(s):

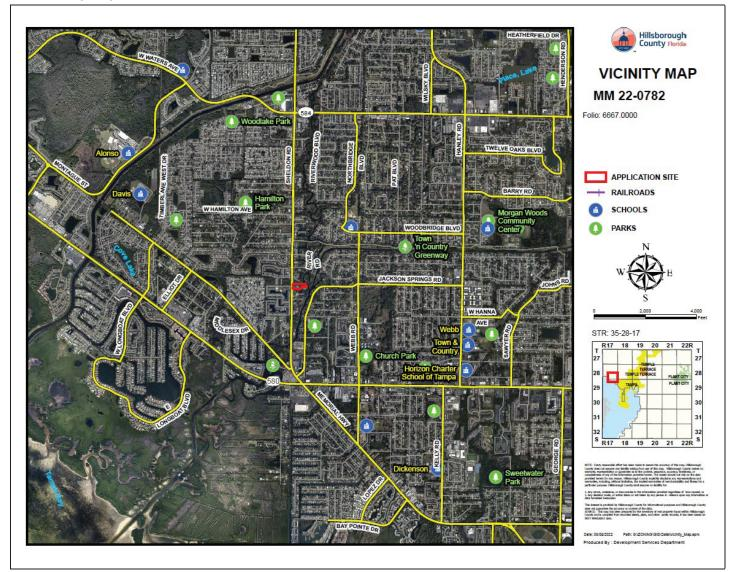
The applicant request includes the following: to allow a maximum of 9,800 GFA for a <u>34</u> <u>10</u> beds Professional Residential Facility, Health Care Practitioner offices, Administrative Offices, and Intensive Outpatient care, as defined in 65D-30.0091 Florida Administrative Code. No increase in building square footage is proposed.

Additional Information: PD Variations None Waiver(s) to the Land Development Code None requested

Planning Commission Recommendation	Consistent	
Development Services Department Recommendation	 Approvable, subject to conditions of approval. 	

2.0 LAND USE MAP SET AND SUMMARY DATA

2.1 Vicinity Map

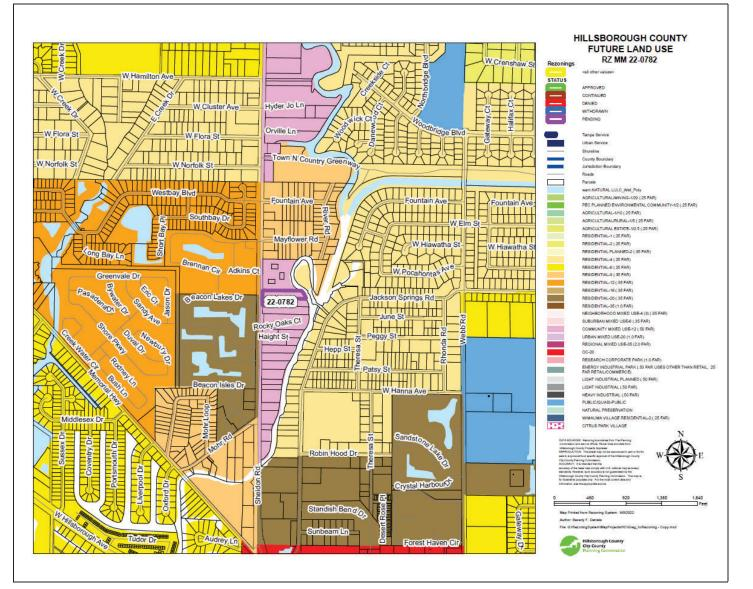


Context of Surrounding Area:

The area is primarily residential with BPO uses and multifamily residential developments along Sheldon Road zoned PD, RMC-9, RMC-12, and RMC-16. Adjacent to the north of the site there are medical offices. To the east is a single-family dwelling. The adjacent property to the south is developed with a church.

2.0 LAND USE MAP SET AND SUMMARY DATA

2.2 Future Land Use Map



Subject Site Future Land Use Category:	CMU-12
Maximum Density/F.A.R.:	0.5 FAR
Typical Uses:	Residential, community retail commercial, offices, research park, light industrial, multi-purpose, clustered residential, mixed use.

2.0 LAND USE MAP SET AND SUMMARY DATA

2.3 Immediate Area Map



Single-Family

Multi Family

Public Lands

Multi Family

*subject to utilities

West

East

RSC-6

RMC-12, 16

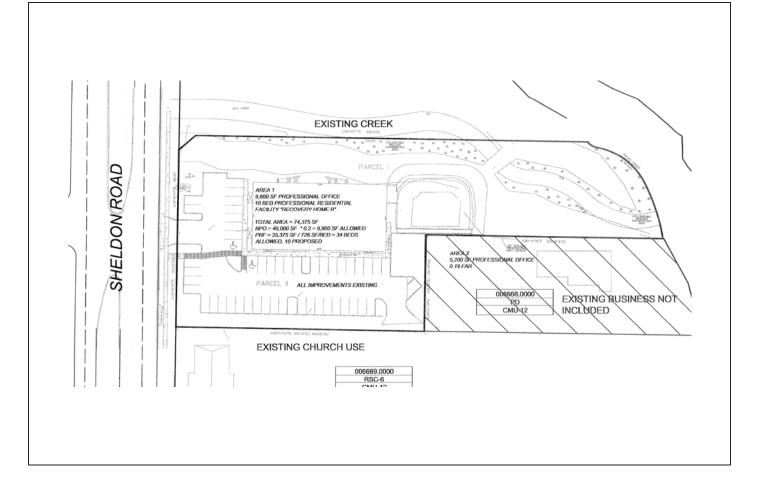
6 unit per acre

12, 16 per acre

APPLICATION NUMBER:	MM 22-0782	
ZHM HEARING DATE:	July 25, 2022	
BOCC LUM MEETING DATE:	September 13, 2022	Case Reviewer: Tania C. Chapela

2.0 LAND USE MAP SET AND SUMMARY DATA

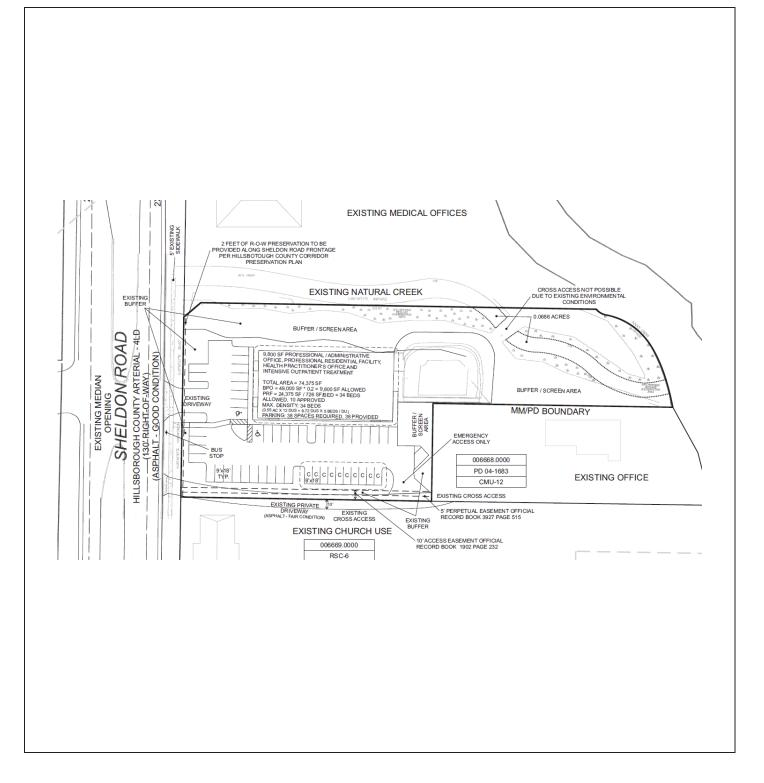
2.4 Approved Site Plan (partial provided below for size and orientation purposes. See Section 8.1 for full site plan)



APPLICATION NUMBER:	MM 22-0782	
ZHM HEARING DATE:	July 25, 2022	
BOCC LUM MEETING DATE:	September 13, 2022	Case Reviewer: Tania C. Chapela

2.0 LAND USE MAP SET AND SUMMARY DATA

2.5 Proposed Site Plan (partial provided below for size and orientation purposes. See Section 8.2 for full site plan)



APPLICATION NUMBER:	MM 22-0782	
ZHM HEARING DATE:	July 25, 2022	
BOCC LUM MEETING DATE:	September 13, 2022	Case Reviewer: Tania C. Chapela

3.0 TRANSPORTATION SUMMARY (FULL TRANSPORTATION REPORT IN SECTION 9 OF STAFF REPORT)

Adjoining Roadways (check if applicable)			
Road Name	Classification	Current Conditions	Select Future Improvements
Sheldon Rd.	County Collector - Urban	4 Lanes □Substandard Road □Sufficient ROW Width	 Corridor Preservation Plan Site Access Improvements Substandard Road Improvements Other

Project Trip Generation Not applicable for this request				
	Average Annual Daily Trips A.M. Peak Hour Trips P.M. Peak Hour Trips			
Existing	201	23	30	
Proposed	341	27	34	
Difference (+/-)	+140	+4	+ 4	

*Trips reported are based on net new external trips unless otherwise noted.

Connectivity and Cross Access Not applicable for this request				
Project Boundary	Primary Access	Additional Connectivity/Access	Cross Access	Finding
North		None	None	Meets LDC
South		None	Vehicular & Pedestrian	Meets LDC
East		None	None	Meets LDC
West	х	None	None	Meets LDC
Notes:				

Design Exception/Administrative Variance			
Road Name/Nature of Request Type Finding			
Choose an item. Choose an item.			
Notes:			

4.0 ADDITIONAL SITE INFORMATION & AGENCY COMMENTS SUMMARY

INFORMATION/REVIEWING AGENCY

INFORMATION/REVIEWING AGENCY				
Environmental:	Comments Received	Objections	Conditions Requested	Additional Information/Comments
Environmental Protection Commission	⊠ Yes □ No	□ Yes ⊠ No	⊠ Yes □ No	
Natural Resources	□ Yes ⊠ No	□ Yes ⊠ No	□ Yes ⊠ No	
Conservation & Environ. Lands Mgmt.	⊠ Yes □ No	□ Yes ⊠ No	□ Yes ⊠ No	
Check if Applicable:	🗌 Potable V	Vater Wellfield Pro	tection Area	
Wetlands/Other Surface Waters	🗌 Significan	t Wildlife Habitat		
Use of Environmentally Sensitive Land Credit		igh Hazard Area burban/Rural Scer	nic Corridor	
Wellhead Protection Area	-	to ELAPP property		
□ Surface Water Resource Protection Area	Other			
Public Facilities:	Comments Received	Objections	Conditions Requested	Additional Information/Comments
Transportation Design Exc./Adm. Variance Requested Off-site Improvements Provided 	⊠ Yes □ No	□ Yes ⊠ No	⊠ Yes □ No	See Staff Report
Service Area/ Water & Wastewater Urban City of Tampa Rural City of Temple Terrace	⊠ Yes □ No	□ Yes ⊠ No	□ Yes ⊠ No	
Hillsborough County School Board Adequate □ K-5 □6-8 □9-12 ⊠N/A Inadequate □ K-5 □6-8 □9-12 ⊠N/A	□ Yes ⊠ No	□ Yes ⊠ No	□ Yes ⊠ No	
Impact/Mobility Fees Medical Office (10,000 s.f. or less) Medical Office (greater than 10,000 s.f.) (Per 1,000 s.f.) (Per 1,000 s.f.) (Per 1,000 s.f.) Mobility: \$19,674 Mobility: \$28,313 Fire: \$158 Fire: \$158				
Comprehensive Plan:	Comments Received	Findings	Conditions Requested	Additional Information/Comments
 Planning Commission ☑ Meets Locational Criteria ☑ N/A ☑ Locational Criteria Waiver Requested 	⊠ Yes □ No	 □ Inconsistent ⊠ Consistent 	□ Yes ⊠ No	
□ Minimum Density Met				

5.0 IMPLEMENTATION RECOMMENDATIONS

5.1 Compatibility

Staff finds the request comparable to the existing uses and it is compatible with the development pattern along this portion of Sheldon Road. No changes have been proposed to the existing building. The density and intensity proposed are under the CMU-12 maximum density of 12 DU/AC and 0.5 FAR.

5.2 Recommendation

Staff recommends approval, subject to conditions.

6.0 PROPOSED CONDITIONS

Approval - Approval of the request, subject to the conditions listed below, is based on the general site plan submitted July 5, 2022.

Prior to PD site plan certification, the applicant shall revise the PD site plan to:

• Remove Note on site plan that reads "Emergency Access only"

• Designate the area shown in red below by shading or hatching the corresponding area and labeling as "Shared Access Facility with Folios 00668.0000 and 06669.0000 – See Conditions of Approval".

- 1. Development of the project shall be limited to <u>14,000</u> <u>9,800</u> square feet of professional/administrative office complex, <u>Health Practitioners Office</u>, <u>Intensive Outpatient care</u> and a Professional Residential Facility.
- 2. The site shall be developed in accordance with the BPO Zoning District design standards, unless specified herein:

Minimum Front Yard:	30 feet
Minimum Side Yard:	20 feet
Minimum Rear Yard:	50 feet
Maximum Height:	35 feet / 2 story building

The development is subject to the LDC Section 6.11.75 Professional Residential Facility regulations, except as referenced herein.

The facility shall be limited to 3,600 square feet within Area 1 The facility is permitted a maximum of $\frac{10}{24}$ 10 residents A waiver of Section 6.11.75.A is granted

- 3. The subject property would be subject to the buffering and screening requirements of Section 6.06.06 of the Hillsborough County Land Development Code, unless specified herein. Enhanced landscaping shall be provided along Sheldon Road, by providing 4" caliper trees to be planted 30 foot on center.
- 4. Approval of this rezoning petition by Hillsborough County does not constitute a guarantee that the Environmental Protection Commission approvals/permits necessary for the development as proposed will be issued, does not itself serve to justify any impacts to wetlands, and does not grant any implied or vested right to environmental approvals.
- 5. If approved, the Developer shall comply with all rules and regulations as found in the Hillsborough County Land Development Code, and all other ordinances and standards in effect at the time of development.
- 6. Cross access to the parcel to the south shall be required if said parcel is redeveloped with

ZHM HEARING DATE:July 25, 2022BOCC LUM MEETING DATE:September 13, 2022

office/commercial uses. A reduction in access connections to Sheldon Road shall be required if determined by the County to be warranted to consolidate access connections as part of the redevelopment of the parcel to the south. Internal project driveways, as shown on the PD site plan, shall be considered Shared Access. Facilities with folios 00668.0000 and 06669.0000. Provided such easements do not already exist within the official public records, the developer shall record in the Official Records of Hillsborough County any easement necessary to permit the owner/developer of the specified adjacent properties (with which access is being shared) to utilize pedestrian and vehicular connection within the Shared Access Facility upon (re)development of the adjacent properties without further consultation. The design and location of all connections shall be subject to the review and approval of Hillsborough County.


- 7. If the notes and/or graphic on the site plan are in conflict with specific zoning conditions and/or the Land Development Code (LDC) regulations, the more restrictive regulation shall apply, unless specifically conditioned otherwise. References to development standards of the LDC in the above stated conditions shall be interpreted as the regulations in effect at the time of preliminary site plan/plat approval.
- 8. The Development of the project shall proceed in strict accordance with the terms and conditions contained in the Development Order, the General Site Plan, the land use conditions contained herein, and all applicable rules, regulations, and ordinances of Hillsborough County.
- 9. Effective as of February 1, 1990, this development order/permit shall meet the concurrency requirements of Chapter 163, Part II, Florida Statutes. Approval of this development order/permit does not constitute a guarantee that there will be public facilities at the time of application for subsequent development orders or permits to allow issuance of such development orders or permits. As Sheldon Road is included in the Hillsborough County Corridor Preservation Plan as a future 6-lane improvement, the developer shall designate up to 2 feet of right of way preservation along the project frontage on Sheldon Road. Building setbacks shall be calculated from the future right-of-way line.
- 10. The subject property contains wetland/OSW areas, which have not been delineated. Knowledge of the actual extent of the wetland and OSW are necessary in order to verify the avoidance of wetland impacts pursuant to Chapter 1-11. Prior to the issuance of any building or land alteration permits or other development, the wetlands/OSWs must be field delineated in their entirety by EPC staff or Southwest Florida Water Management District staff (SWFWMD) and the wetland line surveyed. Once delineated, surveys must be submitted for review and formal approval by EPC staff.
- 11. Chapter 1-11, prohibits wetland impacts unless they are necessary for reasonable use of the property. Staff of the EPC recommends that this requirement be taken into account during the earliest stages of site design so that wetland impacts are avoided or minimized to the greatest extent possible. The size, location, and configuration of the wetlands may result in requirements to reduce or reconfigure the improvements depicted on the plan.
- 12. The Hillsborough County Land Development Code (LDC) defines wetlands and other surface waters as Environmentally Sensitive Areas. Pursuant to the LDC, wetlands and other surface waters are further defined as Conservation Areas or Preservation Areas and these areas must be designated as such on all development plans and plats. A minimum setback must be maintained around the Conservation/Preservation Area and the setback line must also be shown on all future plan submittals.

APPLICATION NUMBER: MM 22-0782

ZHM HEARING DATE:July 25, 2022BOCC LUM MEETING DATE:September 13, 2022

Case Reviewer: Tania C. Chapela

13. Any activity interfering with the integrity of wetland(s) or other surface water(s), such as clearing, excavating, draining or filling, without written authorization from the Executive Director of the EPC or authorized agent, pursuant to Section 1-11.07, would be a violation of Section 17 of the Environmental Protection Act of Hillsborough County, Chapter 84-446, and of Chapter 1-11.



Approval of this re-zoning petition by Hillsborough County does not constitute a guarantee that the project will receive approvals/permits necessary for site development as proposed will be issued, nor does it imply that other required permits needed for site development or building construction are being waived or otherwise approved. The project will be required to comply with the Site Development Plan Review approval process in addition to obtain all necessary building permits for on-site structures.

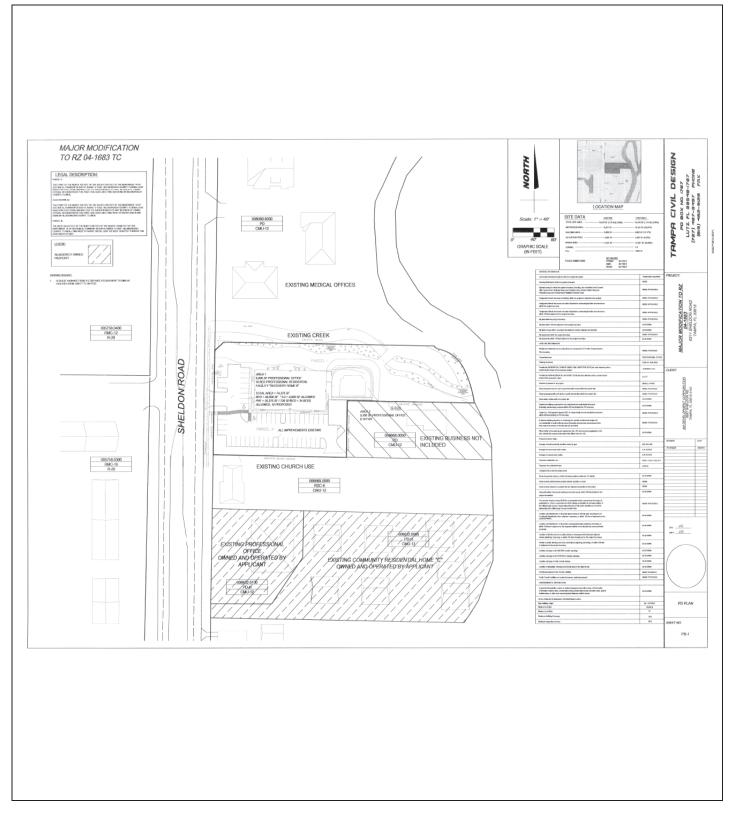
APPLICATION NUMBER:	MM 22-0782
ZHM HEARING DATE:	July 25, 2022
BOCC LUM MEETING DATE:	September 13, 2022

7.0 ADDITIONAL INFORMATION AND/OR GRAPHICS

None.

8.0 SITE PLANS (FULL)


8.1 Approved Site Plan (Full)



APPLICATION NUMBER:	MM 22-0782
ZHM HEARING DATE:	July 25, 2022
BOCC LUM MEETING DATE:	September 13, 2022

8.0 SITE PLANS (FULL)

8.2 Proposed Site Plan (Full) – Sheet 1 of 2



APPLICATION NUMBER:	MM 22-0782
ZHM HEARING DATE:	July 25, 2022
BOCC LUM MEETING DATE:	September 13, 2022

8.0 SITE PLANS (FULL)

8.2 Proposed Site Plan (Full) – Sheet 2 of 2

APPLICATION NUMBER:	MM 22-0782	
ZHM HEARING DATE:	July 25, 2022	
BOCC LUM MEETING DATE:	September 13, 2022	Case Reviewer: Tania C. Chapela

9.0 FULL TRANSPORTATION REPORT (see following pages)



Hillsborough County City-County Planning Commission

Unincorporated Hillsborough County Rezoning			
Hearing Date: July 25, 2022 Report Prepared: July 13, 2022	Petition: MM 22-0782 6311 Sheldon Road East side of Sheldon Road and north of		
	Hillsborough Avenue		
Summary Data:			
Comprehensive Plan Finding:	CONSISTENT		
Adopted Future Land Use:	Community Mixed Use-12 (12 du/ga; 0.50 FAR)		
Service Area:	Urban		
Community Plan:	Town 'N Country		
Rezoning Request:	Major modification to Planned Development (PD 04-1683) to allow health care practitioner and outpatient care uses in existing building		
Parcel Size (Approx.):	1.70 +/- acres (74,375 square feet)		
Street Functional Classification:	Sheldon Road – Arterial Hillsborough Avenue – Principal Arterial		
Locational Criteria:	N/A		
Evacuation Area:	Zone A		

Plan Hillsborough planhillsborough.org planner@plancom.org 813 – 272 – 5940 601 E Kennedy Blvd 18th floor Tampa, FL, 33602

Context

- The subject site is located on the east side of Sheldon Road and north of Hillsborough Avenue on approximately 1.70 acres. The site is in the Urban Service Area and within the limits of the Town 'N Country Community Plan.
- The site has a Future Land Use designation of Community Mixed Use-12 (CMU-12), with typical uses such as residential, community scale retail commercial, office uses, research corporate park uses, light industrial multi-purpose, and clustered residential and/or mixed-use projects at appropriate locations.
- The subject site is surrounded by CMU-12 to the north and south, and Residential-4 (RES-4 to the east across Rocky Creek. To the west across Sheldon Road is designated as Residential-12 (RES-12) and Residential-20 (RES-20). The area surrounding the site mainly contains light commercial uses and multifamily residential developments. Immediately north of the site there are medical offices. There are some single-family dwellings further to the north. Immediately east of the site is a single-family dwelling. Immediately south of the site is a church that shares a cross access easement with professional offices and a community residential home which is owned and operated by the applicant.
- The site is located entirely in the Coastal High Hazard Area (CHHA).
- The subject site is zoned Planned Development (PD). In the general vicinity, the site is surrounded by PD zoning to the north and south. Residential, Single-Family Conventional (RSC-6) zoning is located immediately south and to the east across Rocky Creek. Residential Multi-Family Conventional (RMC-12) and Residential Multi-Family Conventional (RMC-16) zoning is located to the west across Sheldon Road.
- The original Planned Development (PD 04-1683) was most recently approved under Major Modification 11-0247 for 14,000 square feet of professional/administrative office and a Professional Residential Facility "Recovery Home B" limited to 3,600 square feet and 10 residents. A waiver was granted to LDC Section 6.11.75 to the 1,200-foot distance requirement from another Professional Residential Facility.
- The applicant requests a Major Modification to maintain the existing building footprint of 9,800 square feet and convert 3,920 square feet of existing office to medical office for outpatient care.

Compliance with Comprehensive Plan:

The following Goals, Objectives and Policies apply to this rezoning request and are used as a basis for a consistency finding.

Future Land Use Element

Urban Service Area

Objective 1: Hillsborough County shall pro-actively direct new growth into the urban service area with the goal that at least 80% of all population growth will occur within the USA during the planning horizon of this Plan. Within the Urban Service Area, Hillsborough County will not impede

agriculture. Building permit activity and other similar measures will be used to evaluate this objective.

Policy 1.4: Compatibility is defined as the characteristics of different uses or activities or design which allow them to be located near or adjacent to each other in harmony. Some elements affecting compatibility include the following: height, scale, mass and bulk of structures, pedestrian or vehicular traffic, circulation, access and parking impacts, landscaping, lighting, noise, odor and architecture. Compatibility does not mean "the same as." Rather, it refers to the sensitivity of development proposals in maintaining the character of existing development.

Land Use Categories

Objective 8: The Future Land Use Map will include Land Use Categories which outline the maximum level of intensity or density and range of permitted land uses allowed and planned for an area. A table of the land use categories and description of each category can be found in Appendix A.

Policy 8.1: The character of each land use category is defined by building type, residential density, functional use, and the physical composition of the land. The integration of these factors sets the general atmosphere and character of each land use category. Each category has a range of potentially permissible uses which are not exhaustive, but are intended to be illustrative of the character of uses permitted within the land use designation. Not all of those potential uses are routinely acceptable anywhere within that land use category.

Relationship to Land Development Regulations

Objective 9: All existing and future land development regulations shall be made consistent with the Comprehensive Plan, and all development approvals shall be consistent with those development regulations as per the timeframe provided for within Chapter 163, Florida Statutes. Whenever feasible and consistent with Comprehensive Plan policies, land development regulations shall be designed to provide flexible, alternative solutions to problems.

Policy 9.1: Each land use plan category shall have a set of zoning districts that may be permitted within that land use plan category, and development shall not be approved for zoning that is inconsistent with the plan.

Policy 9.2: Developments must meet or exceed the requirements of all land development regulations as established and adopted by Hillsborough County, the state of Florida and the federal government unless such requirements have been previously waived by those governmental bodies.

Environmental Considerations

Objective 13: New development and redevelopment shall not adversely impact environmentally sensitive areas and other significant natural systems as described and required within the Conservation and Aquifer Recharge Element and the Coastal Management Element of the Comprehensive Plan.

Policy 13.3: Environmentally Sensitive Land Credit

Density and FAR calculations for properties that include wetlands will comply with the following calculations and requirements for determining density/intensity credits.

- Wetlands are considered to be the following:
 - Conservation and preservation areas as defined in the Conservation and Aquifer Recharge Element
 - Man-made water bodies as defined (including borrow pits).
- If wetlands are less than 25% of the acreage of the site, density and intensity is calculated based on:
 - Entire project acreage multiplied by Maximum intensity/density for the Future Land Use Category
- If wetlands are 25% or greater of the acreage of the site, density and intensity is calculated based on:
 - Upland acreage of the site multiplied by 1.25 = Acreage available to calculate density/intensity based on
 - That acreage is then multiplied by the Maximum Intensity/Density of the Future Land Use Category

Neighborhood/Community Development

Objective 16: Neighborhood Protection – The neighborhood is the functional unit of community development. There is a need to protect existing, neighborhoods and communities and those that will emerge in the future. To preserve, protect, and enhance neighborhoods and communities, all new development must conform to the following policies.

Policy 16.2: Gradual transitions of intensities between different land uses shall be provided for as new development is proposed and approved, through the use of professional site planning, buffering, and screening techniques and control of specific land uses.

Policy 16.3: Development and redevelopment shall be integrated with the adjacent land uses through:

- a) the creation of like uses; or
- b) creation of complementary uses; or
- c) mitigation of adverse impacts; and
- d) transportation/pedestrian connections

Policy 16.5: Development of higher intensity non-residential land uses that are adjacent to established neighborhoods shall be restricted to collectors and arterials and to locations external to established and developing neighborhoods.

Policy 17.7: New development and redevelopment must mitigate the adverse noise, visual, odor and vibration impacts created by that development upon all adjacent land uses.

Community Design Component (CDC)

4.3 COMMERCIAL CHARACTER

GOAL 9: Evaluate the creation of commercial design standards in a scale and design that complements the character of the community.

Policy 9-1.2: Avoid "strip development patterns for commercial uses.

Policy 9-1.4: Encourage commercial structures to consist of more than one story and be vertically mixed.

5.0 NEIGHBORHOOD LEVEL DESIGN 5.1 COMPATIBILITY

OBJECTIVE 12-1: New developments should recognize the existing community and be designed in a way that is compatible with the established character of the surrounding neighborhood.

Policy 12-1.4: Compatibility may be achieved through the utilization of site design techniques including but not limited to transitions in uses, buffering, setbacks, open space and graduated height restrictions, to affect elements such as height, scale, mass and bulk of structures, pedestrian or vehicular traffic, circulation, access and parking impacts, landscaping, lighting, noise, odor and architecture.

Environmental and Sustainability Section (E&S)

Objective 3.5: Apply adopted criteria, standards, methodologies and procedures to manage and maintain wetlands and/or other surface waters for optimum fisheries and other environmental values in consultation with EPC.

Policies: 3.5.1 Collaborate with the EPC to conserve and protect wetlands and/or other surface waters from detrimental physical and hydrological alteration. Apply a comprehensive planningbased approach to the protection of wetland ecosystems assuring no net loss of ecological values provided by the functions performed by wetlands and/or other surface waters authorized for projects in Hillsborough County.

3.5.2: Collaborate with the EPC through the land planning and development review processes to prohibit unmitigated encroachment into wetlands and/or other surface waters and maintain equivalent functions.

3.5.4: Regulate and conserve wetlands and/or other surface waters through the application of local rules and regulations including mitigation during the development review process.

Staff Analysis of Goals Objectives and Policies:

The subject site is located on the east side of Sheldon Road and north of Hillsborough Avenue on approximately 1.70 acres. The site is in the Urban Service Area and within the limits of the Town 'N Country Community Plan. The applicant requests a major modification to maintain the existing building footprint of 9,800 square feet and convert 3,920 square feet of existing office to medical office for outpatient care.

The subject site is in the Urban Service Area where according to Objective 1 of the Future Land Use Element (FLUE), 80 percent of the county's growth is to be directed. Policy 1.4 requires all new developments to be compatible with the surrounding area, noting that "Compatibility does not mean "the same as." Rather, it refers to the sensitivity of development proposals in maintaining the character of existing development." The proposed medical office and outpatient care services in the Urban Service Area is compatible with the existing character of development in the area as it is located on an arterial roadway with other offices and light commercial uses along the corridor.

The subject site is surrounded by Community Mixed Use-12 (CMU-12) to the north and south, and Residential-4 (RES-4 to the east across Rocky Creek. To the west across Sheldon Road is designated as Residential-12 (RES-12) and Residential-20 (RES-20). The area surrounding the site mainly contains light commercial uses and multifamily residential developments. Immediately north of the site there are medical offices. There are some single-family dwellings further to the north. Immediately east of the site is a single-family dwelling. Immediately south of the site is a church that shares a cross access easement with professional offices and a community residential home which is owned and operated by the applicant.

The proposed rezoning meets the intent of Objective 16 and Policies 16.2, 16.3, 16.5, and 17.7. The proposed medical office and outpatient care is consistent with the neighborhood scale commercial development that is intended in the CMU-12 Future Land Use category. The existing building footprint will not be expanded. The request does not include any waivers to setbacks or buffers. The wetlands on located along the northern and eastern property boundaries serve as a buffer from the single family residential to the east. The proposal meets all Land Development Code Regulations and there no objections from other commenting agencies, therefore it is consistent with Objective 9 and Policy 9.2.

Objective 12-1 and Policy 12-1.4 of the Community Design Component (CDC) discuss how new development shall be compatible with the established character of the surrounding area. The development pattern and character of area of Sheldon Road contains mainly multifamily residential developments, light commercial uses, and other medical office and outpatient care services similar to proposed uses. Goal 9 and Policy 9-1.4 discusses commercial character and how commercial structures should be encouraged to be more than one story and vertically mixed. The existing structure is two stories and the addition of the new medical office use for outpatient treatment meets the intent of this policy.

There are wetlands present on the property. The Environmental Protection Commission (EPC) Wetlands Division has reviewed the proposed rezoning. There is no expansion of the existing building proposed, therefore no wetlands will be impacted. The EPC has determined that a resubmittal is not necessary for the site plan's current configuration. Given that there is a separate approval process for wetland impacts with the Environmental Protection Commission and they currently do not object, Planning Commission staff finds this request consistent with Objective 13 and associated policies in the FLUE and Objective 3.5 and associated policies in the Environmental &Sustainability section.

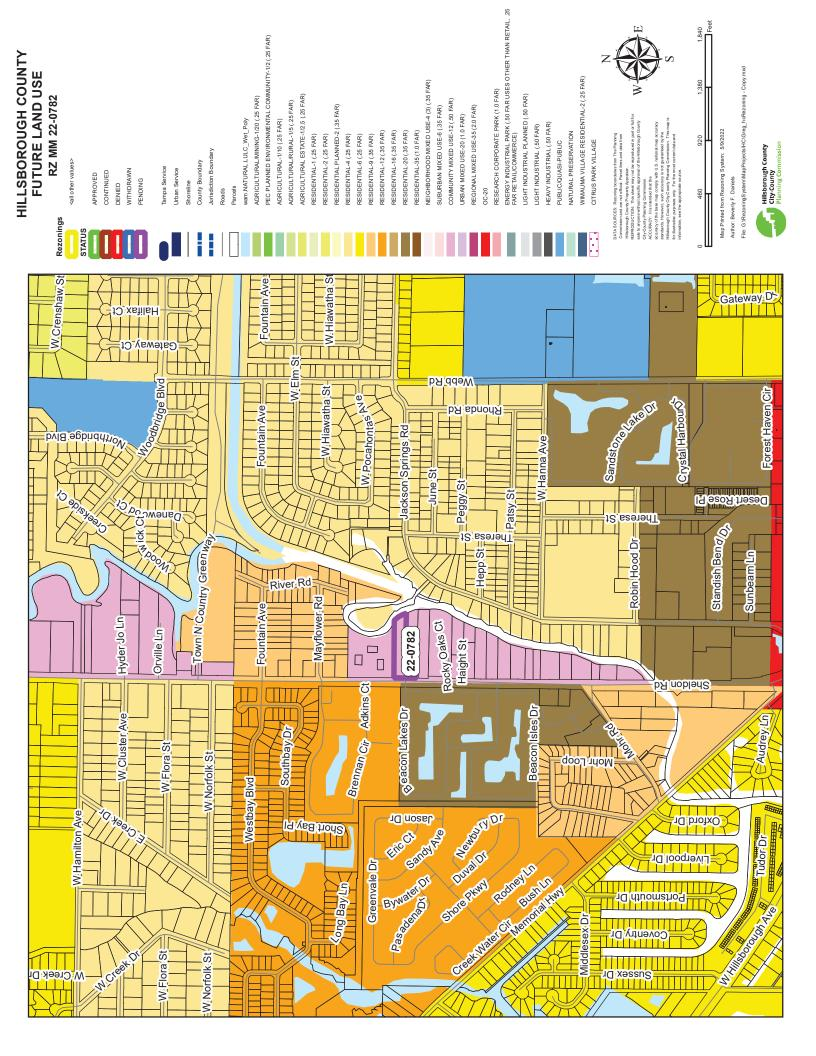
The subject site is located within the limits of the Town 'N Country Community Plan. There are no policies in the Plan that are applicable to this request.

Overall, staff finds that the proposed Major Modification would allow for development that is consistent with the Goals, Objectives, and Policies of the Future Land Use Element of the *Future of Unincorporated Hillsborough County Comprehensive Plan for Unincorporated Hillsborough County*. The proposed use is compatible with the existing development pattern found within the surrounding area.

Recommendation

Based upon the above considerations, Planning Commission staff finds the proposed major modification **CONSISTENT** with the *Future of Hillsborough Comprehensive Plan for*

Unincorporated Hillsborough County, subject to the conditions proposed by the Development Services Department.



COUNTY OF HILLSBOROUGH

RECOMMENDATION OF THE LAND USE HEARING OFFICER

APPLICATION NUMBER:	MM 22-0782
DATE OF HEARING:	July 25, 2022
APPLICANT:	Turning Point of Tampa, Inc.
PETITION REQUEST:	The Major Modification request is to modify PD 04-1683 to permit a 10-bed Professional Residential Facility
LOCATION:	6311 Sheldon Road
SIZE OF PROPERTY:	1.36 acres, m.o.l.
EXISTING ZONING DISTRICT:	PD 04-1683
FUTURE LAND USE CATEGORY:	CMU-12
SERVICE AREA:	Urban
COMMUNITY PLAN:	Town N' Country

DEVELOPMENT REVIEW STAFF REPORT

***Note**: Formatting issues prevented the entire Development Services Department staff report from being copied into the Hearing Master's Recommendation. Therefore, please refer to the Development Services Department web site for the complete staff report.

1.0 APPLICATION SUMMARY

Development Services Department

Applicant: Turning Point of Tampa

FLU Category: CMU-12

Service Area: Urban

Site Acreage: 1.36

Community Plan Area: Town N' Country

Overlay: None

Request: Major Modification to PD 04-1683

Request Summary:

Allow for a 34–10 beds Professional Residential Facility, Health Care Practitioner offices, Administrative Offices and Intensive Outpatient care. No increase in square footage is proposed.

Existing Approvals:

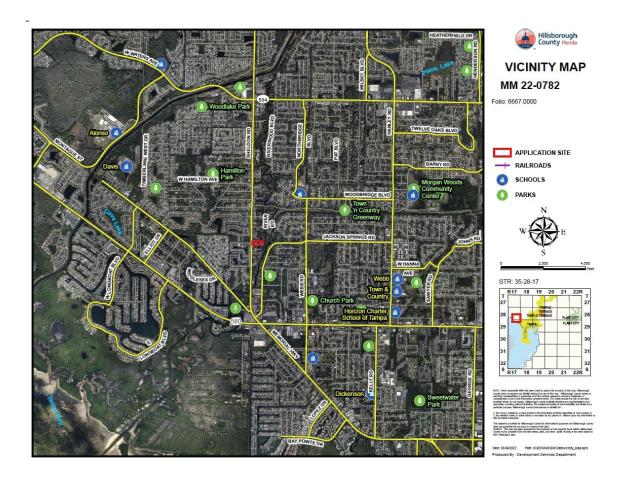
PD 04-1683 (as most recently modified by MM 11-0247) is approved for a maximum of 9,800 14,000 square feet of professional/administrative office and a Professional Residential Facility. The facility is permitted a maximum of 10 residents.

Proposed Modification(s):

The applicant request includes the following: to allow a maximum of 9,800 GFA for a 34 10 beds Professional Residential Facility, Health Care Practitioner offices, Administrative Offices, and Intensive Outpatient care, as defined in 65D-30.0091 Florida Administrative Code. No increase in building square footage is proposed.

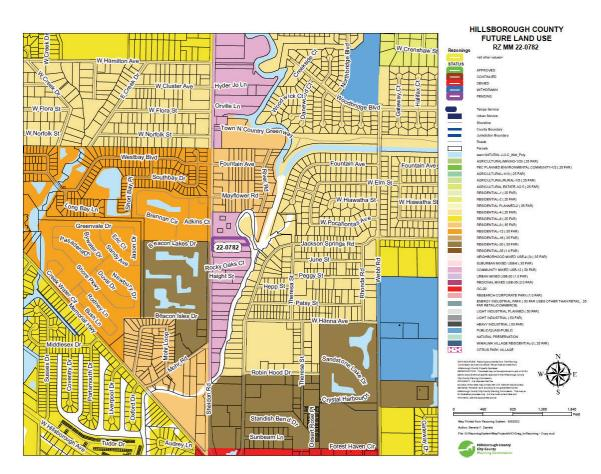
Additional Information:		
- PD Variations	None	
Waiver(s) to the Land Development Code	None requested	
Planning Commission Recommendation	Consistent	
Development Services Department Recommendation	• Approvable, s approval.	subject to conditions of

2.0 LAND USE MAP SET AND SUMMARY DATA 2.1 Vicinity Map



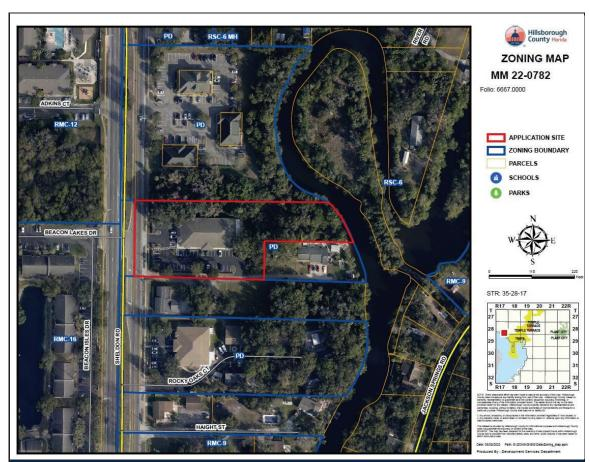
Context of Surrounding Area:

The area is primarily residential with BPO uses and multifamily residential developments along Sheldon Road zoned PD, RMC-9, RMC-12, and RMC-16. Adjacent to the north of the site there are medical offices. To the east is a single-family dwelling. The adjacent property to the south is developed with a church.



2.0 LAND USE MAP SET AND SUMMARY DATA 2.2 Future Land Use Map

	я.
Subject Site Future Land Use Category:	CMU-12
Maximum Density/F.A.R.:	0.5 FAR
Typical Uses:	Residential, community retail commercial, offices, research park, light industrial, multi-purpose, clustered residential, mixed use.



2.0 LAND USE MAP SET AND SUMMARY DATA 2.3 Immediate Area Map

Adjacent Zonings and Uses

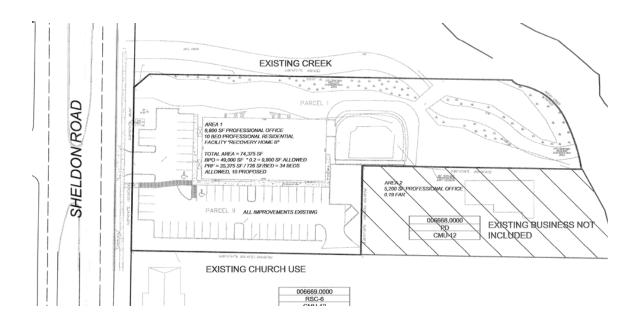
Location :		Maximum Density/F.A.R. Permitted by Zoning District:	Allowable Use:	Existing Use:
North	- PD		Professional and Medical offices	Offices
South	RSC-6	6 unit per acre	Single-Family	Single Family, Church
East	RSC-6	6 unit per acre	Single-Family	Public Lands
			Π	

West	RMC-12, 16	12, 16 per acre	Multi Family	Multi Family
------	---------------	-----------------	--------------	--------------

*subject to utilities

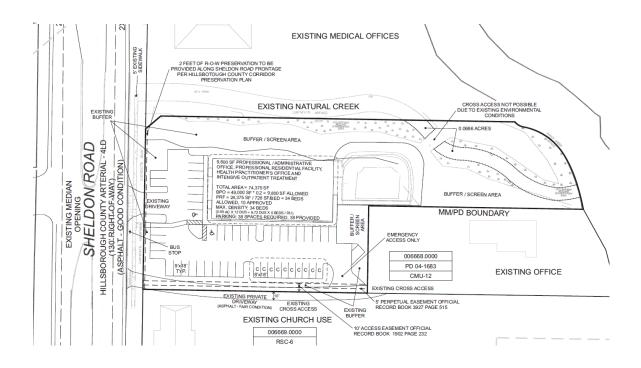
2.0 LAND USE MAP SET AND SUMMARY DATA

2.4 Approved Site Plan (partial provided below for size and orientation purposes. See Section 8.1 for full site plan)



2.0 LAND USE MAP SET AND SUMMARY DATA

2.5 Proposed Site Plan (partial provided below for size and orientation purposes. See Section 8.2 for full site plan)



	Adjoining Roa	dways (check if applie	cable)		
Road Name	Classification	Current Conditions	Select Future Improvements		
Sheldon Rd.	County Collecto - Urban	4 Lanes □Substandard Road □Sufficient ROW Wid	 ☑ Corridor Preservation Plan □ Site Access Improvements □ Substandard Road Improvements □ Other 		
Project Trip Generation Not applicable for this request					
	Average A Trips	Annual Daily A.M. P Trips	eak Hour P.M. Peak Hour Trips		

Existing	201	23	30
Proposed	341	27	34
Difference (+/-)	+140	+4	+4

*Trips reported are based on net new external trips unless otherwise noted.

Project Boundary	Primary Access	Additional Connectivity/Access	Cross Access	_
				Finding
North		None	None	Meets LDC
South		None	Vehicular & Pedestrian	- Meets LDC
East		None	None	Meets LDC
West	x	None	None	Meets LDC

Notes:

Design Exception/Administrative Variance Not applicable for this request				
Road Name/Nature of Request	Туре	Finding		
	Choose an item.	Choose an item.		
Notes:				

4.0 ADDITIONAL SITE INFORMATION & AGENCY COMMENTS SUMMARY

□ Use of Environmentally Sensitive Land Credit

□ Wellhead Protection Area

□ Surface Water Resource Protection Area

□ Potable Water Wellfield Protection Area □ Significant Wildlife Habitat

⊠ Coastal High Hazard Area

□ Urban/Suburban/Rural Scenic Corridor □ Adjacent to ELAPP property

□ Other _____

Transportation

□ Design Exc./Adm. Variance Requested □ Off-site Improvements Provided

Service Area/ Water & Wastewater

☑Urban □ City of Tampa□Rural □ City of Temple Terrace

Hillsborough County School Board

Adequate □ K-5 □6-8 □9-12 ⊠N/A Inadequate □ K-5 □6-8 □9-12 ⊠N/A

Impact/Mobility Fees

Medical Office (10,000 s.f. or less) (Per 1,000 s.f.) Mobility: \$19,674 Fire: \$158

Medical Office (greater than 10,000 s.f.) (Per 1,000 s.f.) Mobility: \$28,313 Fire: \$158

Planning Commission

 \boxtimes Meets Locational Criteria \square N/A \square Locational Criteria Waiver Requested \square Minimum Density Met \boxtimes N/A

5.0 IMPLEMENTATION RECOMMENDATIONS

5.1 Compatibility

Staff finds the request comparable to the existing uses and it is compatible with the development pattern along this portion of Sheldon Road. No changes have been proposed to the existing building. The density and intensity proposed are under the CMU-12 maximum density of 12 DU/AC and 0.5 FAR.

5.2 Recommendation

Staff recommends approval, subject to conditions.

Zoning conditions presented at the Zoning Hearing Master hearing are referenced and incorporated into the Hearing Master's Recommendation.

SUMMARY OF HEARING

THIS CAUSE came on for hearing before the Hillsborough County Land Use Hearing Officer on July 25, 2022. Mr. Brian Grady of the Hillsborough County Development Services Department introduced the petition.

Mr. David Mechanik testified on behalf of the applicant, Turning Point. Mr. Mechanik introduced his development team and stated that the modification was an unusual request as there are no proposed changes to the facility. He added that there are no physical changes. He stated that they are proposing to add an intensive outpatient treatment and health care professional use to the site because an interpretation of County zoning staff stated that was required to continue the counseling that is being conducted on-site. Mr. Mechanik testified that his client provides intensive outpatient treatment which includes group and individual therapy for people seeking help for alcohol, drug and eating disorders. No change to the activities on-site is being proposed. He concluded his presentation by stating that the staff report fully describes the nature of the site and he requested approval of the modification.

Hearing Master Finch asked Mr. Mechanik to clarify the request as the staff report stated that there is an existing approval for 10 residents but that the Major Modification was to ask for 34 beds. Mr. Mechanik replied that was not correct. He stated that he was only asking for 10 beds and that there is no intention to increase that amount. Hearing Master Finch asked Mr. Mechanik if the reference to 34 beds is an error. Mr. Mechanik replied that someone on the staff requested to know what the theoretical maximum was allowed by the Comprehensive Plan and the answer is 34 but there is no intent to develop 34 beds. Hearing Master Finch asked Mr. Mechanik if it was acceptable for the proposed zoning condition to read a maximum of 10 beds. Mr. Mechanik replied yes.

Ms. Tania Chapela of the Development Services Department, testified regarding

the County staff report. Ms. Chapela testified that the request is for a Major Modification to the PD to allow for a maximum 9,800 square foot, 10-bed Professional Residential Facility with health practitioner offices, administrative offices and intensive outpatient care. The existing PD is approved for a maximum of 14,000 square feet of professional administrative office and professional residential facility. The facility is currently permitted a maximum of ten residents. Ms. Chapela described the surrounding land uses and stated that staff finds the request comparable to the existing uses and also compatible with the development pattern along Sheldon Road. No changes are proposed to the existing building.

Hearing Master Finch asked Ms. Chapela to confirm that the zoning condition needs to be changed back from 34 beds to 10 beds and also asked about the waiver mentioned in zoning condition #2 and what it was referring to. Mr. Mechanik replied that distance waiver was previously granted in 2011 when the professional residential use was permitted. No change is proposed.

Ms. Jillian Massey of the Planning Commission testified regarding the Planning Commission staff report. Ms. Massey stated that the property is designated Community Mixed Use-12 by the Future Land Use Map and is located within the Urban Service Area and the Town N Country Community Planning Area. She testified that the proposed medical office and outpatient care facility is compatible with the surrounding area. The request meets Objective 16 as well as Policies 16.2, 16.3, 16.5 and 17.7 regarding neighborhood protection. She concluded her presentation by stating that the modification is consistent with the Comprehensive Plan.

Hearing Master Finch asked audience members if there were any proponents of the application. None replied.

Hearing Master Finch asked audience members if there were any opponents of the application. None replied.

County staff and Mr. Mechanik did not have additional comments.

Hearing Master Finch then concluded the hearing.

EVIDENCE SUBMITTED

No documents were submitted into the record.

PREFACE

All matters that precede the Summary of Hearing section of this Decision are hereby incorporated into and shall constitute a part of the ensuing Findings of Fact and Conclusions of Law.

FINDINGS OF FACT

- The subject site is 1.36 acres in size and is zoned Planned Development (04-1683). The property is designated Community Mixed Use-12 (CMU-12) by the Comprehensive Plan and located in the Urban Service Area and the Town N Country Community Planning Area.
- 2. The Planned Development (PD) is approved for a 14,000 square foot professional/administrative office complex and a Professional Residential Facility with a maximum of 10 beds.
- 3. The Major Modification request proposes to recognize the existing square footage at 9,800 square feet and add the use of health practitioners office and intensive outpatient care.
- 4. The applicant's representative testified that the uses are existing. The facility provides intensive outpatient treatment which includes group and individual therapy for people seeking help for alcohol, drug and eating disorders. No change to the activities on-site or to the facility itself is being proposed. The Major Modification request is due to an interpretation of County staff in order to continue the counseling component of the use.
- 5. No new waivers or Planned Development Variations are requested.
- 6. The Planning Commission staff stated that the request meets Objective 16 as well as Policies 16.2, 16.3, 16.5 and 17.7 regarding neighborhood protection. Planning Commission staff testified that the facility is compatible with the surrounding area and that the modification is consistent with the Comprehensive Plan.
- 7. The existing facility for the treatment of drug, alcohol and eating disorders is compatible with the land uses in the area. No increase in the number of approved beds or the facility is requested. The Major Modification is consistent with the Land Development Code and the Comprehensive Plan.

FINDINGS OF COMPLIANCE/NON-COMPLIANCE WITH THE HILLSBOROUGH COUNTY COMPREHENSIVE PLAN

The Major Modification request is in compliance with and does further the intent of the Goals, Objectives and the Policies of the Future of Hillsborough Comprehensive Plan.

CONCLUSIONS OF LAW

Based on the Findings of Fact cited above, there is substantial competent evidence to demonstrate that the requested Major Modification to the Planned Development zoning is in conformance with the applicable requirements of the Land Development Code and with applicable zoning and established principles of zoning law.

SUMMARY

Planned Development 04-1683 is approved for a 14,000 square foot professional/administrative office complex and a Professional Residential Facility with a maximum of 10 beds.

The Major Modification request proposes to recognize the existing square footage at 9,800 square feet and add the use of health practitioners office and intensive outpatient care. The applicant's representative testified that the uses are existing. The facility provides intensive outpatient treatment which includes group and individual therapy for people seeking help for alcohol, drug and eating disorders. No change to the activities on-site or to the facility itself is being proposed. The Major Modification request is due to an interpretation of County staff in order to continue the counseling component of the use.

No new waivers or Planned Development Variations are requested.

The Planning Commission supports the modification and found it consistent with the Comprehensive Plan.

The existing facility is compatible with the surrounding area and is consistent with the Comprehensive Plan and Land Development Code.

RECOMMENDATION

Based on the foregoing, this recommendation is for **APPROVAL** of the Major Modification to Planned Development 04-1683 as indicated by the Findings of Fact and Conclusions of Law stated above subject to the zoning conditions prepared by the Development Services Department.

Sum M. Fine

August 15, 2022

Susan M. Finch, AICP Land Use Hearing Officer

Date

GENERAL SITE PLAN FOR CERTIFICATION



DEVELOPMENT SERVICES PO Box 1110, Tampa, FL 33601-1110 (813) 272-5600

HILLSBOROUGH COUNTY DEVELOPMENT SERVICES DEPARTMENT

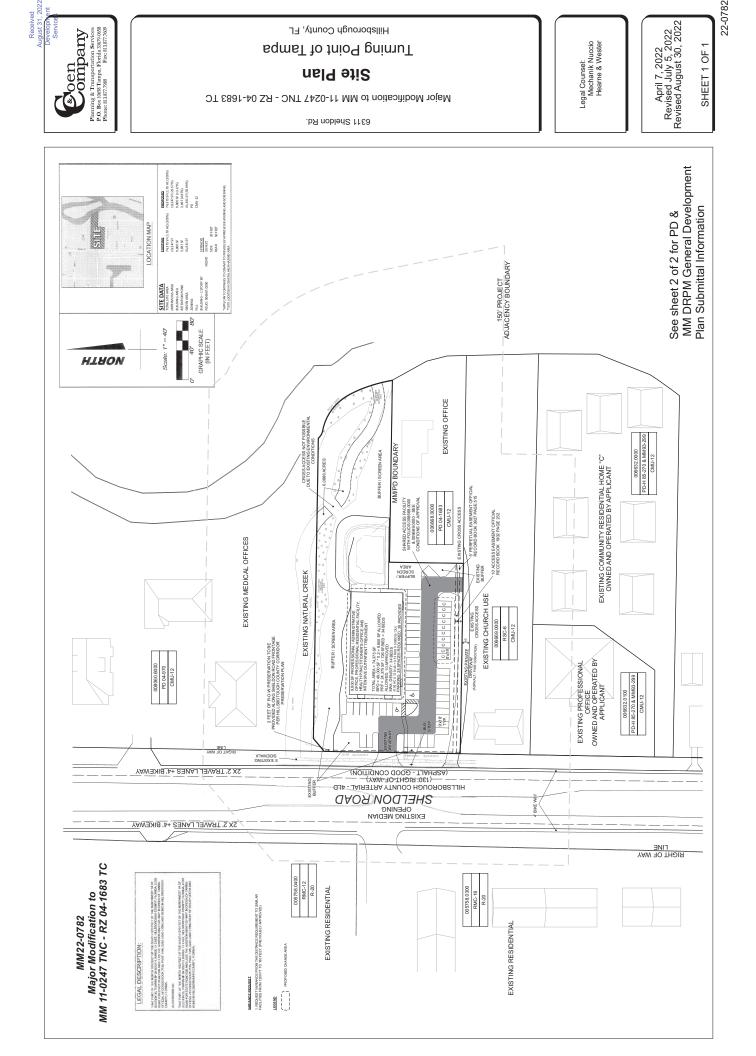
GENERAL SITE PLAN REVIEW/CERTIFICATION


BOARD OF COUNTY COMMISSIONERS

Harry Cohen Ken Hagan Pat Kemp Gwendolyn "Gwen" Myers Kimberly Overman Mariella Smith Stacy R. White COUNTY ADMINISTRATOR Bonnie M. Wise COUNTY ATTORNEY Christine M. Beck INTERNAL AUDITOR Peggy Caskey

DEPUTY COUNTY ADMINISTRATOR Gregory S. Horwedel

Project Name: Turning Point	Татра
Zoning File: RZ-PD (04-1683)	Modification: MM (22-0782)
Atlas Page: None	Submitted: 08/31/22
To Planner for Review: 08/31/22	Date Due: ASAP
Contact Person: David Mechanik	Phone:813-276-1920/dmm@floridalaw.com
Right-Of-Way or Land Required for I	Dedication: Yes No
The Development Services Departm	ent HAS NO OBJECTION to this General Site Plan.
The Development Services Departm Site Plan for the following reasons:	ent RECOMMENDS DISAPPROVAL of this General
Reviewed by: Tania C Chape	ela 09/06/22
Date Agent/Owner notified of Disapp	roval:





22-0782

AGENCY COMMENTS

AGENCY REVIEW COMMENT SHEET

TO: Zoning Technician, Development Services Department **REVIEWER:** Alex Steady, Senior Planner **PLANNING AREA/SECTOR:** Town and Country/ Northwest

DATE: 07/17/2022 AGENCY/DEPT: Transportation PETITION NO: PD 22-0782

This agency has no comments.

X

This agency has no objection.

This agency has no objection, subject to the listed or attached conditions.

This agency objects for the reasons set forth below.

REPORT SUMMARY AND CONCLUSIONS

- The proposed rezoning would result in an increase of trips potentially generated by development of the subject site by 140 average daily trips, 4 trips in the a.m. peak hour, and 4 trips in the p.m. peak hour.
- As Sheldon Road is included in the Hillsborough County Corridor Preservation Plan as a future 6-lane improvement, the developer shall designate up to 2 feet of right of way preservation along the project frontage on Sheldon Road. Building setbacks shall be calculated from the future right-of-way line.
- Internal project driveways, as shown on the PD site plan, shall be considered Shared Access Facilities with folios 00668.0000 and 06669.0000. Provided such easements do not already exist within the official public records, the developer shall record in the Official Records of Hillsborough County any easement necessary to permit the owner/developer of the specified adjacent properties (with which access is being shared) to utilize pedestrian and vehicular connection within the Shared Access Facility upon (re)development of the adjacent properties without further consultation. The design and location of all connections shall be subject to the review and approval of Hillsborough County.
- Transportation Review Section staff has no objection to the proposed request, subject to the conditions of approval provided hereinbelow.

CONDITIONS OF APPROVAL

In addition to the previously approved zoning conditions, which shall carry forward, staff is requesting the following new and other conditions:

Revised Conditions

6. Cross access to the parcel to the south shall be required if said parcel is redeveloped with office/commercial uses. A reduction in access connections to Sheldon Road shall be required if determined by the County to be warranted to consolidate access connections as part of the redevelopment of the parcel to the south.

[Staff is proposing removal of this condition to replace it with a condition that is updated to current standard and practices concerning access.]

9. Effective as of February 1, 1990, this development order/permit shall meet the concurrency requirements of Chapter 163, Part II, Florida Statutes. Approval of this development order/permit does not constitute a guarantee that there will be public facilities at the time of application for

subsequent development orders or permits to allow issuance of such development orders or permits.

[Staff is proposing removal of this condition in order to eliminate outdated language concerning concurrency.]

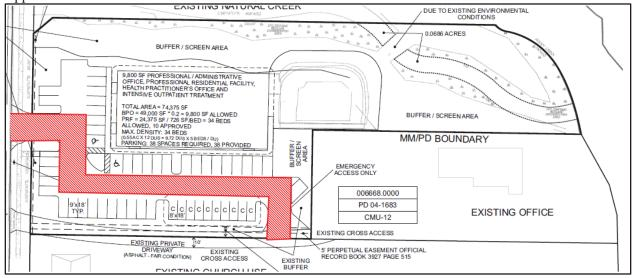
New Conditions:

- Internal project driveways, as shown on the PD site plan, shall be considered Shared Access Facilities with folios 00668.0000 and 06669.0000. Provided such easements do not already exist within the official public records, the developer shall record in the Official Records of Hillsborough County any easement necessary to permit the owner/developer of the specified adjacent properties (with which access is being shared) to utilize pedestrian and vehicular connection within the Shared Access Facility upon (re)development of the adjacent properties without further consultation. The design and location of all connections shall be subject to the review and approval of Hillsborough County.
- As Sheldon Road is included in the Hillsborough County Corridor Preservation Plan as a future 6-lane improvement, the developer shall designate up to 2 feet of right of way preservation along the project frontage on Sheldon Road. Building setbacks shall be calculated from the future right-of-way line.

Other Conditions

Prior to PD site plan certification, the applicant shall revise the PD site plan to:

- Remove Note on site plan that reads "Emergency Access only"
- Designate the area shown in red below by shading or hatching the corresponding area and labeling as "Shared Access Facility with Folios 00668.0000 and 06669.0000 See Conditions of Approval".



PROJECT SUMMARY AND ANALYSIS

The applicant is requesting a modification to PD 04-1683, as most recently amended via MM 11-024. The changes included in Major Modification 22-0782 include a reduction from 14,000 sf of professional/administrative office complex to 9,800 square feet of professional/administrative office, Professional Residential Facility, Health Practitioners' Office, and Intensive Outpatient Treatment as defined by 65D-30.0091 FAC. The site is located on the east side of Sheldon Road and is 0.6 miles north

of the intersection of W Hillsborough Ave and Sheldon Road. The Future Land Use designation of the site is Commercial Mixed Use 12 (CMU-12).

Trip Generation Analysis

Staff has prepared a comparison of the trips potentially generated under the previously approved planned development zoning and the proposed planned development including the additional residential units, utilizing a generalized worst-case scenario. Data presented below is based on the Institute of Transportation Engineer's Trip Generation Manual, 10th Edition.

Approved Zoning:

Zoning, Lane Use/Size	24 Hour	Total Peak Hour Trips	
	Two-Way Volume	AM	PM
PD 14,000 General Office Building (ITE code 712)	201	23	30

Proposed Zoning:

Zoning, Lane Use/Size	24 Hour	Total Peak Hour Trips	
	Two-Way Volume	AM	PM
PD, 9,800 sf of Medical-Dental Office Building (ITE 720)	341	27	34

Trip Generation Difference:

Zoning, Lane Use/Size	24 Hour	Total Peak Hour Trips	
	Two-Way Volume	AM	PM
Difference	+140	+4	+4

The proposed rezoning would result in an increase of trips potentially generated by development of the subject site by 140 average daily trips, 4 trips in the a.m. peak hour, and 4 trips in the p.m. peak hour.

TRANSPORTATION INFRASTRUCTURE SERVING THE SITE

The subject property has frontage on Sheldon Road. Sheldon Road is 4-lane, Hillsborough County maintained, arterial roadway, characterized by +/-12 ft. travel lanes. The existing right-of-way on Sheldon Rd. is +/-130 ft. There are sidewalks, bikes lanes, and curb and gutter on both sides of Sheldon Rd. in the vicinity of the proposed project.

HILLSBOROUGH COUNTY CORRIDOR PRESERVATION PLAN

Sheldon Road is shown on the Hillsborough County Corridor Preservation Plan as a future 6 lane roadway According to the Hillsborough County Transportation Technical Manual, a TS-6 4 lane divided roadway with two 12-foot additional travel lanes would total 134 feet of right of way. Using the best available data, only 4 additional feet is required to be preserved in total for that future improvement, which is split between both sides of the road. The subject property shall preserve 2 feet of additional Right of way along the subject properties' frontage on Sheldon Road.

SITE ACCESS

The project has one existing full access (1) connection on Sheldon Road. If PD 22-0782 is approved, vehicular and pedestrian access will be through the existing access on to Sheldon Road. Cross access is

provided to the south as per section 6.04.03.Q of the Hillsborough County Land Development Code. Cross access is not required to the north due to environmental restrictions.

ROADWAY LEVEL OF SERVICE (LOS)

Level of Service (LOS) information is reported below.

FDOT Generalized Level of Service				
Roadway	From	То	LOS Standard	Peak Hr Directional LOS
SHELDON	HILLSBOROUGH AVE	WATERS AVE	Е	С

Source: 2020 Hillsborough County Level of Service (LOS) Report

3.0 TRANSPORTATION SUMMARY (FULL TRANSPORTATION REPORT IN SECTION 9 OF STAFF REPORT)

Adjoining Roadways (check if applicable)			
Road Name	Classification	Current Conditions	Select Future Improvements
		4 Lanes	Corridor Preservation Plan
Sheldon Road	County Collector	□ Substandard Road	□ Site Access Improvements
Sheluon Kudu	- Urban	□Sufficient ROW Width	Substandard Road Improvements
			🗆 Other

Project Trip Generatio	n □Not applicable for this request		
	Average Annual Daily Trips	A.M. Peak Hour Trips	P.M. Peak Hour Trips
Existing	201	23	30
Proposed	341	27	34
Difference (+/-)	+140	+4	+4

*Trips reported are based on net new external trips unless otherwise noted.

Connectivity and Cross Access Not applicable for this request				
Project Boundary	Primary Access	Additional Connectivity/Access	Cross Access	Finding
North		None	None	Meets LDC
South		None	Vehicular & Pedestrian	Meets LDC
East		None	None	Meets LDC
West	X	None	None	Meets LDC
Notes:				

Design Exception/Administrative Variance ⊠Not applicable for this request		
Road Name/Nature of Request	Туре	Finding
	Choose an item.	Choose an item.
Choose an item. Choose an item.		
Notes:		

4.0 Additional Site Information & Agency Comments Summary			
Transportation	Objections	Conditions Requested	Additional Information/Comments
 Design Exception/Adm. Variance Requested Off-Site Improvements Provided 	□ Yes □N/A ⊠ No	⊠ Yes □ No	See Staff Report.

COMMISSION

Mariella Smith CHAIR Pat Kemp VICE-CHAIR Harry Cohen Ken Hagan Gwendolyn "Gwen" W. Myers Kimberly Overman Stacy White



DIRECTORS

Janet D. Lorton EXECUTIVE DIRECTOR Elaine S. DeLeeuw ADMIN DIVISION Sam Elrabi, P.E. WATER DIVISION Rick Muratti, Esq. LEGAL DEPT Reginald Sanford, MPH AIR DIVISION Steffanie L. Wickham WASTE DIVISION Sterlin Woodard, P.E. WETLANDS DIVISION

AGENCY COMMENT SHEET

REZONING		
HEARING DATE: July 25, 2022 PETITION NO.: 22-0782 EPC REVIEWER: Jackie Perry Cahanin CONTACT INFORMATION: (813) 627-2600 X 1241	COMMENT DATE: May 13, 2022 PROPERTY ADDRESS: 6311 Sheldon Rd, Tampa, FL 33615 FOLIO #: 006667-0000 STR: 35-28S-17E	
EMAIL: <u>cahaninj@epchc.org</u>	51K. 00 200 17 E	
REQUESTED ZONING: Major Mod. to PD		

FINDINGS		
WETLANDS PRESENT	YES	
SITE INSPECTION DATE	02/01/2011	
WETLAND LINE VALIDITY	NO, SWFWMD Surveys expired 11/17/2010	
WETLANDS VERIFICATION (AERIAL PHOTO,	Rocky Creek/WCA located along the northern	
SOILS SURVEY, EPC FILES)	and eastern property boundaries.	

The EPC Wetlands Division has reviewed the proposed rezoning. In the site plan's current configuration, a resubmittal is not necessary. If the zoning proposal changes and/or the site plans are altered, EPC staff will need to review the zoning again. This project as submitted is conceptually justified to move forward through the zoning review process as long as the following conditions are included:

- Approval of this zoning petition by Hillsborough County does not constitute a guarantee that the Environmental Protection Commission of Hillsborough County (EPC) approvals/permits necessary for the development as proposed will be issued, does not itself serve to justify any impact to wetlands, and does not grant any implied or vested right to environmental approvals.
- The construction and location of any proposed wetland impacts are not approved by this correspondence, but shall be reviewed by EPC staff under separate application pursuant to the EPC Wetlands rule detailed in Chapter 1-11, Rules of the EPC, (Chapter 1-11) to determine whether such impacts are necessary to accomplish reasonable use of the subject property.
- Prior to the issuance of any building or land alteration permits or other development, the approved wetland / other surface water (OSW) line must be incorporated into the site plan. The wetland/ OSW line must appear on all site plans, labeled as "EPC Wetland Line", and the wetland must be

Environmental Excellence in a Changing World

labeled as "Wetland Conservation Area" pursuant to the Hillsborough County Land Development Code (LDC).

• Final design of buildings, stormwater retention areas, and ingress/egresses are subject to change pending formal agency jurisdictional determinations of wetland and other surface water boundaries and approval by the appropriate regulatory agencies.

INFORMATIONAL COMMENTS:

The following specific comments are made for informational purposes only and to provide guidance as to the EPC review process. However, future EPC staff review is not limited to the following, regardless of the obviousness of the concern as raised by the general site plan and EPC staff may identify other legitimate concerns at any time prior to final project approval.

- The subject property contains wetland/OSW areas, which have not been delineated. Knowledge of the actual extent of the wetland and OSW are necessary in order to verify the avoidance of wetland impacts pursuant to Chapter 1-11. Prior to the issuance of any building or land alteration permits or other development, the wetlands/OSWs must be field delineated in their entirety by EPC staff or Southwest Florida Water Management District staff (SWFWMD) and the wetland line surveyed. Once delineated, surveys must be submitted for review and formal approval by EPC staff.
- Chapter 1-11, prohibits wetland impacts unless they are necessary for reasonable use of the property. Staff of the EPC recommends that this requirement be taken into account during the earliest stages of site design so that wetland impacts are avoided or minimized to the greatest extent possible. The size, location, and configuration of the wetlands may result in requirements to reduce or reconfigure the improvements depicted on the plan.
- The Hillsborough County Land Development Code (LDC) defines wetlands and other surface waters as Environmentally Sensitive Areas. Pursuant to the LDC, wetlands and other surface waters are further defined as Conservation Areas or Preservation Areas and these areas must be designated as such on all development plans and plats. A minimum setback must be maintained around the Conservation/Preservation Area and the setback line must also be shown on all future plan submittals.
- Any activity interfering with the integrity of wetland(s) or other surface water(s), such as clearing, excavating, draining or filling, without written authorization from the Executive Director of the EPC or authorized agent, pursuant to Section 1-11.07, would be a violation of Section 17 of the Environmental Protection Act of Hillsborough County, Chapter 84-446, and of Chapter 1-11.

Jpc/mst

ec: <u>dmm@floridalandlaw.com</u>

Environmental Excellence in a Changing World

WATER RESOURCE SERVICES REZONING REVIEW COMMENT SHEET: WATER & WASTEWATER

PETITION NO.:MM22-0782REVIEWED BY:Randy RochelleDATE:5/17/2022

FOLIO NO.: 6667.0000

WATER

- The property lies within the _____ Water Service Area. The applicant should contact the provider to determine the availability of water service.
- A <u>8</u> inch water main exists (adjacent to the site), (approximately feet from the site) and is located within the east Right-of-Way of Sheldon Road. ill be the likely point-of-Connection, however there could be additional and/or different points-of-connection determined at the time of the application for service. This is not a reservation of capacity.
- Water distribution system improvements will need to be completed prior to connection to the County's water system. The improvements include ______ and will need to be completed by the ______ prior to issuance of any building permits that will create additional demand on the system.

WASTEWATER

The property lies within the _____ Wastewater Service Area. The applicant should contact the provider to determine the availability of wastewater service.

- A <u>4</u> inch wastewater force main exists (adjacent to the site), (approximately feet from the site) and is located within the east Right-of-Way of Sheldon Road. This will be the likely point-of-connection, however there could be additional and/or different points-of-connection determined at the time of the application for service. This is not a reservation of capacity.
- Wastewater collection system improvements will need to be completed prior to connection to the County's wastewater system. The improvements include ______ and will need to be completed by the _____ prior to issuance of any building permits that will create additional demand on the system.

COMMENTS: <u>The subject rezoning includes parcels that are within the Urban Service Area</u> and would require connection to the County's potable water and wastewater systems

AGENCY REVIEW COMMENT SHEET

TO: ZONING TECHNICIAN, Planning Growth Manag	gement DATE: <u>31 May 2022</u>
REVIEWER: Bernard W. Kaiser, Conservation and E	nvironmental Lands Management
APPLICANT: David Mechanik	PETITION NO: <u>MM 22-0782</u>
LOCATION: Not listed	
FOLIO NO: <u>6667.0000</u>	SEC: TWN: RNG:

 \square This agency has no comments.

This agency has no objection.

This agency has no objection, subject to listed or attached conditions.

This agency objects, based on the listed or attached conditions.

COMMENTS: _____.



NOTE: THIS IS ONLY FOR ESTIMATE PURPOSES, BASED ON THE FEES AT THE TIME THE REVIEW WAS MADE. ACTUAL FEES WILL BE ASSESSED BASED ON PERMIT APPLICATIONS RECEIVED AND BASED ON THE FEE SCHEDULE AT THE TIME OF BUILDING PERMIT APPLICATION.

TO:	Zoning Review, Development Services	DATE: 07/12/2022
REVIEWER:	Ron Barnes, Impact & Mobility Fee Coordinator	
APPLICANT:	Turning Point of Tampa, Inc	PETITION NO: 22-0782
LOCATION:	6311 Sheldon Rd	
FOLIO NO:	6667.0000	

Estimated Fees:

Medical Office (10,000 s.f. or less) (Per 1,000 s.f.) Mobility: \$19,674 less \$7,502 = \$12,172 * 3.92 = \$47,714.24 Fire: No additional fire fees

Project Summary/Description:

Urban Mobility, Northwest Fire - Medical Office - convert 3,920 sq ft general office to medical office

VERBATIM TRANSCRIPT

	Page S SBOROUGH COUNTY, FLORIDA D OF COUNTY COMMISSIONERS
IN RE: ZONE HEARING MAST HEARINGS)))
	NG HEARING MASTER HEARING T OF TESTIMONY AND PROCEEDINGS
BEFORE:	SUSAN FINCH Land Use Hearing Master
DATE:	Monday, July 25, 2022
TIME:	Commencing at 6:00 p.m. Concluding at 11:20 p.m.
PLACE:	Robert W. Saunders, Sr. Public Library Ada T. Payne Community Room 1505 N. Nebraska Avenue Tampa, Florida 33602
Reported via	Cisco Webex Videoconference by:
Exe Ul: 13555 .	hristina M. Walsh, RPR cutive Reporting Service merton Business Center Automobile Blvd., Suite 130 Clearwater, FL 33762 (800) 337-7740

	Page 225
1	HILLSBOROUGH COUNTY, FLORIDA BOARD OF COUNTY COMMISSIONERS
2	ZONING HEARING MASTER HEARINGS
3	July 25, 2022
4	ZONING HEARING MASTER: SUSAN FINCH
5	D10.
6	D10: Application Number: MM 22-0782
7	Applicant:Turning Point of Tampa, Inc.Location:6311 Sheldon Rd.Folio Number:006667.0000
8	Acreage:1.36 acres, more or lessComprehensive Plan:CMU-12
9	Service Area: Urban Existing Zoning: PD 04-1683
10	Request: Major Modification to a Planned Development
11	Deveropmente
12	
13	
14	
15	
16	
17	
18	
19	
20	
21	
22	
23	
24	
25	

Page 226

MR. GRADY: The next item is agenda item 1 2 D-10. It's Major Mod Application 22-0782. The applicant's turning point of Tampa, Incorporated. 3 The request is for a Major Modification to 4 5 existing Planned Development. Tania Chapela will 6 provide staff recommendation after presentation by the applicant. 7 8 MR. MECHANIK: Good evening. My name is David Mechanik here on behalf of the applicant, 9 10 Turning Point. Can you hear me okay? HEARING MASTER FINCH: 11 I can. 12 MR. MECHANIK: Okay. Thank you. I have 13 with me Ms. Robin Piper with Turning Point and our 14 planner and transportation analysis person, Randy 15 Cohen. He'll be here simply to answer questions if 16 you have any regarding the traffic. 17 We are -- this is sort of an unusual 18 request. We're not proposing any changes to the 19 facility. No physical changes whatsoever and, in 20 fact, we are simply proposing to add intensive 21 outpatient treatment and health care professional 22 uses to the site because an interpretation of 23 county zoning staff was that in order to continue 24 the counseling that is being conducted on-site, we 25 needed to add these two as permitted uses.

Page 227 My client's services -- and I should explain 1 2 that -- they provide intensive treatment, outpatient treatment which includes group and 3 4 individual therapy for people seeking help for alcohol, drug, or eating disorders. 5 6 And, again, no change in the activities on the site are being proposed, and no physical 7 8 changes to the property are being proposed. And with that, the staff report fully describes the 9 nature of the site, and we have nothing further to 10 add other than to request your approval at this 11 12 time. Thank you. 13 HEARING MASTER FINCH: Mr. Mechanik, just a 14 quick question just to clarify the request, it 15 reads that the existing approval is permitted for 16 ten residents for the residential facility, but 17 that the Major Modification was to ask for 34 beds. 18 Is that --19 MR. MECHANIK: That's not correct. We only 20 requested ten. There's a notation on the site plan that we only requested ten beds. And we have no 21 22 intention or desire to increase that amount. 23 HEARING MASTER FINCH: So the 34 is an 24 error. It's only ten beds? 25 MR. MECHANIK: Well, if someone on the staff

Page 228 requested what is the theoretical maximum density 1 2 allowed in the Comp Plan category, and the answer was 34. But we do not intend to have 34 beds. The 3 most would be ten. 4 5 HEARING MASTER FINCH: All right. So it 6 would be acceptable to you to have that condition 7 read at a maximum of ten beds? 8 MR. MECHANIK: Yes, ma'am. 9 HEARING MASTER FINCH: All right. Thank you for that clarification. I appreciate it. 10 Does 11 that conclude your presentation? 12 MR. MECHANIK: Yes, ma'am. 13 HEARING MASTER FINCH: All right. Thank you 14 so much. 15 We'll go to Development Services. 16 MS. CHAPELA: Good evening. Tania Chapela, 17 Development Services. 18 The applicant is requesting to allow for a maximum of 9,800-gross floor area for a ten-bed 19 20 professional residential facility, health 21 practitioner offices, administrative offices, and 22 intensive outpatient care. 23 The existing plan is approved for a maximum 24 of 14,000 square feet of professional administrative office and professional residential 25

Page 229 facility. The facility is currently permitted a 1 maximum of ten residents. 2 The area is primarily residential with BPO 3 uses and multifamily residential developments along 4 5 Sheldon Road zoned PD, RSC-9, RMC-12, and RMC-16. 6 Adjacent to the north of the site, there are medical offices; to the east is a single-family 7 8 dwelling. The adjacent property to the south is developed with a church. 9 10 Staff finds the request comparable to the 11 existing uses and is compatible with the 12 development pattern along this portion of Sheldon 13 Road. No changes have been proposed to the 14 existing building. 15 The density and intensity proposed are under 16 the CMU-12 maximum density of 1200 units per acre 17 and 0.5 FAR. This concludes my presentation. I'll 18 be glad to answer your questions. 19 HEARING MASTER FINCH: All right. So, 20 Ms. Chapela, just to clarify, so the proposed 21 conditions, Mr. Mechanik just stated they need --22 currently, they read 34 residents. So it needs to 23 be changed back to ten is what he's saying. 24 And then I have a question about zoning Condition 2 where it mentions a waiver of Section 25

Page 230 6.11.75.A is granted, what does that refer to? 1 It's in Zoning Condition 2. 2 3 MR. MECHANIK: That was a distance waiver that was granted in 2011 when the professional 4 5 residential use was permitted, and that waiver we 6 are not proposing any change. It was granted --7 HEARING MASTER FINCH: So it's previously 8 approved? 9 MR. MECHANIK: Yes, that's correct. 10 HEARING MASTER FINCH: All right. Perfect. 11 Thank you. That answers my question. Thank you. 12 All right. Then we'll go to the Planning 13 Commission, please. 14 MS. MASSEY: This is Jillian Massey with 15 Planning Commission staff. 16 The subject site is located in the Community 17 Mixed-Use-12 Future Land Use designation. It's in 18 the Urban Service Area and within the limits of the 19 Town N Country Community Plan. 20 The proposed medical office and outpatient care services is in the Urban Service Area, and 21 22 it's compatible with the existing character of the 23 development as it's located on an arterial roadway and with other offices and like commercial uses 24 25 along this corridor.

Page 231 The subject site is surrounded by Community 1 2 Mixed-Use-12 to the north and south and Residential-4 to the east across Rocky Creek. 3 То 4 the west across Sheldon Road is designated as 5 Residential-12 and Residential-20. 6 The area surrounding the site mainly contains light commercial uses and multifamily 7 8 residential developments. Immediately north of the site, there are medical offices. There are some 9 single-family dwellings further to the north. 10 Immediately east of the site is a 11 12 single-family dwelling. Immediately south of the 13 site is a church that shares cross-access easement with the professional offices and a Community 14 15 Residential Home, which is owned and operated by 16 the applicant. 17 The proposed rezoning meets the intent of 18 Objective 16 and Policy 16.2, 16.3, and 16.5 and 19 17.7. The proposed medical office and outpatient 20 care is consistent with the neighborhood scale 21 commercial development that is intended in this 22 land use designation. 23 The existing building footprint will not be 24 expanded. The request does not include any waivers 25 to setbacks or buffers. The wetlands located on

Page 232

the northern and eastern property boundary serves as a buffer for the single-family residential to the east.

The proposal meets all Land Development Code regulations, and there are no objections from other commenting agencies. Therefore, it's consistent with Objective 9 and Policy 9.2.

And based upon these considerations, Planning Commission staff finds the proposed Major Modification consistent with the Future of Hillsborough Comprehensive Plan for unincorporated Hillsborough County subject to the conditions proposed by the Development Services Department. And that concludes my testimony. Thank you.

15 HEARING MASTER FINCH: Thank you so much. I 16 appreciate it.

17Is there anyone in the room that would like18to speak in support? No one online? All right.19Anyone in opposition that would like to

20 testify?

Seeing no one, Mr. Grady, anything else?
MR. GRADY: Nothing further.

HEARING MASTER FINCH: All right. Then is the applicant -- would the applicant like the last word?

Executive Reporting Service

1

2

3

4

5

6

7

	Page 233
1	MR. MECHANIK: Just that we would request
2	your recommendation for approval. Thank you.
3	HEARING MASTER FINCH: All right. Thank
4	you, Mr. Mechanik. I appreciate it.
5	We'll close Major Modification 22-0782 and
6	go to the next case.
7	
8	
9	
10	
11	
12	
13	
14	
15	
16	
17	
18	
19	
20	
21	
22	
23	
24	
25	

Executive Reporting Service

T

EXHIBITS SUBMITTED DURING THE ZHM HEARING

< THIS PAGE WAS INTENTIONALLY LEFT BLANK >

< THIS PAGE WAS INTENTIONALLY LEFT BLANK >

PARTY OF RECORD

< THIS PAGE WAS INTENTIONALLY LEFT BLANK >

< THIS PAGE WAS INTENTIONALLY LEFT BLANK >