Rezoning Application: RZ-STD 22-1221

Zoning Hearing Master Date: February 20, 2023

BOCC Land Use Meeting Date: April 11, 2023



Development Services Department

1.0 APPLICATION SUMMARY

Applicant: David Wright / TSP Companies, Inc.

FLU Category: Community Mixed Use-12 (CMU-12)

Service Area: Urban

Site Acreage: 0.85 MOL

Community

East Lake/Orient Park Plan Area:

Overlay: None

> Rezone from Planned Development (PD 85-0445) and Residential - Single-

Request: Family Conventional (RSC-6) to

Commercial Neighborhood Restricted

(CN-R)



Introduction Summary:

The existing zoning is Planned Development (PD 85-0445) which permits General Commercial Restricted uses and Residential – Single-Family Conventional (RSC-6) which permits Single-Family Residential (Conventional Only) pursuant to the development standards in the table below. The proposed zoning is Commercial – Neighborhood Restricted (CN-R) which allows Restricted Neighborhood Commercial, Office and Personal Services uses pursuant to the development standards in the table below. The applicant has offered restrictions limiting uses, prohibiting a drive through, offering enhanced screening and locating storm water retention to the north which provides additional buffering to residential.

	Proposed		
District(s)	PD 85-0445	RSC-6	CN-R
Typical General Use(s)	General Commercial Restricted	Single-Family Residential (Conventional Only)	Restricted Neighborhood Commercial, Office and Personal Services
Acreage	0.17 MOL	0.68 MOL	0.85 MOL
Density/Intensity	Per PD 85-0445	6 du/ga	0.20 F.A.R.
Mathematical Maximum*	747 sf	4 units	7,405 sf

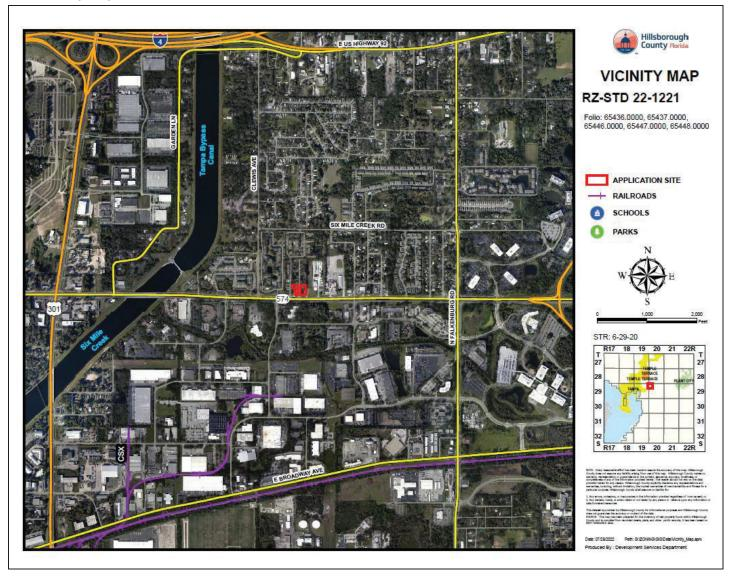
^{*}number represents a pre-development approximation

Development Standards:	Exis	Proposed	
District(s)	PD 85-0445	RSC-6	CN-R
Lot Size / Lot Width	Per PD 85-0445	7,000 sf / 70'	7,000 sf / 70'
Setbacks/Buffering and	Front Per PD 85-0445	25' Front	30' Front
Screening	Rear Per PD 85-0445	25' Rear	Buffer Rear
Screening	Sides Per PD 85-0445	7.5' Sides	Buffer Sides
Height	25′	35′	35′

Planning Commission Recommendation:	Development Services Recommendation:
Inconsistent	Approvable

2.0 LAND USE MAP SET AND SUMMARY DATA

2.1 Vicinity Map

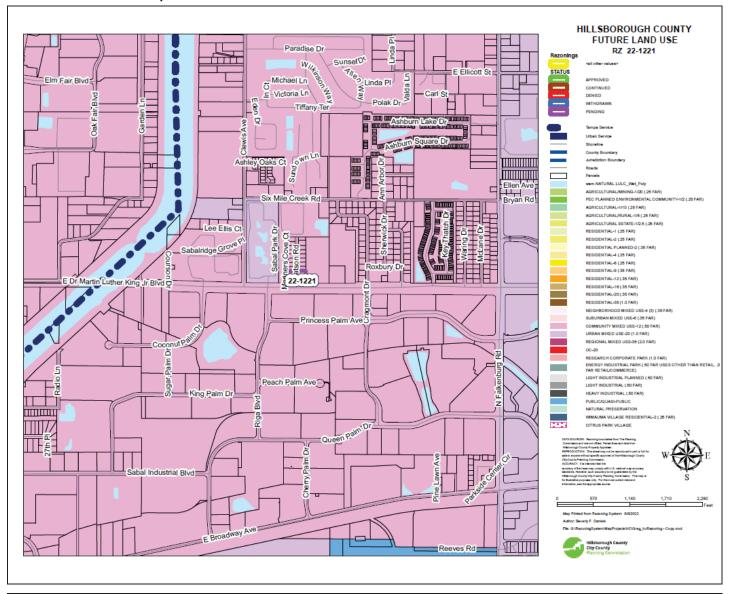


Context of Surrounding Area:

The area consists of single-family and multi-family residential, commercial, and manufacturing. The subject parcels are directly adjacent to single-family residential zoned RSC-6 to the north. To the east the parcels are adjacent to a commercial building supply store zoned M. To the west the parcels are adjacent to commercial zoned CG and multi-family residential zoned PD 01-0715. To the south across State Road 574 (East MLK Jr Blvd.) is an industrial park zoned M.

2.0 LAND USE MAP SET AND SUMMARY DATA

2.2 Future Land Use Map



Subject Site Future Land Use Category:	Community Mixed Use-12 (CMU-12)
Maximum Density:	12.0 dwelling unit per gross acre / 0.50 F.A.R.
Typical Uses:	Residential, community scale retail commercial, office uses, research corporate park uses, light industrial multi-purpose and clustered residential and/or mixed-use projects at appropriate locations. Non-residential land uses must be compatible with residential uses through established techniques of transition or by restricting the location of incompatible uses.

Case Reviewer: Planner Chris Grandlienard, AICP

2.0 LAND USE MAP SET AND SUMMARY DATA

2.3 Immediate Area Map



Adjacent Zonings and Uses

Location:	Zoning:	Maximum Density Permitted by Zoning District:	Allowable Use:	Existing Use:
North	RSC-6	6 du / gross acre	Single-Family Residential (Conventional Only)	Single-Family Residential
South	M	0.75 F.A.R.	Industrial/Manufacturing	Industrial Park
East	M	0.75 F.A.R.	Industrial/Manufacturing	Commercial Building Supply
West	CG, PD 01-0715	0.27 F.AR., Per PD 01-0715	General Commercial, Office and Personal Services, Multi-Family Residential	Commercial, Multi-Family Residential

APPLICATION NUMBER:	RZ-STD 22-1221
ZHM HEARING DATE:	February 20, 2023

3.0 TRANSPORTATION SUMMARY (FULL TRANSPORTATION REPORT IN SECTION 9 OF STAFF REPORT)

Adjoining Roadways (check if applicable)				
Road Name	Classification	Current Conditions	Select Future Improvements	
Watson Road	County Local - Urban	2 Lanes ⊠ Substandard Road □ Sufficient ROW Width	☐ Corridor Preservation Plan☐ Site Access Improvements☐ Substandard Road Improvements☐ Other	
Martin Luther King Blvd	FDOT Principal Arterial - Urban	6 Lanes ☐ Substandard Road ☐ Sufficient ROW Width	☐ Corridor Preservation Plan☐ Site Access Improvements☐ Substandard Road Improvements☐ Other	

Project Trip Generation ☐ Not applicable for this request				
	Average Annual Daily Trips	A.M. Peak Hour Trips	P.M. Peak Hour Trips	
Existing	45	4	5	
Proposed	2,424	176	198	
Difference (+/-)	+2,379	+172	+193	

^{*}Trips reported are based on net new external trips unless otherwise noted.

Connectivity and Cross Access Not applicable for this request				
Project Boundary	Primary Access	Additional Connectivity/Access	Cross Access	Finding
North		Choose an item.	Choose an item.	Choose an item.
South		Choose an item.	Choose an item.	Choose an item.
East		Choose an item.	Choose an item.	Choose an item.
West		Choose an item.	Choose an item.	Choose an item.
Notes:		•		

Design Exception/Administrative Variance Not applicable for this request				
Road Name/Nature of Request Type Finding				
	Choose an item.	Choose an item.		
Choose an item. Choose an item.				
Notes:				

APPLICATION NUMBER: RZ-STD 22-1221
ZHM HEARING DATE: February 20, 2023

BOCC LUM MEETING DATE: April 11, 2023 Case Reviewer: Planner Chris Grandlienard, AICP

4.0 ADDITIONAL SITE INFORMATION & AGENCY COMMENTS SUMMARY

INFORMATION/REVIEWING AGENCY				
Environmental:	Comments Received	Objections	Conditions Requested	Additional Information/Comments
Environmental Protection Commission	⊠ Yes □ No	□ Yes ⊠ No	☐ Yes ⊠ No	No Wetlands Present
Conservation & Environ. Lands Mgmt.	☐ Yes ⊠ No	☐ Yes ⊠ No	☐ Yes ⊠ No	
Check if Applicable: Wetlands/Other Surface Waters Use of Environmentally Sensitive Land Credit Wellhead Protection Area Surface Water Resource Protection Area	 □ Potable Water Wellfield Protection Area □ Significant Wildlife Habitat □ Coastal High Hazard Area □ Urban/Suburban/Rural Scenic Corridor □ Adjacent to ELAPP property □ Other 			
Public Facilities:	Comments Received	Objections	Conditions Requested	Additional Information/Comments
Public Facilities: Transportation □ Design Exc./Adm. Variance Requested □ Off-site Improvements Provided ⊠N/A		Objections ☐ Yes ☑ No		
Transportation ☐ Design Exc./Adm. Variance Requested	Received × Yes	□ Yes	Requested Yes No	
Transportation ☐ Design Exc./Adm. Variance Requested ☐ Off-site Improvements Provided ☒ N/A Service Area/ Water & Wastewater ☒ Urban ☒ City of Tampa	Received ⊠ Yes □ No ⊠ Yes	☐ Yes ⊠ No	Requested Yes No N/A Yes	

APPLICATION NUMBER: RZ-STD 22-1221

ZHM HEARING DATE: February 20, 2023 BOCC LUM MEETING DATE: April 11, 2023

5.0 IMPLEMENTATION RECOMMENDATIONS

5.1 Compatibility

The approximate 0.85 -acre property is comprised of four parcels zoned RSC-6 (Residential – Single-Family Conventional) and one parcel zoned PD 85-0445 with a commercial permitted use. Folios: 65446.0000, 65448.0000 and 65447.0000 have a single-family residence and the rest of the parcels are vacant. The subject parcels are located at the northwest and northeast corners of East Martin Luther King Jr. Boulevard and Watson Road. The area consists of single-family and multi-family residential, commercial, and manufacturing. The subject parcels are directly adjacent to single-family residential zoned RSC-6 to the north. To the east the parcels are adjacent to a commercial building supply store zoned M. To the west the parcels are adjacent to commercial zoned CG and multi-family residential zoned PD 01-0715. To the south across State Road 574 (East MLK Jr. Blvd.) is an industrial park zoned M. The subject property is designated Community Mixed Use-12 (CMU-12) on the Future Land Use map.

Case Reviewer: Planner Chris Grandlienard, AICP

Development Services and the Planning Commission have compatibility concerns with the single-family residential located north of the subject site. Any potential business in the proposed CN-R could impact the neighborhood with noise pollution and traffic congestion. The proposed zoning uses are too intense and high traffic for a property with such a close proximity to residential.

In response to these concerns, the applicant has offered the following mitigating restrictions:

- 1) Stormwater retention shall be located on the north side of the properties adjacent to the RSC-6 zoned properties. This restriction shall apply to the properties located on both sides of Watson Road.
- 2) Enhanced screening shall be provided in the form of a 6-foot solid fence or masonry wall between the Commercial use and the RSC-6 zoned property in addition to the 20-foot buffer with Type B screening. This restriction shall apply to the properties located on both sides of Watson Road.
- 3) Prohibit drive-through.
- 4) The proposed commercial uses shall be restricted to Electric/Electronic Repair (small), Florist Shop, Locksmith, Mail and Package Services, Mail Order Office, News Stand, Optician/Optical Supplies, Photography Studio, Printing Services, Specialty Food Store, Travel Agencies, Watch/Clock/Jewelry Repair, Barber/Beauty Shop, Business Services, Restaurant (Eating Establishment) without drive-up facilities, Coffee Shop without drive-up facilities, Food Trucks, Family Support Services, Medical Office, Professional Office, Professional Services.

The proposed restrictions limit intense and high traffic potential uses such as drive-through. The restrictions also enhance the buffering and screening requirements by moving stormwater retention to the north and providing a 6-foot solid fence or masonry wall between the commercial use and the RSC-6 zoned property. This is in addition to Land Development Code buffering and screening requirements.

Based on the above considerations staff finds the requested CN-R zoning district COMPATIBLE with the existing zoning and development pattern in the area.

5.2 Recommendation

Based on the above considerations, staff finds the request APPROVABLE. As noted, the applicant has offered the following restrictions:

APPLICATION NUMBER: RZ-STD 22-1221
ZHM HEARING DATE: February 20, 2023

BOCC LUM MEETING DATE: April 11, 2023 Case Reviewer: Planner Chris Grandlienard, AICP

- 1) Stormwater retention shall be located on the north side of the properties adjacent to the RSC-6 zoned properties. This restriction shall apply to the properties located on both sides of Watson Road.
- 2) Enhanced screening shall be provided in the form of a 6-foot solid fence or masonry wall between the Commercial use and the RSC-6 zoned property in addition to the 20-foot buffer with Type B screening. This restriction shall apply to the properties located on both sides of Watson Road.
- 3) Prohibit drive-through.
- 4) The proposed commercial uses shall be restricted to Electric/Electronic Repair (small), Florist Shop, Locksmith, Mail and Package Services, Mail Order Office, News Stand, Optician/Optical Supplies, Photography Studio, Printing Services, Specialty Food Store, Travel Agencies, Watch/Clock/Jewelry Repair, Barber/Beauty Shop, Business Services, Restaurant (Eating Establishment) without drive-up facilities, Coffee Shop without drive-up facilities, Food Trucks, Family Support Services, Medical Office, Professional Office, Professional Services.

Zoning Administrator Sign Off:

J/Brian Grady Mon Feb 13 2023 08:32:44

SITE, SUBDIVISION AND BUILDING CONSTRUCTION IN ACCORDANCE WITH HILLSBOROUGH COUNTY SITE DEVELOPMENT PLAN & BUILDING REVIEW AND APPROVAL.

Approval of this re-zoning petition by Hillsborough County does not constitute a guarantee that the project will receive approvals/permits necessary for site development as proposed will be issued, nor does it imply that other required permits needed for site development or building construction are being waived or otherwise approved. The project will be required to comply with the Site Development Plan Review approval process in addition to obtain all necessary building permits for on-site structures.

Case Reviewer: Planner Chris Grandlienard, AICP

6.0 FULL TRANSPORATION REPORT (see following pages)

AGENCY REVIEW COMMENT SHEET

REVIE	ning Technician, Development Services Department WER: Alex Steady, Senior Planner ING AREA/SECTOR: East Lake Orient Park/ Northeast	DATE: 02/09/2023 AGENCY/DEPT: Transportation PETITION NO.: STD 22-1221
	This agency has no comments.	
X	This agency has no objection.	
	This agency objects for the reasons set forth below.	

REPORT SUMMARY AND CONCLUSIONS

- The proposed rezoning would result in an increase of trips potentially generated by development
 of the subject site by 2,379 average daily trips, 172 trips in the a.m. peak hour, and 193 trips in
 the p.m. peak hour.
- As this is a Euclidean zoning request, access will be reviewed at the time of plat/site/construction
 plan review for consistency with applicable rules and regulations within the Hillsborough County
 Land Development Code and Transportation Technical Manual.
- Transportation Review Section staff has no objection to the proposed rezoning.

PROJECT SUMMARY AND ANALYSIS

The applicant is requesting to rezone five parcels totaling +/- 0.84 acres from Residential - Single Family Conventional - 9 (RSC-6) and Planned Development (PD) to Commercial Neighborhood - Restricted (CN-R). The site is located on the north side of the intersection of Watson Road and Martin Luther King Blvd. The Future Land Use designation of the site is Community Mixed Use - 12 (CMU-12).

Trip Generation Analysis

In accordance with the Development Review Procedures Manual (DRPM), no transportation analysis was required to process the proposed rezoning. Staff has prepared a comparison of the trips potentially generated under the existing and proposed zoning designations, utilizing a generalized worst-case scenario. Data presented below is based on the Institute of Transportation Engineer's <u>Trip Generation Manual</u>, 10th Edition

Approved Zoning:

Zoning, Land Use/Size	24 Hour Two- Way Volume	Total Peak Hour Trips	
	way volume	AM	PM
RSC-6, 4 Single Family Dwelling Units (ITE Code 210)	38	3	4
PD, 747 sf Specialty Trade Contractor (TTE Code 180)	7	1	1
Total Trips	45	4	5

Proposed Zoning:

Zoning, Land Use/Size	24 Hour Two- Way Volume	Total Peak Hour Trips	
	way volume	AM	PM
CN, 7,000 sf Fast-Food Restaurant without Drive-			
Through Window	2,424	176	198
(ITE Code 933)			

APPLICATION NUMBER: RZ-STD 22-1221

ZHM HEARING DATE: February 20, 2023

BOCC LUM MEETING DATE: April 11, 2023 Case Reviewer: Planner Chris Grandlienard, AICP

Trip Generation Difference:

Zoning, Land Use/Size	24 Hour Two- Way Volume	Total Peak Hour Trips	
		AM	PM
Difference	+2,379	+172	+193

TRANSPORTATION INFRASTRUCTURE SERVING THE SITE

The subject site has frontage on Martin Luther King Blvd and Watson Road. Martin Luther King Blvd is a 6-lane, undivided, Florida Department of Transportation (FDOT) maintained, Principal Arterial roadway with +/- 12-foot travel lanes. Martin Luther King Blvd has bike lanes and sidewalks on both side of the roadway within the vicinity of the project. Watson Road is Hillsborough County maintained, substandard, local roadway with +/- 15 feet wide pavement. Watson Road does not have sidewalk, bike lanes or curb and cutter on either side of the road within the vicinity of the project.

SITE ACCESS

It is anticipated that the site will have access to Watson Road. During the site review process, any access from the subject site to Shady Acres Road shall be closed, as it is a private residential roadway. As this is a Euclidean zoning request, access will be reviewed at the time of plat/site/construction plan review for consistency with applicable rules and regulations within the Hillsborough County Land Development Code and Transportation Technical Manual.

ROADWAY LEVEL OF SERVICE

Level of Service (LOS) information is reported below. Watson Road is not a regulated road and was not included in the Level of service report.

FDOT Generalized Level of Service				
Roadway From To LOS Standard Peak Hr Directional LO				
M L KING BLVD	I-75	HIGHVIEW RD	D	С

Source: 2020 Hillsborough County Level of Service (LOS) Report

COUNTY OF HILLSBOROUGH LAND USE HEARING OFFICER'S RECOMMENDATION

Application number:	RZ-STD 22-1221
Hearing date:	February 20, 2023
Applicant:	David Wright, TSP Companies, Inc.
Request:	Rezone to CN-R
Location:	Northeast and Northwest corners of East Martin Luther King Blvd. and Watson Road
Parcel size:	.85 acres +/-
Existing zoning:	PD 85-0445 and RSC-6
Future land use designation:	CMU-12 (12 du/ga; 0.5 FAR)
Service area:	Urban Services Area
Community planning area:	East Lake-Orient Park Community Plan

A. APPLICATION REVIEW

DEVELOPMENT SERVICES STAFF REPORT APPLICATION REVIEW SUMMARY AND RECOMMENDATION

Rezoning Application: RZ-STD 22-1221

Zoning Hearing Master Date: February 20, 2023

BOCC Land Use Meeting Date: April 11, 2023



Development Services Department

1.0 APPLICATION SUMMARY

Applicant: David Wright / TSP Companies, Inc.

FLU Category: Community Mixed Use-12 (CMU-12)

Service Area: Urban

Site Acreage: 0.85 MOL

Community

Plan Area: East Lake/Orient Park

Overlay: None

Rezone from Planned Development

(PD 85-0445) and Residential – Single-

Request: Family Conventional (RSC-6) to

Commercial Neighborhood Restricted

(CN-R)



Introduction Summary:

The existing zoning is Planned Development (PD 85-0445) which permits General Commercial Restricted uses and Residential – Single-Family Conventional (RSC-6) which permits Single-Family Residential (Conventional Only) pursuant to the development standards in the table below. The proposed zoning is Commercial – Neighborhood Restricted (CN-R) which allows Restricted Neighborhood Commercial, Office and Personal Services uses pursuant to the development standards in the table below. The applicant has offered restrictions limiting uses, prohibiting a drive through, offering enhanced screening and locating storm water retention to the north which provides additional buffering to residential.

Existing			Proposed
District(s)	PD 85-0445	RSC-6	CN-R
Typical General Use(s)	General Commercial Restricted	Single-Family Residential (Conventional Only)	Restricted Neighborhood Commercial, Office and Personal Services
Acreage	0.17 MOL	0.68 MOL	0.85 MOL
Density/Intensity	Per PD 85-0445	6 du/ga	0.20 F.A.R.
Mathematical Maximum*	747 sf	4 units	7,405 sf

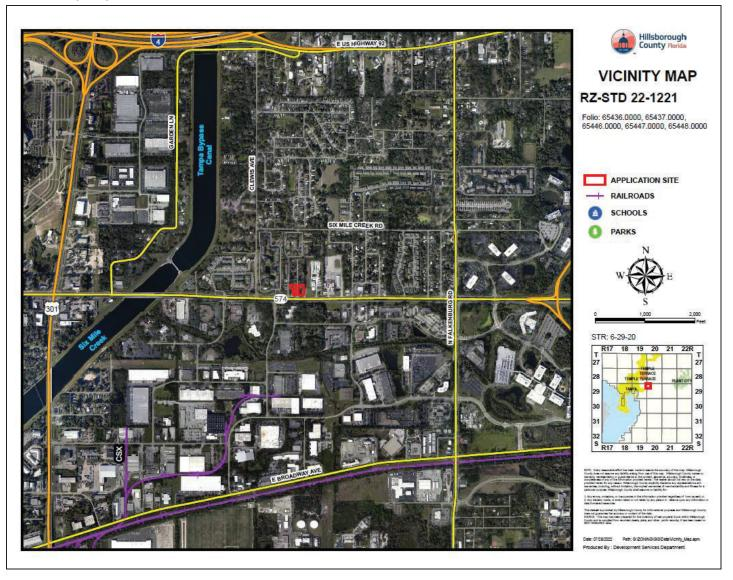
^{*}number represents a pre-development approximation

Development Standards:	Exis	Proposed	
District(s)	PD 85-0445	RSC-6	CN-R
Lot Size / Lot Width	Per PD 85-0445	7,000 sf / 70'	7,000 sf / 70'
Setbacks/Buffering and	Front Per PD 85-0445	25' Front	30' Front
	Rear Per PD 85-0445	25' Rear	Buffer Rear
Screening	Sides Per PD 85-0445	7.5' Sides	Buffer Sides
Height	25′	35′	35'

Planning Commission Recommendation:	Development Services Recommendation:
Inconsistent	Approvable

2.0 LAND USE MAP SET AND SUMMARY DATA

2.1 Vicinity Map



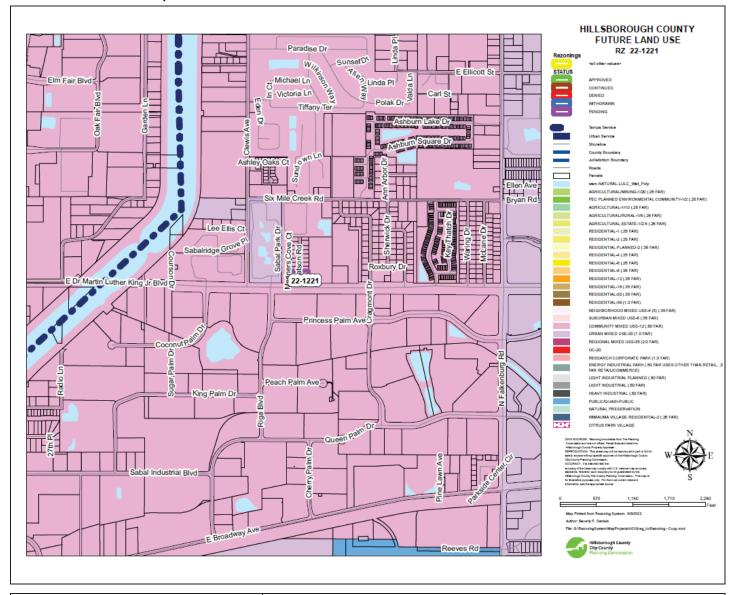
Context of Surrounding Area:

The area consists of single-family and multi-family residential, commercial, and manufacturing. The subject parcels are directly adjacent to single-family residential zoned RSC-6 to the north. To the east the parcels are adjacent to a commercial building supply store zoned M. To the west the parcels are adjacent to commercial zoned CG and multi-family residential zoned PD 01-0715. To the south across State Road 574 (East MLK Jr Blvd.) is an industrial park zoned M.

Case Reviewer: Planner Chris Grandlienard, AICP

2.0 LAND USE MAP SET AND SUMMARY DATA

2.2 Future Land Use Map

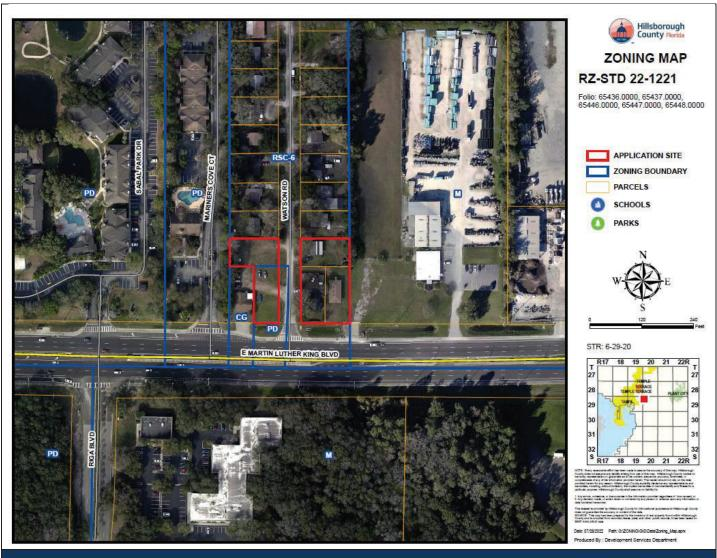


Subject Site Future Land Use Category:	Community Mixed Use-12 (CMU-12)
Maximum Density:	12.0 dwelling unit per gross acre / 0.50 F.A.R.
Typical Uses:	Residential, community scale retail commercial, office uses, research corporate park uses, light industrial multi-purpose and clustered residential and/or mixed-use projects at appropriate locations. Non-residential land uses must be compatible with residential uses through established techniques of transition or by restricting the location of incompatible uses.

BOCC LUM MEETING DATE: April 11, 2023 Case Reviewer: Planner Chris Grandlienard, AICP

2.0 LAND USE MAP SET AND SUMMARY DATA

2.3 Immediate Area Map



Adjacent Zonings and Uses

Location:	Zoning:	Maximum Density Permitted by Zoning District:	Allowable Use:	Existing Use:
North	RSC-6	6 du / gross acre	Single-Family Residential (Conventional Only)	Single-Family Residential
South	M	0.75 F.A.R.	Industrial/Manufacturing	Industrial Park
East	M	0.75 F.A.R.	Industrial/Manufacturing	Commercial Building Supply
West	CG, PD 01-0715	0.27 F.AR., Per PD 01-0715	General Commercial, Office and Personal Services, Multi-Family Residential	Commercial, Multi-Family Residential

APPLICATION NUMBER:	RZ-STD 22-1221
7HM HEARING DATE:	February 20, 2023

3.0 TRANSPORTATION SUMMARY (FULL TRANSPORTATION REPORT IN SECTION 9 OF STAFF REPORT)

Adjoining Roadways (check if applicable)				
Road Name	Classification	Current Conditions	Select Future Improvements	
Watson Road	County Local - Urban	2 Lanes ⊠ Substandard Road □ Sufficient ROW Width	☐ Corridor Preservation Plan☐ Site Access Improvements☐ Substandard Road Improvements☐ Other	
Martin Luther King Blvd	FDOT Principal Arterial - Urban	6 Lanes ☐ Substandard Road ☐ Sufficient ROW Width	☐ Corridor Preservation Plan☐ Site Access Improvements☐ Substandard Road Improvements☐ Other	

Project Trip Generation ☐ Not applicable for this request				
	Average Annual Daily Trips	A.M. Peak Hour Trips	P.M. Peak Hour Trips	
Existing	45	4	5	
Proposed	2,424	176	198	
Difference (+/-)	+2,379	+172	+193	

^{*}Trips reported are based on net new external trips unless otherwise noted.

Connectivity and Cross Access ⊠ Not applicable for this request				
Project Boundary	Primary Access	Additional Connectivity/Access	Cross Access	Finding
North		Choose an item.	Choose an item.	Choose an item.
South		Choose an item.	Choose an item.	Choose an item.
East		Choose an item.	Choose an item.	Choose an item.
West		Choose an item.	Choose an item.	Choose an item.
Notes:	•		•	

Design Exception/Administrative Variance ⊠ Not applicable for this request		
Road Name/Nature of Request	Туре	Finding
	Choose an item.	Choose an item.
	Choose an item.	Choose an item.
Notes:		

APPLICATION NUMBER: RZ-STD 22-1221
ZHM HEARING DATE: February 20, 2023

BOCC LUM MEETING DATE: April 11, 2023 Case Reviewer: Planner Chris Grandlienard, AICP

4.0 ADDITIONAL SITE INFORMATION & AGENCY COMMENTS SUMMARY

INFORMATION/REVIEWING AGENCY				
Environmental:	Comments Received	Objections	Conditions Requested	Additional Information/Comments
Environmental Protection Commission	⊠ Yes □ No	☐ Yes ⊠ No	☐ Yes ⊠ No	No Wetlands Present
Conservation & Environ. Lands Mgmt.	☐ Yes ⊠ No	☐ Yes ⊠ No	☐ Yes ⊠ No	
Check if Applicable: Wetlands/Other Surface Waters Use of Environmentally Sensitive Land Credit Wellhead Protection Area Surface Water Resource Protection Area	 □ Potable Water Wellfield Protection Area □ Significant Wildlife Habitat □ Coastal High Hazard Area □ Urban/Suburban/Rural Scenic Corridor □ Adjacent to ELAPP property □ Other 			
Public Facilities:	Comments Received	Objections	Conditions Requested	Additional Information/Comments
Public Facilities: Transportation □ Design Exc./Adm. Variance Requested □ Off-site Improvements Provided ⊠ N/A		Objections ☐ Yes ☑ No		
Transportation ☐ Design Exc./Adm. Variance Requested	Received Nes	□ Yes	Requested Yes No	
Transportation □ Design Exc./Adm. Variance Requested □ Off-site Improvements Provided ⊠N/A Service Area/ Water & Wastewater □ Urban ☑ City of Tampa	Received ⊠ Yes □ No	☐ Yes ☑ No	Requested Yes No N/A Yes	

APPLICATION NUMBER: RZ-STD 22-1221

ZHM HEARING DATE: February 20, 2023

BOCC LUM MEETING DATE: April 11, 2023 Case Reviewer: Planner Chris Grandlienard, AICP

5.0 IMPLEMENTATION RECOMMENDATIONS

5.1 Compatibility

The approximate 0.85 -acre property is comprised of four parcels zoned RSC-6 (Residential – Single-Family Conventional) and one parcel zoned PD 85-0445 with a commercial permitted use. Folios: 65446.0000, 65448.0000 and 65447.0000 have a single-family residence and the rest of the parcels are vacant. The subject parcels are located at the northwest and northeast corners of East Martin Luther King Jr. Boulevard and Watson Road. The area consists of single-family and multi-family residential, commercial, and manufacturing. The subject parcels are directly adjacent to single-family residential zoned RSC-6 to the north. To the east the parcels are adjacent to a commercial building supply store zoned M. To the west the parcels are adjacent to commercial zoned CG and multi-family residential zoned PD 01-0715. To the south across State Road 574 (East MLK Jr. Blvd.) is an industrial park zoned M. The subject property is designated Community Mixed Use-12 (CMU-12) on the Future Land Use map.

Development Services and the Planning Commission have compatibility concerns with the single-family residential located north of the subject site. Any potential business in the proposed CN-R could impact the neighborhood with noise pollution and traffic congestion. The proposed zoning uses are too intense and high traffic for a property with such a close proximity to residential.

In response to these concerns, the applicant has offered the following mitigating restrictions:

- 1) Stormwater retention shall be located on the north side of the properties adjacent to the RSC-6 zoned properties. This restriction shall apply to the properties located on both sides of Watson Road.
- 2) Enhanced screening shall be provided in the form of a 6-foot solid fence or masonry wall between the Commercial use and the RSC-6 zoned property in addition to the 20-foot buffer with Type B screening. This restriction shall apply to the properties located on both sides of Watson Road.
- 3) Prohibit drive-through.
- 4) The proposed commercial uses shall be restricted to Electric/Electronic Repair (small), Florist Shop, Locksmith, Mail and Package Services, Mail Order Office, News Stand, Optician/Optical Supplies, Photography Studio, Printing Services, Specialty Food Store, Travel Agencies, Watch/Clock/Jewelry Repair, Barber/Beauty Shop, Business Services, Restaurant (Eating Establishment) without drive-up facilities, Coffee Shop without drive-up facilities, Food Trucks, Family Support Services, Medical Office, Professional Office, Professional Services.

The proposed restrictions limit intense and high traffic potential uses such as drive-through. The restrictions also enhance the buffering and screening requirements by moving stormwater retention to the north and providing a 6-foot solid fence or masonry wall between the commercial use and the RSC-6 zoned property. This is in addition to Land Development Code buffering and screening requirements.

Based on the above considerations staff finds the requested CN-R zoning district COMPATIBLE with the existing zoning and development pattern in the area.

5.2 Recommendation

Based on the above considerations, staff finds the request APPROVABLE. As noted, the applicant has offered the following restrictions:

APPLICATION NUMBER:	RZ-STD 22-1221
ZHM HEARING DATE:	February 20, 2023

BOCC LUM MEETING DATE: April 11, 2023 Case Reviewer: Planner Chris Grandlienard, AICP

- 1) Stormwater retention shall be located on the north side of the properties adjacent to the RSC-6 zoned properties. This restriction shall apply to the properties located on both sides of Watson Road.
- 2) Enhanced screening shall be provided in the form of a 6-foot solid fence or masonry wall between the Commercial use and the RSC-6 zoned property in addition to the 20-foot buffer with Type B screening. This restriction shall apply to the properties located on both sides of Watson Road.
- 3) Prohibit drive-through.
- 4) The proposed commercial uses shall be restricted to Electric/Electronic Repair (small), Florist Shop, Locksmith, Mail and Package Services, Mail Order Office, News Stand, Optician/Optical Supplies, Photography Studio, Printing Services, Specialty Food Store, Travel Agencies, Watch/Clock/Jewelry Repair, Barber/Beauty Shop, Business Services, Restaurant (Eating Establishment) without drive-up facilities, Coffee Shop without drive-up facilities, Food Trucks, Family Support Services, Medical Office, Professional Office, Professional Services.

Zoning Administrator Sign Off:

Mon Feb 13 2023 08:32:44

SITE, SUBDIVISION AND BUILDING CONSTRUCTION IN ACCORDANCE WITH HILLSBOROUGH COUNTY SITE DEVELOPMENT PLAN & BUILDING REVIEW AND APPROVAL.

Approval of this re-zoning petition by Hillsborough County does not constitute a guarantee that the project will receive approvals/permits necessary for site development as proposed will be issued, nor does it imply that other required permits needed for site development or building construction are being waived or otherwise approved. The project will be required to comply with the Site Development Plan Review approval process in addition to obtain all necessary building permits for on-site structures.

B. HEARING SUMMARY

This case was heard by the Hillsborough County Land Use Hearing Officer on February 20, 2023. Mr. Brian Grady of the Hillsborough County Development Services Department introduced the petition.

Applicant

Mr. David Wright spoke on behalf of the applicant. Mr. Wright presented the rezoning request, responded to the hearing officer's questions, and provided testimony as reflected in the hearing transcript, a copy of which is attached to and made a part of this recommendation. Mr. Wright stated he disagrees with the Planning Commission's findings of inconsistency with comprehensive plan Future Land Use Element Objective 16, Policy 16.1, 16.2, 16.3, and 16.5. He stated the applicant is offering restrictions limiting the allowable uses to a less intense neighborhood scale and requiring buffering and enhanced screening adjacent to the residential uses north of the Subject Property. He stated the proposed CN-R uses will be located external to the existing residential neighborhood and on an arterial roadway. Mr. Wright stated he is not a certified planner, but has extensive experience in planning, permitting, and land development.

Development Services Department

Mr. Chris Grandlienard, Hillsborough County Development Services Department, presented a summary of the findings and analysis as detailed in the staff report previously submitted into the record.

Planning Commission

Ms. Karla Llanos, Hillsborough County City-County Planning Commission, presented a summary of the findings and analysis as detailed in the Planning Commission report previously submitted into the record.

Proponents

The hearing officer asked whether there was anyone at the hearing in person or online to speak in support of the application. There were none.

Opponents

The hearing officer asked whether there was anyone at the hearing in person or online to speak in opposition to the application. There were none.

Development Services Department

Mr. Grady stated the Development Services Department had nothing further.

Applicant Rebuttal

Mr. Wright stated the applicant had nothing further.

The hearing officer closed the hearing RZ-STD 22-1221.

C. EVIDENCE SUMBITTED

No additional documentary evidence was submitted to the record at the hearing.

D. FINDINGS OF FACT

- 1. The Subject Property consists of five parcels with a total of approximately .85 acres at East Martin Luther King Jr. Boulevard and Watson Road in Tampa. The parcels are platted lots within the Gold Coast Subdivision, plat recorded December 26, 1957 in Plat Book 33, page 96, and the Gold Coast Subdivision First Addition, plat recorded March 4, 1959 in Plat Book 35, page 23, public records of Hillsborough County, Florida.
- 2. The Subject Property is designated CMU-12 on the Future Land Use Map. Four of the Subject Property's parcels are zoned RSC-6, which allows single-family conventional residential uses, and one of the parcels is zoned PD 85-0445, which allows 747 square feet of General Commercial Restricted uses.
- 3. The Subject Property is located within the boundaries of the East Lake-Orient Park Community Plan and is within the Urban Services Area.
- 4. Two of the Subject Property's parcels are vacant, and three parcels are developed with single-family homes. The Hillsborough County Property Appraiser's website shows two of the single-family homes were built in 1959 and one was built in 2019.
- 5. Watson Road, which is a county local-urban substandard roadway, runs between the parcels that make up the Subject Property. Three of the five parcels are situated on the east side of Watson Road, and two of the five parcels are situated on the west side of Watson Road. Three of the parcels have frontage on East Martin Luther King Jr. Boulevard.
- 6. The surrounding area consists of single-family and multi-family residential, commercial, and manufacturing uses. Adjacent properties include single-family residential parcels zoned RSC-6 to the north; a commercial parcel zoned M developed with a building supply store to the east; commercial parcels zoned CG and multi-family residential zoned PD 01-0715 to the west; East Martin Luther King Boulevard and an industrial park zoned M to the south.
- 7. The applicant is requesting to rezone the Subject Property to Commercial Neighborhood-Restricted (CN-R), with commercial uses restricted to specific types.
- 8. The applicant is proposing commercial uses be restricted to Electric/Electronic Repair (small), Florist Shop, Locksmith, Mail and Package Services, Mail Order Office, News Stand, Optician/Optical Supplies, Photography Studio, Printing Services, Specialty Food Store, Travel Agencies, Watch/Clock/Jewelry Repair,

Barber/Beauty Shop, Business Services, Restaurant (Eating Establishment) without drive-up facilities, Coffee Shop without drive-up facilities, Food Trucks, Family Support Services, Medical Office, Professional Office, and Professional Services.

- 9. Transportation staff stated in their Agency Review Comment Sheet that the proposed rezoning would result in an increase of trips potentially generated by development of the Subject Property by 2,379 average daily trips, 172 trips in the a.m. peak hour, and 193 trips in the p.m. peak hour. Transportation staff's comparison used a generalized worst-case scenario based on the Institute of Transportation Engineers' Trip Generation Manual, 10th Edition. Transportation staff stated it is anticipated the Subject Property will have access to Watson Road, which is a county-maintained, substandard local roadway with +/- 15 feet-wide pavement with no sidewalk, bike lanes, or curb.
- 10. The applicant has proposed additional mitigating restrictions consisting of the following: (1) stormwater retention shall be located on the north side of the Subject Property's parcels adjacent to the RSC-6 zoned parcels on both sides of Watson Road; (2) enhanced screening shall be provided in the form of a six-foot solid fence or masonry wall between the commercial uses and the RSC-6 zoned properties on both sides of Watson Road in addition to the 20-foot buffer with Type B screening; (3) drive-through facilities shall be prohibited.
- 11. Development Services Department staff and Planning Commission staff found compatibility concerns with the single-family residential uses located north of the Subject Property. Staff found the proposed business uses on the Subject Property could impact the residential neighborhood with noise pollution and traffic congestion and would be too intense and high traffic for a property with such proximity to residential uses.
- 12. However, Development Services Department staff found the proposed restrictions would limit the intensity and high traffic potential, and would enhance buffering and screening by placing stormwater retention and solid fence or masonry wall between the commercial uses and residential uses. Based on these restrictions, the Development Services staff found the proposed rezoning compatible with the existing zoning and development pattern in the area.
- 13. Planning Commission staff found the restricted uses would not allow adequate area for buffering and would allow for intense uses within the established residential neighborhood in which the Subject Property is located. Planning Commission staff further found the proposed CN-R rezoning would not provide gradual transition between commercial uses on Subject Property and the existing residential uses. Staff found the Subject Property is not within a commercial redevelopment area and the proposed CN-R uses would not complement the residential character of the existing community and would be too intense for the existing community. Staff found the rezoning to CN-R would allow commercial

uses that are incompatible with the neighborhoods north of the Subject Property and would not be consistent with the goals of the East Lake-Orient Park Community Plan. Planning Commission staff concluded that even with the proposed restrictions on uses and mitigating site design requirements the proposed rezoning is inconsistent with the comprehensive plan and the East Lake-Orient Park Community Plan

E. FINDINGS OF COMPLIANCE OR NON-COMPLIANCE WITH COMPREHENSIVE PLAN

The record evidence demonstrates the proposed rezoning request is not in compliance with, and does not further the intent of the Goals, Objectives, and Policies of the Future of Hillsborough Comprehensive Plan for Unincorporated Hillsborough County.

F. CONCLUSIONS OF LAW

A development order is consistent with the comprehensive plan if "the land uses, densities or intensities, and other aspects of development permitted by such order...are compatible with and further the objectives, policies, land uses, and densities or intensities in the comprehensive plan and if it meets all other criteria enumerated by the local government." § 163.3194(3)(a), Fla. Stat. (2022). Based on the evidence and testimony submitted in the record and at the hearing, including reports and testimony of Development Services Staff and Planning Commission staff, applicant's testimony and evidence, there is substantial competent evidence demonstrating the requested rezoning is not consistent with the *Future of Hillsborough Comprehensive Plan for Unincorporated Hillsborough County*, and does not comply with the applicable requirements of the Hillsborough County Land Development Code.

G. SUMMARY

The applicant is requesting to rezone the Subject Property to Commercial Neighborhood-Restricted (CN-R), with commercial uses restricted to specific types. The applicant is proposing commercial uses be restricted to Electric/Electronic Repair (small), Florist Shop, Locksmith, Mail and Package Services, Mail Order Office, News Stand, Optician/Optical Supplies, Photography Studio, Printing Services, Specialty Food Store, Travel Agencies, Watch/Clock/Jewelry Repair, Barber/Beauty Shop, Business Services, Restaurant (Eating Establishment) without drive-up facilities, Coffee Shop without drive-up facilities, Food Trucks, Family Support Services, Medical Office, Professional Office, and Professional Services.

The applicant has proposed additional mitigating restrictions consisting of the following: (1) stormwater retention shall be located on the north side of the Subject Property's parcels adjacent to the RSC-6 zoned parcels on both sides of Watson Road; (2) enhanced screening shall be provided in the form of a six-foot solid fence or masonry wall between the commercial uses and the RSC-6 zoned properties on both sides of Watson Road in

addition to the 20-foot buffer with Type B screening; (3) drive-through facilities shall be prohibited.

H. RECOMMENDATION

Based on the foregoing Findings of Fact and Conclusions of Law, this recommendation is for **DENIAL** of the rezoning request.

March 13, 2023

Pamela Oo Hatley Pamela Jo Hatley PhD, DD Date:

Land Use Hearing Officer

replically 20, 2025	
HILLSBOROUGH COUNTY, FLORIDA	
BOARD OF COUNTY COMMISSIONERS	
X	
IN RE:	
ZONE HEARING MASTER) HEARINGS)	
X	
ZONING HEARING MASTER HEARING TRANSCRIPT OF TESTIMONY AND PROCEEDINGS	
BEFORE: PAMELA JO HATLEY Land Use Hearing Master	
DATE: Monday, February 20, 2023	
TIME: Commencing at 6:00 p.m. Concluding at 8:11 p.m.	
LOCATION: Hillsborough County Planning Commission Board Room-2nd Floor	

Reported via Cisco Webex Videoconference by: Samantha Kozlowski, CER

601 East Kennedy Boulevard

Tampa, Florida 36602

1	MR. GRADY: The next item on the agenda is Agenda Item
2	C.1, rezoning 22-1221. The applicant is David Wright. The
3	request is a rezone from plan development and RSC-6 to a
4	commercial neighborhood zoning district with restrictions.
5	Chris Grandlienard will provide staff recommendation after
6	presentation by the applicant.
7	HEARING MASTER: All right. Is the applicant here?
8	Rezoning 22-1221. Do we have the applicant here or online?
9	UNIDENTIFIED SPEAKER: It looks like I have a
10	David Wright, but he's not checked in.
11	HEARING MASTER: All right. Then, Mr. Grady will
12	proceed to the next case, then we'll come back to this. Maybe
13	Mr. Wright will get him online.
14	MR. GRADY: And we can also try contacting him.
15	HEARING MASTER: Yeah.
16	HEARING MASTER: Okay. Thank you.
17	
18	
19	
20	
21	
22	
23	
24	
25	

1 MR. GRADY: We'll now go back to Agenda Item C.1, rezoning standard 22-1221. The applicant is David Wright. 2 request is a -- is a rezone from PD to RSC-6. The applicant is requesting a commercial neighborhood zoning district with restrictions. Chris Grandlienard will provide staff recommendation after a presentation by the applicant. HEARING MASTER: Thank you, Mr. Grady. All right. Applicant. 8 MR. WRIGHT: Good evening. David Wright. Address is 9 P.O. Box 273417, Tampa 33688. And I apologize, I had a mixup on 10 11 my calendar. Tonight I'm presenting a request to rezone the subject properties from residential single-family conventional 12 and planned development allowing office general commercial 13 14 restricted uses to commercial neighborhood restricted. 15 The restrictions offered are limiting uses prohibiting a drive-thru, offering enhanced screening and proposing to 16 17 locate stormwater retention to the north to provide additional buffering to the residential. All of these restrictions are 18 offered to ensure the proposed commercial neighborhood zoning is 19 compatible with the existing residential to the west, northwest 20 21 and north of the subject properties. 22 The subject properties are directly adjacent to single 23 family residential and multi-family to the north and northwest. A commercial building supply store zoned manufacturing is to the 24 east and commercial general to the west. An industrial park 25

zoned manufacturing to the south across East Martin Luther King 1 Jr. Boulevard. The subject site is located on the north side of East Dr. Martin Luther King Jr. Boulevard, which is classified as an arterial roadway and exists today as a commercial corridor. The subject site is located directly on Transit Routes 37 and 38, with a transit stop located approximately 500 feet to the west on the north side of MLK. The future land use 8 classification of the subject properties is commercial mixed use The CMU-12 future land use allows residential, commercial, 10 11 retail, commercial office uses, research corporate park uses, light industrial multi-purpose and clustered residential and/or 12 13 mixed-use projects at appropriate locations. 14 Non-residential land uses must be -- be compatible with the residents for uses through established techniques of 16 transition by restricting the location of incompatible uses. 17 Compatibility is defined as the characteristics of different 18 uses or activities or design which allow them to be located near or adjacent to each other in harmony. Compatibility does not 19 20 mean the same as, rather, it refers to the sensitivity of 21 development proposals in maintaining the character of existing 22 development. 23 The CMU-12 areas shall be urban in intensity and density of uses, with development occurring as a provision and 24

timing transportation and public facility services necessary to

25

support these intensities and densities are made available. 1 Retail commercial uses shall be clustered at arterial and collector intersections. 3 4 We respectfully disagree with the Planning Commissions Staff's finding that the request does not meet the intent of future land use element, Objective 16, Policy 16.1, 16.2, 16.3 and 16.5. For 16.1, the proposed list has been extensively 8 restricted and detailed to limit the commercial uses to a less 9 intense neighborhood scale. 16.2 and 16.3, buffering and 10 11 enhanced screening is proposed directly adjacent to the 12 residential uses to the north. Usage to the -- use to the west 13 is commercial general and medium density multi-family 14 residential. That's important. The adjacent property to the 15 west, folio 65435.0000 is zoned commercial general, allowing 16 more commercial intensity by right than the request. 17 The properties further to the west are the Mariner's 18 Cove Court Apartments and Sabal Park Apartments that are existing developments with densities of 14 units per acre and 24 19 20 units per acre and compatible with the proposed commercial 21 neighborhood restricted zoning. 22 16.5, the proposed commercial neighborhood restrictive 23 zoning is located external to the existing neighborhood and on 24 an arterial -- arterial roadway. Once again, compatibility is 25 defined as characteristics of different uses or activities for

```
design which allowed them to be located near or adjacent to each
 1
    other in harmony. Compatibility does not mean the same as,
    rather, it refers to the sensitivity of development proposals
    and maintaining the character of the existing neighborhood.
    proposed commercial neighborhoods restricted zoning maintains
    the character of the existing development when all the
    surrounding properties are included in the evaluation and the
    appropriate context. We prepared professional and thorough
 8
    zoning application and work with staff to narrow the request to
    achieve compatibility with the surrounding properties.
10
    appreciate the efforts of Development Service Staff and their
11
12
    finding of approval -- approvable. We appreciate the efforts of
    Planning Commission Staff. However, we respectfully disagree
13
14
    with their finding of consistent. We provide notice to the
15
    surrounding properties as required by the Land Development Code.
    We were not contacted by anyone seeking or objecting to this
16
             There are also no objections in the party of record
17
18
    filed for this application.
              I appreciate your review of this application and
19
20
    respectfully request your recommendation of approval.
        And I'm available for any questions.
21
22
              HEARING MASTER: All right. Thank you, Mr. Wright.
23
    And thank you for addressing the inconsistency findings and
    those specific policies. And I have to ask you this because it
24
    is the -- the applicant's burden to present evidence that --
25
```

that the request is consistent with the comprehensive plan. 1 You presented testimony on that, but I need to know what your qualifications are to present testimony on planning issues. Are you a certified planner or what are your qualifications and experience in that area, please? MR. WRIGHT: My exper -- I'm not a certified planner, 6 but I have extensive experience in planning and permitting. Going back to 2002, I was the director of development for the 8 residential apartments, national multifamily developer and we developed -- I was responsible for doing the due diligence and 10 11 then taking all the projects from the ground stage to planning and then permitting them or rezoning them, if necessary, and 12 13 taking them to the construction department. 14 In addition to that, I've been working at TST Company 15 for the past five years and now serving as president and the sole proprietor of this company. 16 17 HEARING MASTER: All right. Mr. Wright, thank you 18 very much. I appreciate that. All right. Development Services. 19 20 MR. GRANDLIENARD: Chris Grandlienard again with 21 Planning Development Services. Here to present rezoning 22 22-1221. The applicant is proposing to rezone from the existing 23 plan development and RSC-6 zoning to commercial neighborhood restricted. The approximate 0.85 acre properties comprised of 24 four parcels zoned RSC-6 residential, single-family conventional 25

```
and one parcel is zoned PD 850445 with commercial permitted use
 1
    folios 65446 and 6 -- 65448 and 65447, a single-family
    residence. And the rest of the parcels are vacant. The subject
    parcels are located at the northwest and northeast corners of
    East Martin Luther King Junior Boulevard and Watson Road.
    area consists of single-family commer -- single-family and
    multi-family residential, commercial and manufacturing.
    subject parcels are directly adjacent to single-family
 8
    residential zoned RSC-6 to the north. To the east, the parcel
    is adjacent to a commercial building supply store zoned
10
    manufacturing. To the west, the parcels are adjacent to
11
12
    commercial zoned CG and multi-family residential.
                                                       To the south,
13
    of cross State Road 574, Martin Luther King Junior Boulevard is
14
    an industrial park zone manufacturing. And the subject property
    is designated commercial mixed use 12 on the Future Land Use.
    Develop -- Development Services and the Planning Commission have
16
17
    compat -- compatibility concerns with a single-family
    residential located north of the subject site. Any potential
18
    business of a proposed commercial neighborhood restricted could
19
    impact the neighborhood with noise pollution and traffic
20
21
    congestion.
22
              The proposed zoning uses are too intense and high
23
    traffic for a property with such a close proximity to
    residential. In response to these concerns, the applicant has
24
    offered the following mitigating restrictions. Stormwater
25
```

retention shall be located on the north side of the properties 1 adjacent to the Residential-6 zoned properties. restriction shall apply to the properties located on both sides of Watson Road. Enhanced screening shall be provided in the form of a six-foot solid fence or masonry wall between commercial use and RSC-6 zoning property, in -- in addition to a 20-foot buffer with Type B screening. This restriction will apply to both sides of Watson Road. Number three, they will 8 pro -- prohibit drive-thru. Number four, the proposed commercial uses shall be restricted to electric -- electronic 10 11 repair, floor shop, locksmith, mail, packaging services. rest are in the staff report for your review. 12 13 The proposed restrictions limit intents and high 14 traffic potential uses such as drive-thru. The restrictions 15 also enhance the buffering and screening requirements by moving stormwater retention to the north and provide a six-foot solid 16 fence or masonry wall between commercial use and residential to 17 18 the north. This is in addition to Land Use Code buffering and 19 screening requirements. So based on community Mixed Use 12, Future Land Use 20 21 specification, the surrounding zoning and development pattern on 22 the proposed uses for the commercial neighborhood restricted 23 zoning district, Development Staff's (inaudible) review -- Staff finds the request approvable. I'd be glad to answer any 24 questions you may have. 25

1 HEARING MASTER: All right. Don't have any questions 2 for you. Thank thank you so much. 3 MR. GRANDLIENARD: Thank you. HEARING MASTER: Planning Commission. MS. LLANOS: Karla Llanos for the record. subject site is located within the urban serving -- the urban -urban service area and it's within the East Lake Orient Park Community Plan. 8 Now, the applicant is requesting to rezone this 9 property from single-family conventional six to commercial 10 11 neighborhood with restrictions. The subject site is located within the community mixed use 12, Future Land Use Category, 12 13 which can be considered for up to 12 dwelling units a gross 14 acre, which is equipped (inaudible) area ratio. Now this Future 15 Land Use Category is intended for urban intensity and density of uses with development occurring with -- as a provision and time 16 17 of transportation public facility services are available and 18 necessary to support these developments. Now, typical uses are not limited to residential, community sale, retail, commercial 19 20 office uses and CMU-12 does surround the subject site on all 21 There is a pocket of urban mixed use 20, which is located to the west and to the east is additional urban mixed 22 23 use 20 and public quasi public future land use categories. Now the current zoning for the property, RSC-6 and 24 25 development, the Plan Development was removed with conditions by

the Hillsborough County Board of County Commissioners on 1 March 11, 1986. The RSC-6 and PD zoning are located in north of the site. Manufacturer is located directly to the east, southeast and south. And there's a pocket of CG, which is located directly to the west. Now, Planning Commission Staff finds this request not 6 consistent with the Policy of 1.4 which is compatibility. proposed request would not allow for harmonious like activities 8 and uses adjacent to the surrounding area of the subject site. It is not consist with the policy direction. According to the 10 11 Hillsborough County Property Appraiser data, the existing land use is on the subject site are single-family and -- and a 12 13 portion is vacant. Single-family and multi-family residential 14 uses are located directly to the north and northwest. 15 combination of like commercial, like industrial uses are located to the east, southeast, south of the subject site. And there's 16 education on other like commercial uses located southwest of 17 18 the -- of the subject site. It's directly across east on MLK. 19 Now with the remaining area located west of the subject site utilizes a multi-family residential uses. 20 21 is residential in character. So you have residential to the 22 west and you have residential to the north. So this mixture of 23 residential and within the vicinity, it uses large and small lot sizes so it kind of varies. There are notable industrial again, 24 commercial and educational uses near by. The proposed rezoning 25

does not meet intent of Objective 16 in the subsequent policies. 1 Although the applicant has submitted a list of restrictions, several of the restrictive uses would still be incompatible with the single-family and multi-family residential uses around the site. The restrictive uses would not be -- would not be enough, you know, or adequate room for a buffering and it wouldn't allow for intense uses within the established neighborhood that is you know, located into the subject site. 8 The proposed rezoning would see commercial neighborhood restrictive would not allow for a gradual 10 transition between the residential land uses and current -- that 11 currently surrounds the subject site. Therefore, it is not 12 13 consistent with the goals or objectives of these policies. 14 not consistent with Goal 12 with subsequent policy of community 15 design component. It allows for uses that are way too intense 16 for an existing community. Therefore, not consistent with policy direction. Goal 17 and subsequent policy encourages 17 18 developments that improve the ambiance of the commercial development within the county. Now, this commercial 19 neighborhood with restriction would be isolated and not unified 20 21 with the surrounding uses. It is also not consistent with East 22 Lake Orien Community Plan. Although some of the users are 23 restricted, it may be beneficial to the neighborhood. you're still within the entrance of a residential neighborhood, 24 which is causes a compatibility concern. As well as due to note 25

that most likely at the time of permitting the subject site 1 would probably have to take access off of, I believe it's called Watson. Yes, Watson Street. So this is -- this main street that the residential neighborhood to the north is going to be using as well. So overall the proposed rezoning would conflict with 6 goals, objectives of the area of the East Lake Orien Park Community Plan. And it wouldn't allow for a development that 8 is, you know, consistent with the goals, objectives of the policies of the content. So therefore, Planning Commission 10 11 Staff is finding this proposal rezoning inconsistent with the coverings of (inaudible) incorporated. 12 13 HEARING MASTER: All right. Thank you, Mr. Llanos. 14 All right. Is there anyone here or online who wishes to speak 15 in support of this application? I do not hear anyone. Is there anyone here or online who wishes to speak in opposition to this 16 17 application? I do not hear anyone. All right. Back to 18 Development Services, anything further? 19 MR. GRANDLIENARD: Nothing further. 20 HEARING MASTER: All right. And applicant, anything further? 21 22 MR. WRIGHT: Just to clarify, I have -- I have been 23 qualified as an expert witness in planning in the past. I apologize, I would have submitted my CV if I knew it was 24 necessary. But I will do so in the future. So nothing further. 25

1	Thank you.
	_
2	HEARING MASTER: All right. Mr. Wright, thank you
3	very much.
4	MR. GRADY: Just
5	HEARING MASTER: Development Services.
6	MR. GRADY: Yeah. I just I just want to put put
7	on the record that existing PD that's part of this project is
8	limited to a two-way radio sales and service company. I just
9	wanted to put that on the record.
10	HEARING MASTER: All right. Thank you, Mr. Grady.
11	MR. GRADY: Nothing further.
12	HEARING MASTER: All right. That will close the
13	hearing on rezoning standard 22-1221.
14	
15	
16	
17	
18	
19	
20	
21	
22	
23	
24	
25	
ر ک	



Unincorporated Hillsborough County Rezoning			
Hearing Date: February 20, 2023 Report Prepared: February 8, 2023	Petition: RZ 22-1221 Folios: 65437.0000, 65436.0000, 65448.0000, 65446.0000, & 65447.0000 On the east and west side of Watson Street, directly north of East Dr. Martin Luther King Jr. Boulevard		
Summary Data:			
Comprehensive Plan Finding	INCONSISTENT		
Adopted Future Land Use	Community Mixed Use-12 (12 du/ga; 0.5 FAR)		
Service Area	Urban		
Community Plan	East Lake-Orient Park		
Request	Rezone from Residential, Single-Family Conventional (RSC-6) and Planned Development (PD) to Commercial, Neighborhood with Restrictions (CN-R)		
Parcel Size (Approx.)	0.84 acres +/- (36,590 square feet)		
Street Functional Classification	Watson Road – Local Road County Road 574 – Principal Arterial		
Locational Criteria	N/A		
Evacuation Zone	E		



Plan Hillsborough planhillsborough.org planner@plancom.org 813 - 272 - 5940 601 E Kennedy Blvd 18th floor Tampa, FL, 33602

Context

- The approximately 0.84 +/- acre subject site is located on the east and west sides of Watson Street, directly north of East Dr. Martin Luther King Jr. Boulevard.
- The subject site is located within the Urban Service Area and is located within the limits of the East Lake-Orient Park Community Plan.
- The subject site is located within the Community Mixed Use-12 (CMU-12) Future Land Use category, which can be considered for a maximum density of 12 dwelling units per gross acre and a maximum intensity of 0.5 FAR. The CMU-12 Future Land Use category is intended to be urban in intensity and density of uses, with development occurring as the provision and timing of transportation and public facility services necessary to support these intensities and densities are made available. Typical uses include but are not limited to residential, community scale retail commercial, office uses, research corporate park uses, light industrial multipurpose and clustered residential and/or mixed-use projects at appropriate locations. Non-residential land uses must be compatible with residential uses through established techniques of transition or by restricting the location of incompatible uses.
- CMU-12 surrounds the subject site on all sides. A pocket of Urban Mixed Use-20 (UMU-20) is located to the west. To the east are additional UMU-20 and Pubic/Quasi Public (P/QP) future land use categories.
- According to the Hillsborough County Property Appraiser data, the existing land uses on the subject site are currently single family residential and vacant. Single family and multi-family residential uses are located to the north and northwest. A combination of light commercial and light industrial uses are located to the east, southeast, and south of the subject site. Educational and light commercial uses are located southwest of the subject site across East Dr. Martin Luther King Jr. Boulevard. To the west, there is a single parcel that utilizes light commercial use. The remaining area located west of the subject site utilizes multi-family residential uses. The area is residential in character with a mixture of single-family and multi-family uses on large and small lot sizes. There are notable industrial, commercial, and educational uses located east, southeast, south, and southwest of the subject site.
- The subject site is currently zoned as Residential, Single-Family Conventional (RSC-6) and Planned Development (PD). The planned development was approved with conditions by the Hillsborough County Board of County Commissioners on March 11, 1986. RSC-6 and PD zoning are located north of the site. Manufacturing (M) is located directly east, southeast, and south. A pocket of Commercial General (CG) is located directly west. PD zoning extends west and northwest of the subject site as well.
- The applicant is requesting to rezone the subject site from Residential, Single-Family Conventional (RSC-6) and Planned Development (PD) to Commercial Neighborhood with restrictions (CN-R).

Compliance with Comprehensive Plan:

The following Goals, Objectives, and Policies apply to this rezoning request and are used as a basis for an inconsistency finding.

FUTURE LAND USE ELEMENT

Urban Service Area (USA)

Objective 1: Hillsborough County shall pro-actively direct new growth into the urban service area with the goal that at least 80% of all population growth will occur within the USA during the planning horizon of this Plan. Within the Urban Service Area, Hillsborough County will not impede agriculture. Building permit activity and other similar measures will be used to evaluate this objective.

Policy 1.4: Compatibility is defined as the characteristics of different uses or activities or design which allow them to be located near or adjacent to each other in harmony. Some elements affecting compatibility include the following: height, scale, mass and bulk of structures, pedestrian or vehicular traffic, circulation, access and parking impacts, landscaping, lighting, noise, odor and architecture. Compatibility does not mean "the same as." Rather, it refers to the sensitivity of development proposals in maintaining the character of existing development.

Relationship to Land Development Regulations

Objective 9: All existing and future land development regulations shall be made consistent with the Comprehensive Plan, and all development approvals shall be consistent with those development regulations as per the timeframe provided for within Chapter 163, Florida Statutes. Whenever feasible and consistent with Comprehensive Plan policies, land development regulations shall be designed to provide flexible, alternative solutions to problems.

Policy 9.1: Each land use plan category shall have a set of zoning districts that may be permitted within that land use plan category, and development shall not be approved for zoning that is inconsistent with the plan.

Policy 9.2: Developments must meet or exceed the requirements of all land development regulations as established and adopted by Hillsborough County, the state of Florida and the federal government unless such requirements have been previously waived by those governmental bodies.

Neighborhood/Community Development

Objective 16: Neighborhood Protection The neighborhood is a functional unit of community development. There is a need to protect existing neighborhoods and communities and those that will emerge in the future. To preserve, protect and enhance neighborhoods and communities, all new development must conform to the following policies.

Policy 16.1: Established and planned neighborhoods and communities shall be protected by restricting incompatible land uses through mechanisms such as:

- a) locational criteria for the placement of non-residential uses as identified in this Plan,
- b) limiting commercial development in residential land use categories to neighborhood scale;
- c) requiring buffer areas and screening devices between unlike land uses;

Policy 16.2: Gradual transitions of intensities between different land uses shall be provided for as new development is proposed and approved, through the use of professional site planning, buffering and screening techniques and control of specific land uses.

Policy 16.3: Development and redevelopment shall be integrated with the adjacent land uses through:

- a) the creation of like uses; or
- b) creation of complementary uses; or
- c) mitigation of adverse impacts; and
- d) transportation/pedestrian connections

Policy 16.5: Development of higher intensity non-residential land uses that are adjacent to established neighborhoods shall be restricted to collectors and arterials and to locations external to established and developing neighborhoods.

Community Design Component

4.3 COMMERCIAL CHARACTER

GOAL 9: Evaluate the creation of commercial design standards in a scale and design that complements the character of the community.

Policy 9-1.3: New commercial zoning is encouraged to locate at activity centers and commercial redevelopment areas.

5.1 COMPATIBILITY

GOAL 12: Design neighborhoods which are related to the predominant character of the surroundings.

OBJECTIVE 12-1: New developments should recognize the existing community and be designed in a way that is compatible (as defined in FLUE policy 1.4) with the established character of the surrounding neighborhood.

7.0 SITE DESIGN

7.1 DEVELOPMENT PATTERN

GOAL 17: Develop commercial areas in a manner which enhances the County's character and ambiance.

OBJECTIVE 17-1: Facilitate patterns of site development that appear purposeful and organized.

Policy 17-1.4: Affect the design of new commercial structures to provide an organized and purposeful character for the whole commercial environment.

LIVABLE COMMUNITIES ELEMENT: East Lake Orient Park

Vision – New development in our communities does not adversely impact the existing neighborhoods. Residents are actively involved in the development decision making process.

Developers meet with community representatives in advance of land use decisions. Commercial activities are compatible with and designed to serve the community.

Community Improvement – Enhance the appearance of the East Lake-Orient Park community.

Neighborhood Identity – Promote development that recognizes the needs and distinct identities of the East Lake-Orient Park neighborhoods and enhances the quality of life.

Staff Analysis of Goals, Objectives and Policies

The approximately 0.84+/- acre subject site is located on the east and west sides of Watson Street, directly north of East Dr. Martin Luther King Jr. Boulevard. The subject site is located within the Urban Service Area and is located within the limits of the East Lake – Orient Park Community Plan. The subject site's Future Land Use classification on the Future Land Use Map (FLUM) is Community Mixed Use-12 (CMU-12). The applicant is requesting to rezone the subject site from Single-Family Conventional (RSC-6) and Planned Development (PD) to Commercial Neighborhood with restrictions (CN-R).

The subject site is located in the Urban Service Area where according to Objective 1 of the Future Land Use Element (FLUE), 80 percent of the county's growth is to be directed. Objective 1 of the Future Land Use Element (FLUE) notes that Hillsborough County shall pro-actively direct new growth into the Urban Service Area (USA) with the goal that at least 80% of all population growth will occur within the USA during the planning horizon of the currently effective Comprehensive Plan. In the process of directing new growth, compatibility of uses must be considered. Policy 1.4 of the FLUE defines compatibility as the characteristics of different uses or activities or design which allow them to be located near or adjacent to each other in harmony. Compatibility does not mean "the same as." Rather, it refers to the sensitivity of development proposals in maintaining the character of existing development. The proposed request would not allow for harmonious activities and uses adjacent to the surrounding area of the subject site and is inconsistent with this policy direction.

The proposed rezoning does not meet the intent of FLUE Objective 16 and FLUE Policies 16.1, 16.2, 16.3 and 16.5. Although the applicant has submitted a list of restrictions, several of the restricted uses would still be incompatible with the single family and multi-family residential uses around the subject site. The restricted uses would not allow enough adequate room for buffering and would allow for intense uses within the established neighborhood that the subject site is located in. The proposed rezoning to CN-R would not allow for gradual transition between the residential land uses that currently surround the west and north sides of the subject site and is therefore not consistent with the goals of these objectives and policies.

Goal 9 and Policy 9-1.3 of the Community Design Component (CDC) evaluate the creation of commercial design standards. They encourage new commercial zoning to locate at activity centers and commercial redevelopment areas. The subject site is not within a commercial redevelopment area, nor would the proposed CN-R uses complement the residential character of the existing community.

Goal 12 and Objective 12-1 of the Community Design Component (CDC) encourage new developments to recognize the existing community and be designed in a way that is compatible (as defined in FLUE policy 1.4) with the established character of the surrounding neighborhood. The subject site is surrounded by extended single-family and

multi-family uses. The proposed rezoning to CN-R would allow for uses that are too intense for the existing community and is therefore not consistent with this policy direction.

Goal 17 encourages developments that improve the ambiance of commercial development in the county. Objective 17-1, and Policy 17-1.4 seek to facilitate patterns of development that are organized and purposeful. The proposed rezoning to CN-R would be isolated and not unified with the surrounding uses and would therefore not be consistent with these goals and objectives.

The East Lake-Orient Park Community Plan establishes guidance on vision, community improvement, and neighborhood identity. Although some of the restricted uses may be beneficial to the surrounding neighborhood, the request for CN-R would still allow for uses that conflict with the community plan's vision on neighborhood identity. It would allow for development that could potentially interfere with the appearance of the neighborhood and its residential uses. A rezoning to CN-R would allow for development for commercial uses that are incompatible with the neighborhoods located directly north, northwest, and west of the subject site and would therefore not be consistent with the goals of the adopted community plan.

Overall, the proposed rezoning would conflict with the goals and objectives of the Urban Service Area (USA) and the East Lake-Orient Park Community Plan and would allow for development that is inconsistent with the Goals, Objectives, and Policies of the Unincorporated Hillsborough County Comprehensive Plan.

Recommendation

Based upon the above considerations, the Planning Commission staff finds the proposed rezoning **INCONSISTENT** with the *Unincorporated Hillsborough County Comprehensive Plan*.

PEC PLANNED ENVIRONMENTAL COMMUNITY-1/2 (.25 FAR) WIMAUMA VILLAGE RESIDENTIAL-2 (.25 FAR) County Boundary WITHDRAWN CONTINUED PENDING DENIED 570 Ellen Ave Bryan Rd 15 N Falkenburg Rd St Wedane Dr Ellicott Reeves Rd Marken Drumman Marken Ш छ Pine Lawn Ave Carl Valda Ln May Linda Pl Roxbury. Dr Polak Dr Iq sbniJ Queen Palmi Dr Princess Palm'Ave C Sunseto Zikinson Way Peach Palm Ave Paradise Dr R Mariners Cove Ct Dung Michael Ln ら ら Victoria Ln Cherry Palm Dr. Six Mile Creek Ashley, Oaks, Oaks Sabal Park Dr E Broadway Ave Riga Blvd Eden Dr S Grove PI Lee Ellis Ct King Palm Dr Sabalridge =Coconut Palm Of Sabal Industrial Blvd Courson Dr Sugar Palm Dr E Dr. Martin Luther King EOak Fair Blvd Elm Fair Blvd Radio Ln 14 4172

HILLSBOROUGH COUNTY **FUTURE LAND USE**

RZ 22-1221

ampa Service Jrban Service

wam.NATURAL.LULC_Wet_Poly

AGRICULTURAL ESTATE-1/2.5 (.25 FAR)

RESIDENTIAL-1 (.25 FAR) RESIDENTIAL-2 (.25 FAR)

RESIDENTIAL PLANNED-2 (.35 FAR)

RESIDENTIAL-4 (.25 FAR)

RESIDENTIAL-6 (.25 FAR)

RESIDENTIAL-9 (.35 FAR)

RESIDENTIAL-35 (1.0 FAR)

NEIGHBORHOOD MIXED USE-4 (3) (.35 FAR)

COMMUNITY MIXED USE-12 (.50 FAR) SUBURBAN MIXED USE-6 (.35 FAR) URBAN MIXED USE-20 (1.0 FAR)

REGIONAL MIXED USE-35 (2:0 FAR)

RESEARCH CORPORATE PARK (1.0 FAR)

LIGHT INDUSTRIAL PLANNED (.50 FAR)

HEAVY INDUSTRIAL (.50 FAR) LIGHT INDUSTRIAL (:50 FAR) PUBLIC/QUASI-PUBLIC

CITRUS PARK VILLAGE

Map Printed from Rezoning System: 8/8/2022

Author: Beverly F. Daniels

File: G:\RezoningSystem\Map



AGENCY COMMENTS

AGENCY REVIEW COMMENT SHEET

REVIE	WER: Alex Steady, Senior Planner [ING AREA/SECTOR: East Lake Orient Park/ Northeast]	AGENCY/DEPT: Transportation PETITION NO.: STD 22-1221
	This agency has no comments.	
X	This agency has no objection.	
	This agency objects for the reasons set forth below.	

REPORT SUMMARY AND CONCLUSIONS

- The proposed rezoning would result in an increase of trips potentially generated by development of the subject site by 2,379 average daily trips, 172 trips in the a.m. peak hour, and 193 trips in the p.m. peak hour.
- As this is a Euclidean zoning request, access will be reviewed at the time of plat/site/construction plan review for consistency with applicable rules and regulations within the Hillsborough County Land Development Code and Transportation Technical Manual.
- Transportation Review Section staff has no objection to the proposed rezoning.

PROJECT SUMMARY AND ANALYSIS

The applicant is requesting to rezone five parcels totaling \pm 0.84 acres from Residential – Single Family Conventional – 9 (RSC-6) and Planned Development (PD) to Commercial Neighborhood - Restricted (CN-R). The site is located on the north side of the intersection of Watson Road and Martin Luther King Blvd. The Future Land Use designation of the site is Community Mixed Use – 12 (CMU-12).

Trip Generation Analysis

In accordance with the Development Review Procedures Manual (DRPM), no transportation analysis was required to process the proposed rezoning. Staff has prepared a comparison of the trips potentially generated under the existing and proposed zoning designations, utilizing a generalized worst-case scenario. Data presented below is based on the Institute of Transportation Engineer's <u>Trip Generation Manual</u>, 10th Edition.

Approved Zoning:

Zoning, Land Use/Size	24 Hour Two-	Total Peak Hour Trips	
_	Way Volume	AM	PM
RSC-6, 4 Single Family Dwelling Units (ITE Code 210)	38	3	4
PD, 747 sf Specialty Trade Contractor (ITE Code 180)	7	1	1
Total Trips	45	4	5

Proposed Zoning:

Zoning, Land Use/Size	24 Hour Two-	Total Peak Hour Trips	
-	Way Volume	AM	PM
CN, 7,000 sf Fast-Food Restaurant without Drive-			
Through Window	2,424	176	198
(ITE Code 933)			

Trip Generation Difference:

Zoning, Land Use/Size	24 Hour Two- Way Volume	Total Peak Hour Trips	
		AM	PM
Difference	+2,379	+172	+193

TRANSPORTATION INFRASTRUCTURE SERVING THE SITE

The subject site has frontage on Martin Luther King Blvd and Watson Road. Martin Luther King Blvd is a 6-lane, undivided, Florida Department of Transportation (FDOT) maintained, Principal Arterial roadway with +/- 12-foot travel lanes. Martin Luther King Blvd has bike lanes and sidewalks on both side of the roadway within the vicinity of the project. Watson Road is Hillsborough County maintained, substandard, local roadway with +/- 15 feet wide pavement. Watson Road does not have sidewalk, bike lanes or curb and cutter on either side of the road within the vicinity of the project.

SITE ACCESS

It is anticipated that the site will have access to Watson Road. During the site review process, any access from the subject site to Shady Acres Road shall be closed, as it is a private residential roadway. As this is a Euclidean zoning request, access will be reviewed at the time of plat/site/construction plan review for consistency with applicable rules and regulations within the Hillsborough County Land Development Code and Transportation Technical Manual.

ROADWAY LEVEL OF SERVICE

Level of Service (LOS) information is reported below. Watson Road is not a regulated road and was not included in the Level of service report.

FDOT Generalized Level of Service					
Roadway	From	LOS Standard	Peak Hr Directional LOS		
M L KING BLVD	I-75	HIGHVIEW RD	D	С	

Source: 2020 Hillsborough County Level of Service (LOS) Report

Transportation Comment Sheet

3.0 TRANSPORTATION SUMMARY (FULL TRANSPORTATION REPORT IN SECTION 9 OF STAFF REPORT)

Adjoining Roadways (check if applicable)						
Road Name	Classification	Current Conditions	Select Future Improvements			
		3 Lanes	☐ Corridor Preservation Plan			
Watson Road	County Local - Urban	2 Lanes ⊠Substandard Road	☐ Site Access Improvements			
watson Noau		Sufficient ROW Width	☐ Substandard Road Improvements			
			☐ Other			
		Clanca	☐ Corridor Preservation Plan			
Martin Luther King	FDOT Principal Arterial - Urban	6 Lanes □Substandard Road □Sufficient ROW Width	☐ Site Access Improvements			
Blvd			☐ Substandard Road Improvements			
			☐ Other			
	•	·	•			

Project Trip Generation □Not applicable for this request					
Average Annual Daily Trips A.M. Peak Hour Trips P.M. Peak Hour Trips					
Existing	45	4	5		
Proposed	2,424	176	198		
Difference (+/-)	+2,379	+172	+193		

^{*}Trips reported are based on net new external trips unless otherwise noted.

Connectivity and Cross Access ⊠Not applicable for this request						
Project Boundary	Primary Access	Additional Connectivity/Access	Cross Access	Finding		
North		Choose an item.	Choose an item.	Choose an item.		
South		Choose an item.	Choose an item.	Choose an item.		
East		Choose an item.	Choose an item.	Choose an item.		
West		Choose an item.	Choose an item.	Choose an item.		
Notes:						

Design Exception/Administrative Variance ⊠Not applicable for this request				
Road Name/Nature of Request Type Finding				
	Choose an item.	Choose an item.		
	Choose an item.	Choose an item.		
Notes:				

4.0 Additional Site Information & Agency Comments Summary					
Transportation	Objections	Conditions Requested	Additional Information/Comments		
□ Design Exception/Adm. Variance Requested□ Off-Site Improvements Provided☑ N/A	☐ Yes ☐N/A ☑ No	☐ Yes ⊠N/A ☐ No			



RON DESANTIS GOVERNOR 11201 North McKinley Drive Tampa, FL 33612 JARED W. PERDUE, P.E. SECRETARY

MEMORANDUM

DATE: August 3, 2022

TO: Rosalina Timoteo, Hillsborough County

FROM: Lindsey Mineer, FDOT

COPIES: Daniel Santos, FDOT

Mecale' Roth, FDOT

Richard Perez, Hillsborough County David Wright, TSP Companies, Inc.

SUBJECT: RZ-STD 22-1221, 9326 E Dr Martin Luther King Jr Blvd

This project is on a state road, SR 574, E MLK Jr Blvd.

It is recommended that the applicant meet with FDOT before zoning approval. Preapplication meetings may be made through Ms. Mecale' Roth at the District Seven Tampa Operations offices of the Florida Department of Transportation.

Contact info:
Mecale' Roth

Mecale.Roth@dot.state.fl.us
813-612-3237

Thank you for the opportunity to comment.

END OF MEMO

COMMISSION

Mariella Smith CHAIR
Pat Kemp VICE-CHAIR
Harry Cohen
Ken Hagan
Gwendolyn "Gwen" W. Myers
Kimberly Overman
Stacy White



DIRECTORS

Janet D. Lorton EXECUTIVE DIRECTOR
Elaine S. DeLeeuw ADMIN DIVISION
Sam Elrabi, P.E. WATER DIVISION
Rick Muratti, Esq. LEGAL DEPT
Reginald Sanford, MPH AIR DIVISION
Steffanie L. Wickham WASTE DIVISION
Sterlin Woodard, P.E. WETLANDS DIVISION

AGENCY COMMENT SHEET

REZON	NING
HEARING DATE: October 19, 2022	COMMENT DATE: August 25, 2022
PETITION NO.: 22-1221	PROPERTY ADDRESSES: 9404 and 9326 East Dr.
EPC REVIEWER: Kelly M. Holland	Martin Luther King Jr. Boulevard and 4001, 4005 and 4006 Watson Road, Tampa
CONTACT INFORMATION: (813) 627-2600 X 1222	FOLIO #s: 0654360000, 0654370000, 0654460000, 0654470000 and 0654480000
EMAIL: hollandk@epchc.org	STR: 06-29S-20E

REQUESTED ZONING: Rezone from Single Family Conventional 6 units/acre (RSC-6) to Commercial - General (CG).

FINDINGS	
WETLANDS PRESENT	NO
SITE INSPECTION DATE	August 25, 2022
WETLAND LINE VALIDITY	NA
WETLANDS VERIFICATION (AERIAL PHOTO,	NA
SOILS SURVEY, EPC FILES)	

INFORMATIONAL COMMENTS:

Wetlands Division staff of the Environmental Protection Commission of Hillsborough County (EPC) inspected the above referenced site in order to determine the extent of any wetlands and other surface waters pursuant to Chapter 1-11, Rules of the EPC. This determination was performed using the methodology described within Chapter 62-340, Florida Administrative Code, and adopted into Chapter 1-11. The site inspection revealed that no wetlands or other surface waters exist within the above referenced parcel.

Please be advised this wetland determination is informal and non-binding. A formal wetland delineation may be applied for by submitting a "WDR30 - Delineation Request Application". Once approved, the formal wetland delineation would be binding for five years.

ec: <u>david@tspco.net</u> john@bcicomm.com REZ ##-###
[DATE]
Page 2 of 2

AGENCY REVIEW COMMENT SHEET

TO:	TO: ZONING TECHNICIAN, Planning Growth Management DATE: <u>25 Aug. 2022</u>				
REV	REVIEWER: Bernard W. Kaiser, Conservation and Environmental Lands Management				
APP	LICANT: David Wright	PETITION	NO: RZ-ST	D 22-1221	
LOC	ATION: Not listed				
	IO NO: 65436.0000, 65437.0000, 65446.0000,	SEC:	_ TWN:	RNG:	
0343	7.0000, 65448.0000				
\boxtimes	This agency has no comments.				
	This agency has no objection.				
	·····o agecy ····ac ····c ezjectio				
	This agency has no objection, subject to listed of	r attached o	conditions.		
	This agency objects, based on the listed or attac	ched conditi	ons.		
	4ENTO				
COM	MENTS:				

WATER RESOURCE SERVICES REZONING REVIEW COMMENT SHEET: WATER & WASTEWATER

PETIT	ION NO.:	STD22-1221	REVIEWED BY:	Randy Rochelle	DATE: 9/8/2022
FOLIC	NO.: <u>6</u>	<u>55436.0000, 65</u>	437.0000, 65446.00	00, 65447.0000 & 654	148.0000
			WATER		
				Water Service Area. lity of water service.	The applicant should
	site)	additional and/o	. This will be tl	ne likely point-of-conn f-connection determin	ection, however there ed at the time of the
	the County to be com	y's water syster pleted by the	m. The improvement	ts include	prior to connection to and will need Iding permits that will
			WASTEWAT	ER	
				Wastewater Service Aavailability of wastewa	
	90 feet Right-of-W connection	from the site) lay of E. Mar n, however the	and is located we tin Luther King Bo ere could be additi	est of the subject pro ulevard . This will b onal and/or different	e), (approximately perty within the north e the likely point-of-points-of-connection not a reservation of
	connection and will no	n to the County eed to be comp	r's wastewater syste	em. The improvement prior to issuance o	completed prior to s include

COMMENTS: <u>The subject rezoning includes parcels that are within the Urban Service Area and would require connection to the County's potable wastewater system .</u>

VERBATIM TRANSCRIPT

HILLSI	3OR(OUGH	COT	JNTY,	FLORII	DΑ
BOARD	OF	COUN	1TY	COMM	ISSIONE	ERS

IN RE:

ZONE HEARING MASTER

HEARINGS

)

ZONING HEARING MASTER HEARING
TRANSCRIPT OF TESTIMONY AND PROCEEDINGS

BEFORE: PAMELA JO HATLEY

Land Use Hearing Master

DATE: Monday, February 20, 2023

TIME: Commencing at 6:00 p.m.

Concluding at 8:11 p.m.

LOCATION: Hillsborough County Planning

Commission Board Room-2nd Floor

601 East Kennedy Boulevard

Tampa, Florida 36602

Reported via Cisco Webex Videoconference by: Samantha Kozlowski, CER

1	MR. GRADY: The next item on the agenda is Agenda Item
2	C.1, rezoning 22-1221. The applicant is David Wright. The
3	request is a rezone from plan development and RSC-6 to a
4	commercial neighborhood zoning district with restrictions.
5	Chris Grandlienard will provide staff recommendation after
6	presentation by the applicant.
7	HEARING MASTER: All right. Is the applicant here?
8	Rezoning 22-1221. Do we have the applicant here or online?
9	UNIDENTIFIED SPEAKER: It looks like I have a
10	David Wright, but he's not checked in.
11	HEARING MASTER: All right. Then, Mr. Grady will
12	proceed to the next case, then we'll come back to this. Maybe
13	Mr. Wright will get him online.
14	MR. GRADY: And we can also try contacting him.
15	HEARING MASTER: Yeah.
16	HEARING MASTER: Okay. Thank you.
17	
18	
19	
20	
21	
22	
23	
24	
25	

1 MR. GRADY: We'll now go back to Agenda Item C.1, rezoning standard 22-1221. The applicant is David Wright. 2 request is a -- is a rezone from PD to RSC-6. The applicant is requesting a commercial neighborhood zoning district with restrictions. Chris Grandlienard will provide staff recommendation after a presentation by the applicant. HEARING MASTER: Thank you, Mr. Grady. All right. Applicant. 8 MR. WRIGHT: Good evening. David Wright. Address is 9 P.O. Box 273417, Tampa 33688. And I apologize, I had a mixup on 10 11 my calendar. Tonight I'm presenting a request to rezone the subject properties from residential single-family conventional 12 and planned development allowing office general commercial 13 14 restricted uses to commercial neighborhood restricted. 15 The restrictions offered are limiting uses prohibiting a drive-thru, offering enhanced screening and proposing to 16 locate stormwater retention to the north to provide additional 17 buffering to the residential. All of these restrictions are 18 offered to ensure the proposed commercial neighborhood zoning is 19 compatible with the existing residential to the west, northwest 20 21 and north of the subject properties. 22 The subject properties are directly adjacent to single 23 family residential and multi-family to the north and northwest. A commercial building supply store zoned manufacturing is to the 24 east and commercial general to the west. An industrial park 25

zoned manufacturing to the south across East Martin Luther King 1 Jr. Boulevard. The subject site is located on the north side of East Dr. Martin Luther King Jr. Boulevard, which is classified as an arterial roadway and exists today as a commercial corridor. The subject site is located directly on Transit Routes 6 37 and 38, with a transit stop located approximately 500 feet to the west on the north side of MLK. The future land use classification of the subject properties is commercial mixed use The CMU-12 future land use allows residential, commercial, 10 11 retail, commercial office uses, research corporate park uses, light industrial multi-purpose and clustered residential and/or 12 13 mixed-use projects at appropriate locations. 14 Non-residential land uses must be -- be compatible with the residents for uses through established techniques of 16 transition by restricting the location of incompatible uses. 17 Compatibility is defined as the characteristics of different 18 uses or activities or design which allow them to be located near 19 or adjacent to each other in harmony. Compatibility does not 20 mean the same as, rather, it refers to the sensitivity of 21 development proposals in maintaining the character of existing 22 development. 23 The CMU-12 areas shall be urban in intensity and density of uses, with development occurring as a provision and 24

timing transportation and public facility services necessary to

25

support these intensities and densities are made available. 1 Retail commercial uses shall be clustered at arterial and collector intersections. 3 4 We respectfully disagree with the Planning Commissions Staff's finding that the request does not meet the intent of future land use element, Objective 16, Policy 16.1, 16.2, 16.3 and 16.5. For 16.1, the proposed list has been extensively 8 restricted and detailed to limit the commercial uses to a less 9 intense neighborhood scale. 16.2 and 16.3, buffering and 10 11 enhanced screening is proposed directly adjacent to the 12 residential uses to the north. Usage to the -- use to the west 13 is commercial general and medium density multi-family 14 residential. That's important. The adjacent property to the 15 west, folio 65435.0000 is zoned commercial general, allowing 16 more commercial intensity by right than the request. 17 The properties further to the west are the Mariner's 18 Cove Court Apartments and Sabal Park Apartments that are existing developments with densities of 14 units per acre and 24 19 20 units per acre and compatible with the proposed commercial 21 neighborhood restricted zoning. 22 16.5, the proposed commercial neighborhood restrictive 23 zoning is located external to the existing neighborhood and on 24 an arterial -- arterial roadway. Once again, compatibility is 25 defined as characteristics of different uses or activities for

```
design which allowed them to be located near or adjacent to each
 1
    other in harmony. Compatibility does not mean the same as,
    rather, it refers to the sensitivity of development proposals
    and maintaining the character of the existing neighborhood.
    proposed commercial neighborhoods restricted zoning maintains
    the character of the existing development when all the
    surrounding properties are included in the evaluation and the
 8
    appropriate context. We prepared professional and thorough
    zoning application and work with staff to narrow the request to
    achieve compatibility with the surrounding properties.
10
    appreciate the efforts of Development Service Staff and their
11
12
    finding of approval -- approvable. We appreciate the efforts of
13
    Planning Commission Staff. However, we respectfully disagree
14
    with their finding of consistent. We provide notice to the
15
    surrounding properties as required by the Land Development Code.
    We were not contacted by anyone seeking or objecting to this
16
             There are also no objections in the party of record
17
18
    filed for this application.
19
              I appreciate your review of this application and
20
    respectfully request your recommendation of approval.
21
        And I'm available for any questions.
22
              HEARING MASTER: All right. Thank you, Mr. Wright.
23
    And thank you for addressing the inconsistency findings and
    those specific policies. And I have to ask you this because it
24
    is the -- the applicant's burden to present evidence that --
25
```

that the request is consistent with the comprehensive plan. 1 You presented testimony on that, but I need to know what your qualifications are to present testimony on planning issues. Are you a certified planner or what are your qualifications and experience in that area, please? MR. WRIGHT: My exper -- I'm not a certified planner, 6 but I have extensive experience in planning and permitting. Going back to 2002, I was the director of development for the 8 residential apartments, national multifamily developer and we developed -- I was responsible for doing the due diligence and 10 11 then taking all the projects from the ground stage to planning and then permitting them or rezoning them, if necessary, and 12 13 taking them to the construction department. 14 In addition to that, I've been working at TST Company 15 for the past five years and now serving as president and the sole proprietor of this company. 16 17 HEARING MASTER: All right. Mr. Wright, thank you 18 very much. I appreciate that. All right. Development Services. 19 20 MR. GRANDLIENARD: Chris Grandlienard again with 21 Planning Development Services. Here to present rezoning 22-1221. 22 The applicant is proposing to rezone from the existing 23 plan development and RSC-6 zoning to commercial neighborhood restricted. The approximate 0.85 acre properties comprised of 24 four parcels zoned RSC-6 residential, single-family conventional 25

```
and one parcel is zoned PD 850445 with commercial permitted use
 1
    folios 65446 and 6 -- 65448 and 65447, a single-family
    residence. And the rest of the parcels are vacant. The subject
    parcels are located at the northwest and northeast corners of
    East Martin Luther King Junior Boulevard and Watson Road.
    area consists of single-family commer -- single-family and
    multi-family residential, commercial and manufacturing.
    subject parcels are directly adjacent to single-family
 8
    residential zoned RSC-6 to the north. To the east, the parcel
    is adjacent to a commercial building supply store zoned
10
11
    manufacturing. To the west, the parcels are adjacent to
12
    commercial zoned CG and multi-family residential.
                                                       To the south,
13
    of cross State Road 574, Martin Luther King Junior Boulevard is
14
    an industrial park zone manufacturing. And the subject property
    is designated commercial mixed use 12 on the Future Land Use.
    Develop -- Development Services and the Planning Commission have
16
17
    compat -- compatibility concerns with a single-family
18
    residential located north of the subject site. Any potential
    business of a proposed commercial neighborhood restricted could
19
20
    impact the neighborhood with noise pollution and traffic
21
    congestion.
22
              The proposed zoning uses are too intense and high
23
    traffic for a property with such a close proximity to
    residential. In response to these concerns, the applicant has
24
    offered the following mitigating restrictions. Stormwater
25
```

retention shall be located on the north side of the properties 1 adjacent to the Residential-6 zoned properties. restriction shall apply to the properties located on both sides of Watson Road. Enhanced screening shall be provided in the form of a six-foot solid fence or masonry wall between commercial use and RSC-6 zoning property, in -- in addition to a 20-foot buffer with Type B screening. This restriction will 8 apply to both sides of Watson Road. Number three, they will pro -- prohibit drive-thru. Number four, the proposed commercial uses shall be restricted to electric -- electronic 10 11 repair, floor shop, locksmith, mail, packaging services. rest are in the staff report for your review. 12 13 The proposed restrictions limit intents and high 14 traffic potential uses such as drive-thru. The restrictions 15 also enhance the buffering and screening requirements by moving stormwater retention to the north and provide a six-foot solid 16 17 fence or masonry wall between commercial use and residential to 18 the north. This is in addition to Land Use Code buffering and 19 screening requirements. So based on community Mixed Use 12, Future Land Use 20 21 specification, the surrounding zoning and development pattern on 22 the proposed uses for the commercial neighborhood restricted 23 zoning district, Development Staff's (inaudible) review -- Staff finds the request approvable. I'd be glad to answer any 24 questions you may have. 25

1 HEARING MASTER: All right. Don't have any questions 2 for you. Thank thank you so much. 3 MR. GRANDLIENARD: Thank you. HEARING MASTER: Planning Commission. MS. LLANOS: Karla Llanos for the record. So the 0.84 subject site is located within the urban serving -- the urban -urban service area and it's within the East Lake Orient Park Community Plan. 8 Now, the applicant is requesting to rezone this 9 property from single-family conventional six to commercial 10 11 neighborhood with restrictions. The subject site is located 12 within the community mixed use 12, Future Land Use Category, 13 which can be considered for up to 12 dwelling units a gross 14 acre, which is equipped (inaudible) area ratio. Now this Future 15 Land Use Category is intended for urban intensity and density of uses with development occurring with -- as a provision and time 16 17 of transportation public facility services are available and 18 necessary to support these developments. Now, typical uses are not limited to residential, community sale, retail, commercial 19 20 office uses and CMU-12 does surround the subject site on all 21 There is a pocket of urban mixed use 20, which is located to the west and to the east is additional urban mixed 22 23 use 20 and public quasi public future land use categories. Now the current zoning for the property, RSC-6 and 2.4 25 development, the Plan Development was removed with conditions by

the Hillsborough County Board of County Commissioners on 1 March 11, 1986. The RSC-6 and PD zoning are located in north of the site. Manufacturer is located directly to the east, southeast and south. And there's a pocket of CG, which is located directly to the west. Now, Planning Commission Staff finds this request not 6 consistent with the Policy of 1.4 which is compatibility. proposed request would not allow for harmonious like activities 8 and uses adjacent to the surrounding area of the subject site. It is not consist with the policy direction. According to the 10 11 Hillsborough County Property Appraiser data, the existing land use is on the subject site are single-family and -- and a 12 13 portion is vacant. Single-family and multi-family residential 14 uses are located directly to the north and northwest. 15 combination of like commercial, like industrial uses are located to the east, southeast, south of the subject site. And there's 16 17 education on other like commercial uses located southwest of 18 the -- of the subject site. It's directly across east on MLK. 19 Now with the remaining area located west of the 20 subject site utilizes a multi-family residential uses. 21 is residential in character. So you have residential to the 22 west and you have residential to the north. So this mixture of 23 residential and within the vicinity, it uses large and small lot sizes so it kind of varies. There are notable industrial again, 24 commercial and educational uses near by. The proposed rezoning 25

does not meet intent of Objective 16 in the subsequent policies. 1 Although the applicant has submitted a list of restrictions, several of the restrictive uses would still be incompatible with the single-family and multi-family residential uses around the site. The restrictive uses would not be -- would not be enough, you know, or adequate room for a buffering and it wouldn't allow for intense uses within the established neighborhood that is you know, located into the subject site. 8 The proposed rezoning would see commercial 9 neighborhood restrictive would not allow for a gradual 10 transition between the residential land uses and current -- that 11 currently surrounds the subject site. Therefore, it is not 12 13 consistent with the goals or objectives of these policies. 14 not consistent with Goal 12 with subsequent policy of community 15 design component. It allows for uses that are way too intense 16 for an existing community. Therefore, not consistent with policy direction. Goal 17 and subsequent policy encourages 17 18 developments that improve the ambiance of the commercial 19 development within the county. Now, this commercial neighborhood with restriction would be isolated and not unified 20 21 with the surrounding uses. It is also not consistent with East 22 Lake Orien Community Plan. Although some of the users are 23 restricted, it may be beneficial to the neighborhood. you're still within the entrance of a residential neighborhood, 24 which is causes a compatibility concern. As well as due to note 25

that most likely at the time of permitting the subject site 1 would probably have to take access off of, I believe it's called Yes, Watson Street. So this is -- this main street that the residential neighborhood to the north is going to be using as well. So overall the proposed rezoning would conflict with 6 goals, objectives of the area of the East Lake Orien Park Community Plan. And it wouldn't allow for a development that 8 is, you know, consistent with the goals, objectives of the policies of the content. So therefore, Planning Commission 10 11 Staff is finding this proposal rezoning inconsistent with the coverings of (inaudible) incorporated. 12 13 HEARING MASTER: All right. Thank you, Mr. Llanos. 14 All right. Is there anyone here or online who wishes to speak 15 in support of this application? I do not hear anyone. Is there anyone here or online who wishes to speak in opposition to this 16 17 application? I do not hear anyone. All right. Back to Development Services, anything further? 18 19 MR. GRANDLIENARD: Nothing further. HEARING MASTER: All right. And applicant, anything 20 further? 21 22 MR. WRIGHT: Just to clarify, I have -- I have been 23 qualified as an expert witness in planning in the past. I apologize, I would have submitted my CV if I knew it was 24 necessary. But I will do so in the future. So nothing further. 25

1	Thank you.
2	HEARING MASTER: All right. Mr. Wright, thank you
3	very much.
4	MR. GRADY: Just just
5	HEARING MASTER: Development Services.
6	MR. GRADY: Yeah. I just I just want to put put
7	on the record that existing PD that's part of this project is
8	limited to a two-way radio sales and service company. I just
9	wanted to put that on the record.
10	HEARING MASTER: All right. Thank you, Mr. Grady.
11	MR. GRADY: Nothing further.
12	HEARING MASTER: All right. That will close the
13	hearing on rezoning standard 22-1221.
14	
15	
16	
17	
18	
19	
20	
21	
22	
23	
24	
25	

Zoning Hearing Master Hearing January 17, 2023

	<u> </u>
	ROUGH COUNTY, FLORIDA COUNTY COMMISSIONERS
IN RE: ZONE HEARING MASTER HEARINGS)))))))
	EARING MASTER HEARING TESTIMONY AND PROCEEDINGS
	SUSAN FINCH Land Use Hearing Master
DATE: I	Tuesday, January 17, 2023
	Commencing at 6:04 p.m. Concluding at 11:35 p.m.
_	sco Webex Videoconference by: DeMarsh, CER No. 1654

Zoning Hearing Master Hearing January 17, 2023

out of order to be heard and is being continued to the 1 February 20 2023 Zoning Hearing Master Hearing. 2 Item A.10, RZ-PD 22-1107. This application's being 3 withdrawn from the Zoning Hearing Master process. 5 Item A.11, major mod application 22-1116. This application is out of order to be heard and is being continued to the February 20, 2023 Zoning Hearing Master Hearing. Item A.12, major mod application 22-1126. This 8 application's being continued by the applicant to the 9 February 20, 2023 Zoning Hearing Master Hearing. 10 Item A.13, Rezoning Standard 22-1221. This 11 application's out of order to be heard and is being continued to 12 13 the February 20, 2023 Zoning Hearing Master Hearing. 14 Item A.14, major mod application 22-1236. This 15 application's being continued by the applicant to the 16 February 20, 2023 Zoning Hearing Master Hearing. 17 Item A.15, major mod application 22-1239. 18 application is out of order to be heard and is being continued 19 to the February 20, 2023 Zoning Hearing Master Hearing. 20 Item A.16, Rezoning PD 22-1257. This application is 21 out of order to be heard and has been continued to the 22 February 20, 2023 Zoning Hearing Master Hearing. 23 Item A.17, Rezoning PD 22-1330. This application is out of order to be heard and has been continued to the 24 February 20, 2023 Zoning Hearing Master Hearing. 25

Zoning Master Hearing December 12, 2022

ресе	ember 12, 2022
	ROUGH COUNTY, FLORIDA COUNTY COMMISSIONERS
IN RE: ZONE HEARING MASTER HEARINGS))))))))
	IG MASTER HEARING TESTIMONY AND PROCEEDINGS
	PAMELA JO HATLEY Land Use Hearing Master
DATE: M	Monday, December 12, 2022
	Commencing at 6:04 p.m. Concluding at 9:15 p.m.
_	sco Webex Videoconference by: Parent, CER No. 1255

Zoning Master Hearing December 12, 2022

application is out of order to be heard and is being continued 1 to the January 17, 2023 Zoning Hearing Master Hearing. 2 Item A.17, Major Mod application 22-1126. 3 application is -- is being continued by the applicant to the January 17, 2023 Zoning Hearing Master Hearing. Item A.18, Rezoning Standard 22-1221. This 7 application is out of order to be heard and is being continued to the January 17, 2023 Zoning Hearing Master Hearing. Item A.19, Rezoning PD 22-1226. This application is 9 being continued by the applicant to the January 17, 2023 Zoning 10 11 Hearing Master Hearing. Item A.20, Major Mod application 22-1228. 12 This application is out of order to be heard and is being continued 13 14 to the January 17, 2023 Zone Hearing Master Hearing. 15 Item A.21, Rezoning PD 22-1229. This application is out of order to be heard and is being continued to the 16 17 January 17, 2023 Zoning Hearing Master Hearing. 18 Item A.22, Major Mod application 22-1236. This application to be continued by the applicant to the 19 20 January 17, 2023 Zoning Hearing Master Hearing. 21 Item A.23 Major Mod application 22-1239. This application is out of -- is out of order to be heard and is 22 23 being continued to the January 17, 2023 Zoning Hearing Master Hearing. 24 Item A.24, Rezoning PD 22-1257. This application is 25

	•
	COUNTY, FLORIDA Y COMMISSIONERS
IN RE: LAND USE HEARING OFFICER HEARINGS)))))))
LAND USE HEARING TRANSCRIPT OF TESTI	OFFICER HEARING MONY AND PROCEEDINGS
BEFORE:	PAMELA JO HATLEY Land Use Hearing Master
DATE:	Monday, October 17, 2022
TIME:	Commencing at 6:00 p.m. Concluding at 9:10 p.m.
PLACE:	Robert W. Saunders, Sr. Public Library Ada T. Payne Community Room 1505 N. Nebraska Avenue Tampa, Florida 33602
Reported via Zoom	Videoconference by:
Julie Desmond, U.S. Lega	Court Reporter 1 Support

Item A.21, Rezoning Standard 22-1217. This 1 application is being withdrawn from the Zoning 2 3 Hearing Master process. Item A.22, Rezoning Standard 22-1221. 5 application not awarded. The hearing is being continued to the December 12, 2022, Zoning Hearing 6 Master Hearing. Item A.23, Major Mod Application 22-1116. 8 9 This application is being continued by the 10 applicant to the November 14, 2022, Zoning Hearing 11 Master Hearing. Item A.24, Major Mod Application 22-1120. 12 13 This application is being continued by the 14 applicant to the November 14, 2022, Zoning Hearing 15 Master Hearing. 16 Item A.25, Major Mod Application 22-1126. 17 This application is being continued by the 18 applicant to the December 12, 2022, Zoning Hearing 19 Master Hearing. 20 Item A.26, Rezoning PD 22-1195. This 21 application is being continued by the applicant to 22 the November 14, 2022, Zoning Hearing Master 23 Hearing. 24 Item A.27, Rezoning PD 22-1204. This 25 application is being continued by the applicant to

HILLSBOROUGH COUNTY, FLORIDA BOARD OF COUNTY COMMISSIONERS

	>
IN RE:)
ZONE HEARING HEARINGS	MASTER)
	>

ZONING HEARING MASTER HEARING
TRANSCRIPT OF TESTIMONY AND PROCEEDINGS

BEFORE:

PAMELA JO HATLEY

Land Use Hearing Master

DATE:

Monday, September 19, 2022

TIME:

Commencing at 6:00 p.m.

Concluding at 8:34 p.m.

PLACE:

Robert W. Saunders, Sr. Public

Library

Ada T. Payne Community Room

1505 N. Nebraska Avenue Tampa, Florida 33602

Reported via Cisco Webex Videoconference by:

Christina M. Walsh, RPR
Executive Reporting Service
Ulmerton Business Center
13555 Automobile Blvd., Suite 130
Clearwater, FL 33762
(800) 337-7740

Executive Reporting Service

	Page 17
1	application is being continued by the applicant to
2	the October 17, 2022, Zoning Hearing Master
3	Hearing.
4	Item A-30, Rezoning-Standard 22-1217. This
5	application is being continued by the applicant to
6	the October 17, 2022, Zoning Hearing Master
7	Hearing.
8	Item A-31, Rezoning-Standard 22-1221. This
9	application is out of order to be heard and is
10	being continued to the October 17, 2022, Zoning
11	Hearing Master Hearing.
12	And, finally, item A-32, Major Mod
13	Application 22-1301. This application is being
14	continued by the applicant to the October 17, 2022,
15	Zoning Hearing Master Hearing.
16	That concludes all withdrawals and
17	continuances.
18	HEARING MASTER HATLEY: Thank you,
19	Mr. Grady.
20	All right. I'm going to read into the record
21	the meeting procedures for this evening before we
22	move forward. First of all, the agenda consists of
23	items that require a public before by a Hearing
24	Master before going on to the Board of County
25	Commissioners for a final decision.

EXHIBITS SUBMITTED DURING THE ZHM HEARING

NONE

PARTY OF RECORD

NONE