Rezoning Application: PD 22-0648

Zoning Hearing Master Date: July 24, 2023

BOCC Land Use Meeting Date: September 12, 2023



Development Services Department

1.0 APPLICATION SUMMARY

Applicant: David Wright, TSP Companies, Inc.

FLU Category: Suburban Mixed Use-6 (SMU-6)

Service Area: Urban

Site Acreage: 12.21

Community Ruskin & South Shore Areawide

Plan Area: Systems

Overlay: None



Introduction Summary:

The applicant is requesting to rezone the subject property, located at the from AS-1, ASC-1, and RSC-6 to Planned Development (PD) in order to accommodate the development of a 40,000 square foot mini warehouse facility with up to 520 storage units. The property covers approximately 12.2 acres, is located at the southeast corner of East College Avenue and 24th Street SE and is currently developed for a church with 40,190 square feet (SF). At the regularly scheduled Board of County Commissioners Land Use meeting on February 7, 2023, the applicant requested a remand to the April 17, 2023 Zoning Hearing Master hearing.

Zoning		Existing		Proposed
District	AS-1	RSC-6	ASC-1	PD 22-0648
Typical General Use(s)	Single-Family Residential/ Agricultural	Single-Family Residential (Conventional Only)	Single-Family Residential/ Agricultural	Church & Mini Warehouse (600 units)
Acreage (+/-)	4.1	0.6	8.15	12.21
Density/ Intensity	1 DU/GA; FAR: NA	6 DU/GA; FAR: NA	1 DU/GA; FAR: NA	Church: 40,190 SF Mini Warehouse: 65,420 SF
Mathematical Maximum*	4 DUs	3 DUs	8 DUs	FAR: 0.152 Church: 660 Seats Mini Warehouse: 520 units

^{*}number represents a pre-development approximation

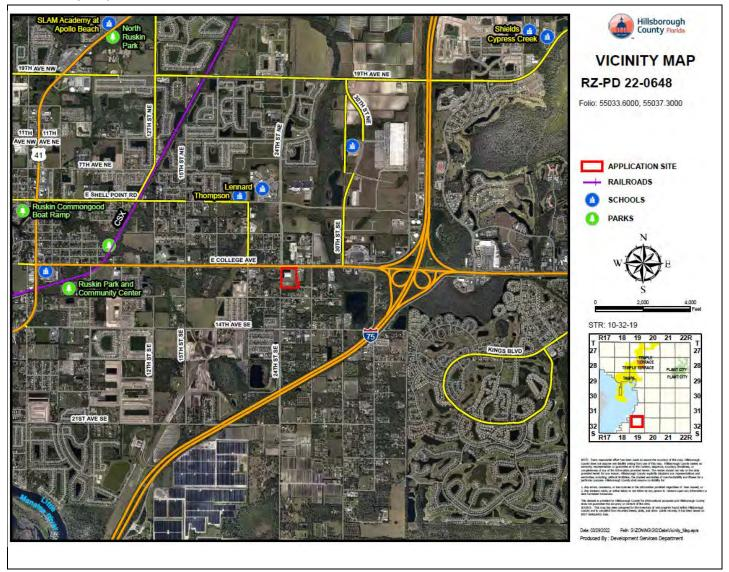
Development Standards		Existing		Proposed
District	AS-1	RSC-6	ASC-1	PD 22-0648
Lot Size (SF) / Lot Width (FT)	43,560/150	7,000/70	43,560/150	3,200/40
Setbacks/ Buffering and Screening (FT)	Front: 50 Rear: 15 Sides: 15	Front: 25 Rear: 7.5 Sides: 25	Front: 50 Rear: 15 Sides: 50	Front Setback (2 fronts): 30 Side Setback (2 sides): 20 Rear: NA North Buffer: 10/A West Buffer: N/A East & Eastern South Buffer: 30/B Western South: 20'B

APPLICATION NUMBE	R:	PD 22-0648				
ZHM HEARING DATE: BOCC LUM MEETING I	DATE:	JULY 24, 2023 SEPTEMBER 12	, 2023	CASE REVIEWER: SAM BALL		
Height (FT)		50		35	50	35
Additional Inform	ation:					
PD Variation(s)			None requested as part of this application			
Waiver(s) to the Land Development Code			ode	None requested as part of this application		

Planning Commission Recommendation:	Development Services Recommendation:
Consistent	Approvable, subject to proposed conditions

2.0 LAND USE MAP SET AND SUMMARY DATA

2.1 Vicinity Map



CASE REVIEWER: SAM BALL

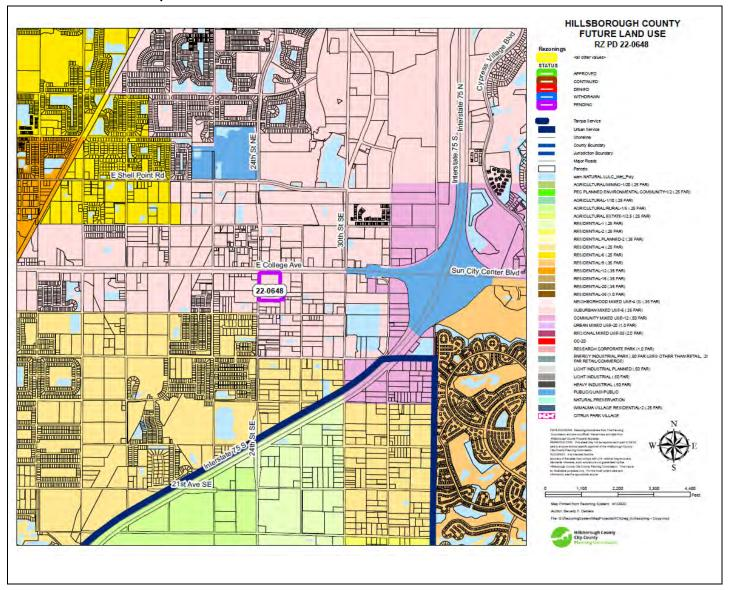
Context of Surrounding Area:

The subject site is located in an area with a variety of uses and zoning designation at the southeast corner of E College Avenue and 24th Street SE. The mix of uses in the surrounding area include single-family residential, vacant commercial and residential, concrete production and distribution, strip retail, and religious. The adjacent properties to the north of E College Avenue are developed for strip retail, concrete production and distribution, and a vacant property zoned AS-1. The adjoining properties to the south include a single-family dwelling and a vacant property zoned ASC-1. The properties located across 24th Street SE, immediately to the west include a vacant PD that allows for a mobile home park, a church parsonage, vacant church property, and vacant commercial. The properties to the east include a warehouse building and a single-family dwelling.

NG DATE: SEPTEMBER 12, 2023 CASE REVIEWER: SAM BALL

2.0 LAND USE MAP SET AND SUMMARY DATA

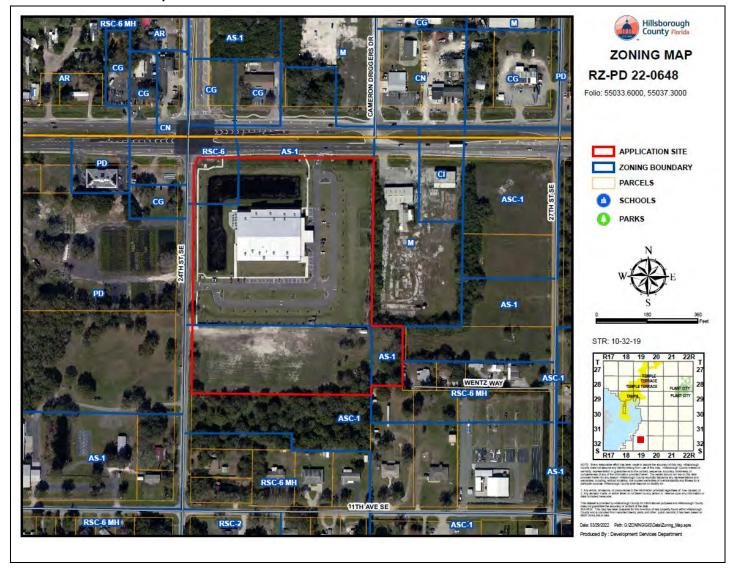
2.2 Future Land Use Map



Subject Site Future Land Use Category	Suburban Mixed Use – 6
Maximum Density/FAR	6 du/ga; FAR: 0.25
Typical Uses	Residential, suburban scale neighborhood commercial, office, research corporate park, multi-purpose light industrial, and mixed uses.

2.0 LAND USE MAP SET AND SUMMARY DATA

2.3 Immediate Area Map



CASE REVIEWER: SAM BALL

	Adjacent Zonings and Uses							
Location	Zoning	Maximum Density/FAR Permitted by Zoning District	Allowable Use	Existing Use				
	CG	NA/FAR: 0.27	General Commercial, Office, and Professional Services	Strip Retail				
North	AS-1	1 DU per GA/NA	Single-Family Residential/ Agricultural	Vacant Residential				
	M	NA/FAR: 0.75	Industrial/Manufacturing	Concrete Processing				
South	ASC-1	1 DU per GA/NA	Single-Family Residential/Agricultural	Vacant Residential				
South	RSC-6	6 DU per GA/NA	Single-Family Residential (Conventional Only)	Dwelling, Single-Family Conventional				

APPLICATION NUMBER: PD 22-0648

ZHM HEARING DATE: JULY 24, 2023

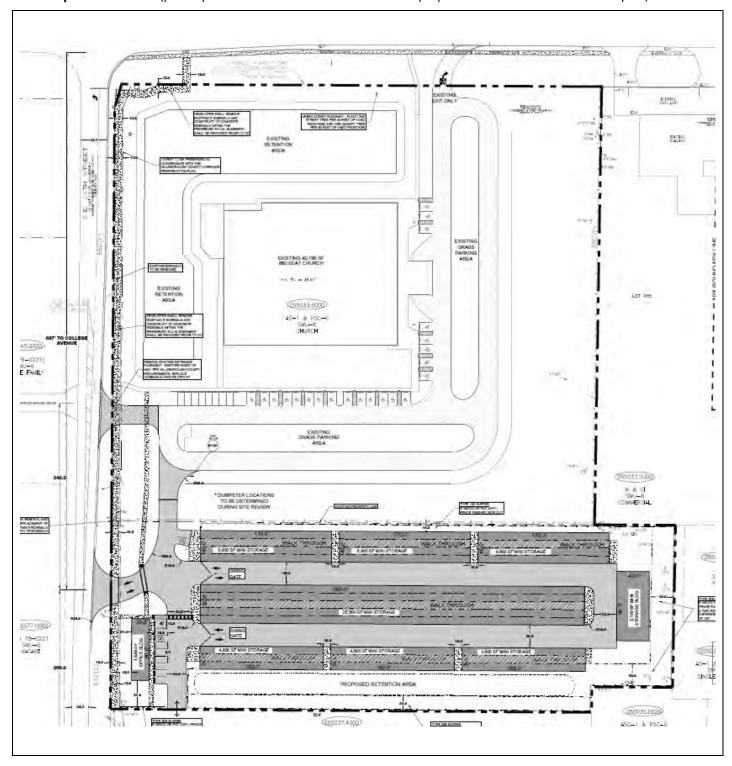
BOCC LUM MEETING DATE: SEPTEMBER 12, 2023 CASE REVIEWER: SAM BALL

Adjacent Zonings and Uses						
Location	Zoning	Maximum Density/FAR Permitted by Zoning District	Allowable Use	Existing Use		
	RSC-6	6 DU per GA/NA	Single-Family Residential (Conventional Only)	Dwelling, Single-Family		
East	AS-1	1 DU per GA/NA	Single-Family Residential/ Agricultural	Dwelling, Single-Family		
	М	NA/FAR: 0.75	Industrial/Manufacturing	Warehousing		
	AS-1	1 DU per GA/NA	Single-Family Residential/ Agricultural	Church Parsonage & Dwelling, Single-Family		
	PD 78-0221	6 DU per GA/NA	Mobile Home Park	Vacant Residential & Vacant Church		
West	CG	NA/FAR: 0.27	General Commercial, Office, and Professional Services	Vacant Commercial		
	CN	NA/FAR: 0.20	Neighborhood Commercial, Office, and Professional Services	Vacant Commercial		

CASE REVIEWER: SAM BALL

2.0 LAND USE MAP SET AND SUMMARY DATA

2.4 Proposed Site Plan (partial provided below for size and orientation purposes. See Section 8.0 for full site plan)



APPLICATION NUMBER: PD 22-0648

ZHM HEARING DATE: JULY 24, 2023

BOCC LUM MEETING DATE: SEPTEMBER 12, 2023 CASE REVIEWER: SAM BALL

3.0 TRANSPORTATION SUMMARY (FULL TRANSPORTATION REPORT IN SECTION 9.0 OF STAFF REPORT)

Adjoining Roadways (check if applicable)						
Road Name	Classification	Current Conditions	Select Future Improvements			
		2 Lanes	□ Corridor Preservation Plan			
SR 674	FDOT Principal	☐Substandard Road	☐ Site Access Improvements			
SK 0/4	Arterial - Rural		☐ Substandard Road Improvements			
		☐Sufficient ROW Width	☐ Other			
		2 Lanes	□ Corridor Preservation Plan			
SE 24 th Street	County Local - Urban	2 Lanes ⊠ Substandard Road □ Sufficient POWWidth	☐ Site Access Improvements			
SE 24° SHEEL			☐ Substandard Road Improvements			
		☐ Sufficient ROW Width	☐ Other			

Project Trip Generation						
	Average Annual Daily Trips	A.M. Peak Hour Trips	P.M. Peak Hour Trips			
Existing	344	16	23			
Proposed	456	19	28			
Difference (+/1)	+112	+3	+5			

^{*}Trips reported are based on net new external trips unless otherwise noted.

Connectivity and Cross Access						
Project Boundary	Primary Access	Additional Connectivity/Access	Cross Access	Finding		
North	Х	None	None	Meets LDC		
South		None	Vehicular & Pedestrian	Meets LDC		
East	Х	None	None	Meets LDC		
West		None	None	Meets LDC		

Notes: Access connection substandard, Cross-access to south required. Until applicant's transportation analysis is submitted, staff cannot evaluate whether two access connections to SE 24th St. is warranted.

Design Exception/Administrative Variance						
Road Name/Nature of Request	Туре	Finding				
SE 24 th St./Substandard Roadway	Design Exception Requested	Approvable				
Notes: Proposed 10-foot multi-use path						

APPLICATION NUMBER: PD 22-0648

ZHM HEARING DATE: JULY 24, 2023
BOCC LUM MEETING DATE: SEPTEMBER 12, 2023

4.0 ADDITIONAL SITE INFORMATION & AGENCY COMMENTS SUMMARY

INFORMATION/REVIEWING AGENCY				
Environmental:	Comments Received	Objections	Conditions Requested	Additional Information/Comments
Environmental Protection Commission	⊠ Yes □ No	☐ Yes ⊠ No	⊠ Yes □ No	
Natural Resources		☐ Yes ⊠ No	⊠ Yes □ No	
Conservation & Environ. Lands Mgmt.	⊠ Yes □ No	☐ Yes ⊠ No	☐ Yes ⊠ No	
Check if Applicable:	⊠ Potable W	Vater Wellfield Pro	tection Area	
oximes Wetlands/Other Surface Waters	☐ Significan	t Wildlife Habitat		
\square Use of Environmentally Sensitive Land	☐ Coastal H	igh Hazard Area		
Credit	⊠ Urban/Su	burban/Rural Scer	nic Corridor	
☐ Wellhead Protection Area	☐ Adjacent	to ELAPP property		
☐ Surface Water Resource Protection Area	\square Other			
Public Facilities:	Comments Received	Objections	Conditions Requested	Additional Information/Comments
Transportation ☑ Design Exc./Adm. Variance Requested ☐ Off-site Improvements Provided	⊠ Yes □ No	☐ Yes ⊠ No	⊠ Yes □ No	
Service Area/ Water & Wastewater ⊠ Urban ☐ City of Tampa ☐ Rural ☐ City of Temple Terrace	⊠ Yes □ No	☐ Yes ⊠ No	□ Yes ⊠ No	
Hillsborough County School BoardAdequate□ K-5□6-8□9-12⊠ N/AInadequate□ K-5□6-8□9-12⊠ N/A	☐ Yes ⊠ No	☐ Yes ⊠ No	☐ Yes ⊠ No	
Impact/Mobility Fees: Urban Mobility, South warehouse/storage. Estimated Fees per 1,000 SF: (Various use type Industrial Retail - Shopping Mobility: \$ 4,230 Mobility: \$ 13,56 Fire: \$ 57 Fire: \$ 35	oes allowed. Es g Center		ple of potentia	-
Bank w/Drive Thru Retail - Fast Foo Mobility: \$ 20,610 Mobility: \$ 104, Fire: \$ 313 Fire: \$ 3		Mobility: \$ 72	use 25*40 = \$29,00 32*40 = \$ 1,28	

CASE REVIEWER: SAM BALL

APPLICATION NUMBER: PD 22-0648
ZHM HEARING DATE: JULY 24, 202

ZHM HEARING DATE: JULY 24, 2023

BOCC LUM MEETING DATE: SEPTEMBER 12, 2023 CASE REVIEWER: SAM BALL

Comprehensive Plan:	Comments Received	Findings	Conditions Requested	Additional Information/Comments
Planning Commission				
	⊠ Yes	☐ Inconsistent	□ Yes	
☐ Locational Criteria Waiver Requested	□ No	⊠ Consistent	⊠ No	
☐ Minimum Density Met ☐ N/A				

APPLICATION NUMBER: PD 22-0648

ZHM HEARING DATE: JULY 24, 2023

BOCC LUM MEETING DATE: SEPTEMBER 12, 2023 CASE REVIEWER: SAM BALL

5.0 IMPLEMENTATION RECOMMENDATIONS

5.1 Compatibility

Based on the adjacent zonings, the incompatible use buffering enhancement requirements, and the proposed restrictions to limit the mini-warehouse buildings to one story, staff finds the proposed planned development compatible with the existing zoning districts and development pattern in the area.

5.2 Recommendation

Based on the above considerations, staff finds the request approvable, subject to conditions.

APPLICATION NUMBER: PD 22-0648

ZHM HEARING DATE: JULY 24, 2023

BOCC LUM MEETING DATE: SEPTEMBER 12, 2023 CASE REVIEWER: SAM BALL

6.0 PROPOSED CONDITIONS

Prior to certification, the applicant shall revise the proposed PD site plan to label the driveway and sidewalk stubouts to the adjacent parcel to the south, folio# 55037.4000, as vehicular and pedestrian cross access.

Approval – Approval of the request, subject to the conditions listed below, is based on the general site plan submitted May 11, 2023.

- 1. Permitted uses shall be limited to an existing 660-seat church and a mini warehouse with up to 520 storage units and maximum gross floor area of 65,420 square feet.
- 2. Development standards shall be as follows:
 - 2.1 Maximum gross floor area may not exceed 105,610 square feet combined.
 - 2.2 Building heights may not exceed 35 feet.
 - 2.3 The mini warehouse structures may not exceed 1 story in height.
 - 2.4 The floor area ratio may not exceed 0.20.
 - 2.5 Minimum setbacks shall be as follows:

Front Yards: 30 feet; and

Side Yards: 20 feet.

- 2.6 Maximum building coverage may not exceed 50%.
- 2.7 Maximum impervious surface area may not exceed 70%.
- 2.8 Buffers and screening shall be as follows:

North: A 10-foot buffer with Type "A" screening shall be provided between the mini-warehouse and the church sites;

South (western – adjoining parcel identified with folio 055037.4000): 20-foot buffer with Type "B" screening;

East and eastern south: a 30-foot-wide buffer with Type B screening shall be provided along the south and east boundaries of the mini-warehouse site that adjoin the parcels identified with folio numbers 055035.0550 and 55035.0020. Screening is required to include a six-foot wood or PVC vinyl fence with the finished side facing out and two rows of 10-foot evergreen shade trees spaced 20-feet off-center; and

West: NA

- 2.9 The planting of required trees shall be sensitive to overhead electric utility lines. Trees that exceed a mature, overall height of 20 feet shall not be planted within 30 feet of an existing or proposed overhead electric utility line.
- 3. The project shall have one right-out access on SR 674 (College Ave.) and one full access connection on SE 24th Street. The existing full access connection shall be removed and restored to the County typical section consistent with the existing roadway.
- 4. As SE 24th St. is identified on the Hillsborough County Corridor Preservation Plan as a future 2-lane enhanced improvement, the developer shall designate +/- 12 feet of right of way preservation along the project frontage

APPLICATION NUMBER: PD 22-0648

ZHM HEARING DATE: JULY 24, 2023

BOCC LUM MEETING DATE: SEPTEMBER 12, 2023 CASE REVIEWER: SAM BALL

on Causeway Blvd. as shown on the PD site plan. Building setbacks shall be calculated from the future right-of-way line.

- 5. If PD 22-0648 is approved, the County Engineer will approve a Design Exception related to the substandard road improvements on SE 24th St. The developer shall construct improvements to SE 24th St. consistent with the Design Exception (dated March 28, 2023) and found approvable by the County Engineer (April 2, 2023). Specifically, the developer shall construct a 10-foot wide sidewalk along the SE 24th Street project frontage and tie into the existing sidewalk on SR 674.
- 6. Vehicular and pedestrian cross access is required to folio# 55037.4000.
- 7. Notwithstanding anything on the PD site plan or herein these conditions to the contrary, bicycle and pedestrian access may be permitted anywhere along the project boundaries.
- 8. Approval of this zoning petition by Hillsborough County does not constitute a guarantee that the Environmental Protection Commission of Hillsborough County (EPC) approvals/permits necessary for the development as proposed will be issued, does not itself serve to justify any impact to wetlands, and does not grant any implied or vested right to environmental approvals.
- 9. The construction and location of any proposed wetland impacts are not approved by this correspondence but shall be reviewed by EPC staff under separate application pursuant to the EPC Wetlands rule detailed in Chapter 1-11, Rules of the EPC, (Chapter 1-11) to determine whether such impacts are necessary to accomplish reasonable use of the subject property.
- 10. Prior to the issuance of any building or land alteration permits or other development, the approved wetland / other surface water (OSW) line must be incorporated into the site plan. The wetland/ OSW line must appear on all site plans, labeled as "EPC Wetland Line", and the wetland must be labeled as "Wetland Conservation Area" pursuant to the Hillsborough County Land Development Code (LDC).
- 11. Final design of buildings, stormwater retention areas, and ingress/egresses are subject to change pending formal agency jurisdictional determinations of wetland and other surface water boundaries and approval by the appropriate regulatory agencies.
- 12. Wetlands or other surface waters are considered Environmentally Sensitive Areas and are subject to Conservation Area and Preservation Area setbacks. A minimum setback must be maintained around these areas which shall be designated on all future plan submittals. Only items explicitly stated in the condition of approval or items allowed per the LDC may be placed within the wetland setback. Proposed land alterations are restricted within the wetland setback areas.
- 13. Approval of this petition by Hillsborough County does not constitute a guarantee that Natural Resources approvals/permits necessary for the development as proposed will be issued, does not itself serve to justify any impacts to trees, natural plant communities or wildlife habitat, and does not grant any implied or vested right to environmental approvals.
- 14. The construction and location of any proposed environmental impacts are not approved by this correspondence but shall be reviewed by Natural Resources staff through the site and subdivision development plan process pursuant to the Land Development Code.
- 15. If the notes and/or graphic on the site plan are in conflict with specific zoning conditions and/or the Land Development Code (LDC) regulations, the more restrictive regulation shall apply, unless specifically conditioned otherwise. References to development standards of the LDC in the above stated conditions shall be interpreted as the regulations in effect at the time of preliminary site plan/plat approval.

APPLICATION NUMBER: PD 22-0648
ZHM HEARING DATE: JULY 24, 2023

BOCC LUM MEETING DATE: SEPTEMBER 12, 2023 CASE REVIEWER: SAM BALL

16. In accordance with LDC Section 5.03.07.C, the certified PD general site plan shall expire for the internal transportation network and external access points, as well as for any conditions related to the internal transportation network and external access points, if site construction plans, or equivalent thereof, have not been approved for all or part of the subject Planned Development within 5 years of the effective date of the PD unless an extension is granted as provided in the LDC. Upon expiration, re-certification of the PD General Site Plan shall be required in accordance with provisions set forth in LDC Section 5.03.07.C.

Zoning Administrator Sign Off:

J./Brián Grady Thu Jun 29 2023 10:32:05

SITE, SUBDIVISION AND BUILDING CONSTRUCTION IN ACCORDANCE WITH HILLSBOROUGH COUNTY SITE DEVELOPMENT PLAN & BUILDING REVIEW AND APPROVAL.

Approval of this re-zoning petition by Hillsborough County does not constitute a guarantee that the project will receive approvals/permits necessary for site development as proposed will be issued, nor does it imply that other required permits needed for site development or building construction are being waived or otherwise approved. The project will be required to comply with the Site Development Plan Review approval process in addition to obtain all necessary building permits for on-site structures.

APPLICATION NUMBER: PD 22-0648
ZHM HEARING DATE: JULY 24, 2023

BOCC LUM MEETING DATE: SEPTEMBER 12, 2023 CASE REVIEWER: SAM BALL

7.0 ADDITIONAL INFORMATION AND/OR GRAPHICS

ZHM HEARING DATE: BOCC LUM MEETING DATE:	JULY 24, 2023 SEPTEMBER 12, 2023	CASE REVIEWER: SAM BALL
8.0 PROPOSED SITE PLA	ıN (FULL)	

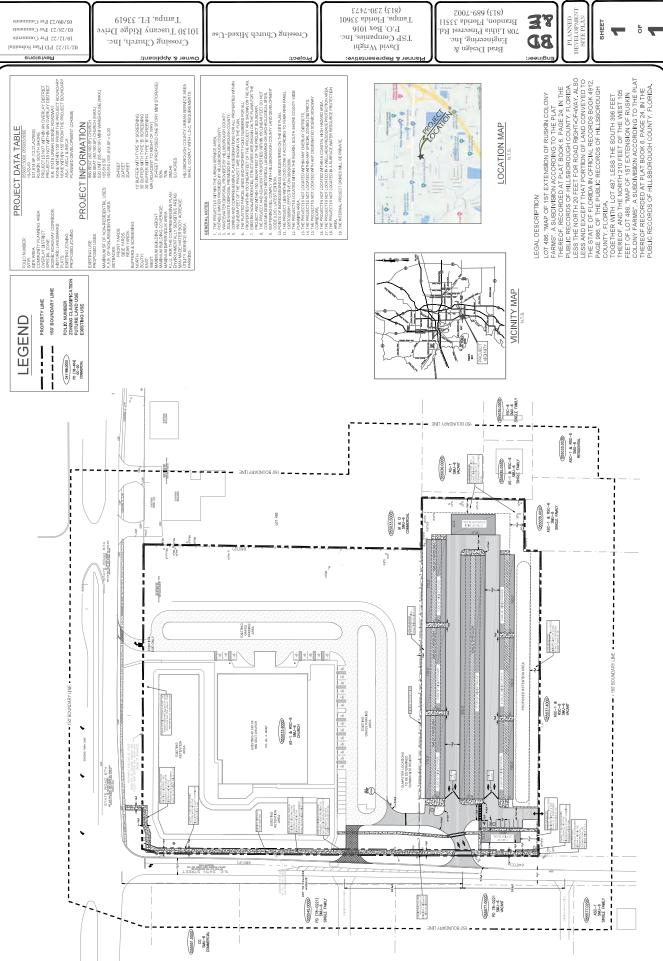
APPLICATION NUMBER:

PD 22-0648

10/12/22 Per Comments 10/12/23 Per Comments

Tampa, FL 33619

Crossing Church Mixed-Use



P _

APPLICATION NUMBER: PD 22-0648
ZHM HEARING DATE: JULY 24, 2023

BOCC LUM MEETING DATE: SEPTEMBER 12, 2023 CASE REVIEWER: SAM BALL

9.0 FULL TRANSPORTATION REPORT (see following pages)

Rezoning Application: PD 22-0648

Zoning Hearing Master Date: June 20, 2023

BOCC Land Use Meeting Date: August 8, 2023



Development Services Department

1.0 APPLICATION SUMMARY

Applicant: David Wright, TSP Companies, Inc.

FLU Category: Suburban Mixed Use-6 (SMU-6)

Service Area: Urban

Site Acreage: 12.21

Community Ruskin & South Shore Areawide

Plan Area: Systems

Overlay: None



Introduction Summary:

The applicant is requesting to rezone the subject property, located at the from AS-1, ASC-1, and RSC-6 to Planned Development (PD) in order to accommodate the development of a 40,000 square foot mini warehouse facility with up to 520 storage units. The property covers approximately 12.2 acres, is located at the southeast corner of East College Avenue and 24th Street SE and is currently developed for a church with 40,190 square feet (SF). At the regularly scheduled Board of County Commissioners Land Use meeting on February 7, 2023, the applicant requested a remand to the April 17, 2023 Zoning Hearing Master hearing.

Zoning		Existing		Proposed
District	AS-1	RSC-6	ASC-1	PD 22-0648
Typical General Use(s)	Single-Family Residential/ Agricultural	Single-Family Residential (Conventional Only)	Single-Family Residential/ Agricultural	Church & Mini Warehouse (600 units)
Acreage (+/-)	4.1	0.6	8.15	12.21
Density/ Intensity	1 DU/GA; FAR: NA	6 DU/GA; FAR: NA	1 DU/GA; FAR: NA	Church: 40,190 SF Mini Warehouse: 65,420 SF
Mathematical Maximum*	4 DUs	3 DUs	8 DUs	FAR: 0.152 Church: 660 Seats Mini Warehouse: 520 units

^{*}number represents a pre-development approximation

Development Standards		Existing		Proposed
District	AS-1	RSC-6	ASC-1	PD 22-0648
Lot Size (SF) / Lot Width (FT)	43,560/150	7,000/70	43,560/150	3,200/40
Setbacks/ Buffering and Screening (FT)	Front: 50 Rear: 15 Sides: 15	Front: 25 Rear: 7.5 Sides: 25	Front: 50 Rear: 15 Sides: 50	Front Setback (2 fronts): 30 Side Setback (2 sides): 20 Rear: NA North Buffer: 10/A West Buffer: N/A East & Eastern South Buffer: 30/B Western South: 20'B

AGENCY REVIEW COMMENT SHEET

TO: Zoning Technician, Development Services Department

DATE: 12/2/2022

REVISED: 4/06/2023

REVISED: 6/07/2023

REVIEWER: Richard Perez, AICP

AGENCY/DEPT: Transportation

PLANNING AREA/SECTOR: Ruskin/South

PETITION NO: PD 22-0648

This agency has no comments.

This agency has no objection.

X This agency has no objection, subject to listed or attached conditions.

This agency objects, based on the listed or attached conditions.

CONDITIONS OF ZONING APPROVAL

- The project shall have one right-out access on SR 674 (College Ave.) and one full access connection on SE 24th Street. The existing full access connection shall be removed and restored to the County typical section consistent with the existing roadway.
- As SE 24th St. is identified on the Hillsborough County Corridor Preservation Plan as a future 2-lane enhanced improvement, the developer shall designate +/-12 feet of right of way preservation along the project frontage on Causeway Blvd. as shown on the PD site plan. Building setbacks shall be calculated from the future right-of-way line.
- If PD 22-0648 is approved, the County Engineer will approve a Design Exception related to the substandard road improvements on SE 24th St. The developer shall construct improvements to SE 24th St. consistent with the Design Exception (dated March 28, 2023) and found approvable by the County Engineer (April 2, 2023). Specifically, the developer shall construct a 10-foot wide sidewalk along the SE 24th Street project frontage and tie into the existing sidewalk on SR 674.
- Vehicular and pedestrian cross access is required to folio# 55037.4000.
- Notwithstanding anything on the PD site plan or herein these conditions to the contrary, bicycle and pedestrian access may be permitted anywhere along the project boundaries.

Other Conditions:

• Prior to certification, the applicant shall revise the proposed PD site plan to label the driveway and sidewalk stubouts to the adjacent parcel to the south, folio#55037.4000, as vehicular and pedestrian cross access.

PROJECT SUMMARY AND ANALYSIS

The applicant is requesting to rezone two parcels, totaling \pm 1.7 ac. from Agricultural Single-Family \pm 1 (AS-1), Residential Suburban Conventional \pm 6 (RSC-6) and Agricultural Suburban Conventional \pm 1 (ASC-1) to a PD to allow for a 660-seat Church and a 520-unit Mini-warehouse. The future land use designation is Suburban Mixed Use \pm 6 (SMU-6).

As provided for in the Development Review Procedures Manual (DRPM), the applicant provided a transportation analysis to demonstrate the proposed project's trip generation. Staff prepared the following analysis of the trips potentially generated under the existing and proposed zoning designations, utilizing a generalized worst-case scenario. The information below is based on data from the Institute of Transportation Engineer's <u>Trip Generation Manual</u>, 11th Edition.

Approved Uses:

Zoning, Land Use/Size	24 Hour Two- Way Volume	Total Peak Hour Trips	
	way volulle	AM	PM
RSC-6/AS-1: Church (ITE LUC 560)	306	13	20
ASC-1, 4 Single Family Detached Dwelling Unit (ITE LUC 210)	38	3	3
TOTAL:	344	16	23

Proposed Uses:

Zoning, Land Use/Size	24 Hour Two-	Total Peak Hour Trips		
	Way Volume	AM	PM	
PD: Church (ITE LUC 560)	306	13	20	
PD: 520-Unit, Self-Storage (ITE LUC 151)	150	6	8	
TOTAL:	456	19	28	

Trip Generation Difference:

Zoning, Land Use/Size	24 Hour Two- Way Volume	Total Peak Hour Trips		
		AM	PM	
Difference	(+) 112	(+) 3	(+) 5	

The proposed rezoning is anticipated to have an increased maximum trip generation potential of + 112 daily trips, +3 am peak hour and +5 pm peak hours trips for the subject site.

TRANSPORTATION INFRASTRUCTURE SERVING THE SITE

SR 674 is a FDOT maintained, 4-lane, divided rural arterial roadway. It is characterized by \pm 12-foot travel lanes, paved shoulders varying from \pm 2-4 feet wide, and \pm 40-sodded median. There are sidewalks on both sides of the roadway. The right-of-way width is \pm 206 within the vicinity of the project.

Pursuant to the Hillsborough County Corridor Preservation Plan, SR 674 is planned to be improved to 6-lanes from Interstate 75 to 15th St SE. The FDOT SR 674 PD&E study (State Project No. 10120-1511) shows the proposed typical section for SR 674 along the project frontage to be 206 feet. Therefore, no right-of-way preservation is needed.

SE 24th St. is a 2-lane, substandard, publicly maintained, collector roadway characterized by +/- 20 feet of pavement in average condition. The roadway lies within a +/- 62-foot wide right-of-way along the project's frontage. There is a sidewalk on the east side of the roadway along project frontage, except for the southernmost +/-241 feet. There are no bicycle lanes within the vicinity of the project. There is no curb along the southernmost

+/-70 feet of the project frontage and approximately +/- 215 feet of open swale along the southernmost portion of the project frontage,

Pursuant to the Hillsborough County Transportation Technical Manual, an urban collector roadway shall meet the typical section TS-4 standard. The TS-4 standard includes 11-foot-wide lanes and 5-foot-wide sidewalks on both sides with curb and gutter within a minimum of 64 feet of right-of-way.

The applicant is requesting a design exception to construct a 10-foot sidewalk along the project frontage on SE 24th St. in lieu of improving the roadway to standard. See the Design Exception request section below for additional detail.

SE 24th St. is identified as a future enhanced 2-lane collector roadway in the Hillsborough County Corridor Preservation Plan. The future roadway improvement will require a total of 88 feet of right-of-way to accommodate a TS-4 typical section with the northbound left turn lane and enhancement. As such the applicant has submitted a PD site plan showing +/-12 feet of corridor preservation being designated along the project frontage on said roadway.

SITE ACCESS AND CONNECTIVITY

The PD site plan proposes to maintain the existing restricted right-out only access connection on SR 674. The right-out only serves primarily trips exiting the church use. The applicant is not proposing to make any changes.

The PD site plan proposed to move the existing full access connection on SE 24th St. further south along the self-storage facility frontage.

Vehicular and pedestrian cross access is required to the south (folio# 55037.4000).

Notwithstanding anything on the PD site plan or herein these conditions to the contrary, bicycle and pedestrian access may be permitted anywhere along the project boundaries.

REQUESTED DESIGN EXCEPTION – 24TH STREET

As SE 24th St. is a substandard collector roadway, the applicant's Engineer of Record (EOR) submitted a Design Exception request for SE 24th St. (dated March 28, 2023) to determine the specific improvements that would be required by the County Engineer. Based on factors presented in the Design Exception request, the County Engineer found the Design Exception request approvable (on April 3, 2023). The developer will be required to construct a 10-foot sidewalk along the project frontage on 24th St.

If this zoning is approved, the County Engineer will approve the Design Exception request.

ROADWAY LEVEL OF SERVICE (LOS) INFORMATION

Level of Service (LOS) information is reported below. Note, SE 24th St. is not a regulated roadway.

Roadway	From	То	LOS Standard	Peak Hour Directional LOS
SR 674	21 ST STREET	30 TH STREET	D	С

Source: Hillsborough County 2022 Multimodal Level of Service Report.



Unincorporated Hillsborough County Rezoning			
Hearing Date	REMAND PD 22-0648		
July 24, 2023	2409 East College Avenue		
Report Prepared July 11, 2023	South of College Avenue East, east of 24 th Street Southeast, west of 27 th Street Southeast, and north of 11 th Avenue Southeast		
Summary Data:			
Comprehensive Plan Finding	CONSISTENT		
Adopted Future Land Use	Suburban Mixed Use-6 (6 du/ga; 0.25)		
Service Area	Urban		
Community Plan	Ruskin and Southshore Areawide Systems Plan		
Request	Residential Single-Family Conventional-6 (RSC-6), Agricultural Single-Family-1 (AS-1) and Agricultural Single-Family Conventional-1 (ASC-1) to Planned Development (PD) to allow for a mixed-use development with a total combined 105,610 square feet of non-residential uses composed of a 65,420 square foot mini warehouse, a 40,190 square foot church and a 1,840 square foot office		
Parcel Size (Approx.)	12.8 +/- acres		
Street Functional Classification	College Avenue East – County Principal Arterial 24 th Street Southeast– County Collector 27 th Street Southeast – Local 11 th Avenue Southeast- Local		
Locational Criteria	Meets		
Evacuation Zone	None		



Plan Hillsborough planhillsborough.org planner@plancom.org 813 - 272 - 5940 601 E Kennedy Blvd 18th floor Tampa, FL, 33602

Context

- The subject property is 12.8 ± acres located at 2409 E. College Avenue, south of East College Avenue, east of 24th Street Southeast, west of 27th Street Southeast, and north of 11th Avenue Southeast. The property is located within the Urban Service Area (USA) and is within the limits of the Ruskin Community Plan and the Southshore Areawide Systems Plan.
- The subject property is within the Suburban Mixed-use-6 (SMU-6) Future Land Use category, which allows a density of six (6) dwelling units per gross acre or a Floor Area Ratio (FAR) of 0.25 for retail uses, a 0.35 FAR for office and residential support uses and a 0.50 FAR for industrial uses. The property is surrounded by the SMU-6 Future Land Use category.
- According to the Hillsborough County Property Appraiser data, the existing use of the
 property is public institutional. To the north is light commercial, public institutional, heavy
 industrial and vacant parcels. To the northeast and northwest is light commercial. To the
 west is vacant parcel and light commercial. To the east is light industrial and to the south
 is vacant parcel. To the southeast is single-family residential and to the southwest is public
 institutional and single-family residential.
- The applicant requests a rezoning from Residential Single-family Conventional-6 (RSC-6), Agricultural Single-family-1 (AS-1) and Agricultural Single-family Conventional-1 (ASC-1) to Planned Development (PD) to allow for a mixed-use development with a total combined 105,610 square feet of non-residential uses composed of a 65,420 square foot mini warehouse, a 40,190 square foot church and a 1,840 square foot office.
- At the regularly scheduled Board of County Commissioners Land Use meeting on February 7, 2023, the applicant requested a remand to the April 17, 2023 Zoning Hearing Master to address Planning Commission compatibility comments.

Compliance with Comprehensive Plan:

The following Goals, Objectives and Policies apply to this rezoning request and are used as a basis for a consistency finding.

FUTURE LAND USE ELEMENT

Urban Service Area (USA)

Objective 1: Hillsborough County shall pro-actively direct new growth into the urban service area with the goal that at least 80% of all population growth will occur within the USA during the planning horizon of this Plan. Within the Urban Service Area, Hillsborough County will not impede agriculture. Building permit activity and other similar measures will be used to evaluate this objective.

Policy 1.4: Compatibility is defined as the characteristics of different uses or activities or design which allow them to be located near or adjacent to each other in harmony. Some elements affecting compatibility include the following: height, scale, mass and bulk of structures, pedestrian or vehicular traffic, circulation, access and parking impacts, landscaping, lighting, noise, odor and architecture. Compatibility does not mean "the same as." Rather, it refers to the sensitivity of development proposals in maintaining the character of existing development.

Relationship to the Concept Plan

Objective 6: The concept plan is the overall, conceptual basis for the long range, Comprehensive Plan, and all plan amendments must be consistent with, and further the intent of the concept plan, which advocates focused clusters of growth connected by corridors that efficiently move goods and people between each of the activity centers.

Policy 6.1: All plan amendments and rezoning staff reports shall contain a section that explains how said report(s) are consistent with, and further, the intent of the concept plan and the Future of Hillsborough Comprehensive Plan.

Relationship to the Future Land Use Map

Objective 7: The Future Land Use Map is a graphic illustration of the county's policies governing the determination of its pattern of development in the unincorporated areas of Hillsborough County through the year 2025.

Policy 7.1: The Future Land Use Map shall be used to make an initial determination regarding the permissible locations for various land uses and the maximum possible levels of residential densities and/or non-residential intensities, subject to any special density provisions, locational criteria and exceptions of the Future Land Use Element text.

Land Use Categories

Objective 8: The Future Land Use Map will include Land Use Categories which outline the maximum level of intensity or density and range of permitted land uses allowed and planned for an area. A table of the land use categories and description of each category can be found in Appendix A.

Neighborhood/Community Development

Objective 16: Neighborhood Protection The neighborhood is the functional unit of community development. There is a need to protect existing, neighborhoods and communities and those that will emerge in the future. To preserve, protect, and enhance neighborhoods and communities, all new development must conform to the following policies.

Policy 16.1: Established and planned neighborhoods and communities shall be protected by restricting incompatible land uses through mechanisms such as:

- 1. locational criteria for the placement of non-residential uses as identified in this Plan,
- 2. limiting commercial development in residential land use categories to neighborhood scale;
- 3. requiring buffer areas and screening devices between unlike land uses;

Policy 16.2: Gradual transitions of intensities between different land uses shall be provided for as new development is proposed and approved, through the use of professional site planning, buffering and screening techniques and control of specific land uses.

Policy 16.3: Development and redevelopment shall be integrated with the adjacent land uses through:

- 1. the creation of like uses; or
- 2. creation of complementary uses; or

- 3. mitigation of adverse impacts; and
- 4. transportation/pedestrian connections

Policy 16.5: Development of higher intensity non-residential land uses that are adjacent to established neighborhoods shall be restricted to collectors and arterials and to locations external to established and developing neighborhoods.

Commercial Locational Criteria

Objective 22: To avoid strip commercial development, locational criteria for neighborhood serving commercial uses shall be implemented to scale new commercial development consistent with the character of the areas and to the availability of public facilities and the market.

Policy 22.1: The locational criteria for neighborhood serving non-residential uses in specified land uses categories will:

- provide a means of ensuring appropriate neighborhood serving commercial development without requiring that all neighborhood commercial sites be designated on the Future Land Use Map;
- establish a maximum square footage for each proposed neighborhood serving commercial intersection node to ensure that the scale of neighborhood serving commercial development defined as convenience, neighborhood, and general types of commercial uses, is generally consistent with surrounding residential character; and
- establish maximum frontages for neighborhood serving commercial uses at intersections ensuring that adequate access exists or can be provided.

Policy 22.7: Neighborhood commercial activities that serve the daily needs of residents in areas designated for residential development in the Future Land Use Element shall be considered provided that these activities are compatible with surrounding existing and planned residential development and are developed in accordance with applicable development regulations, including phasing to coincide with long range transportation improvements.

The locational criteria outlined in Policy 22.2 are not the only factors to be considered for approval of a neighborhood commercial or office use in a proposed activity center. Considerations involving land use compatibility, adequacy and availability of public services, environmental impacts, adopted service levels of effected roadways and other policies of the Comprehensive Plan and zoning regulations would carry more weight than the locational criteria in the approval of the potential neighborhood commercial use in an activity center. The locational criteria would only designate locations that could be considered, and they in no way guarantee the approval of a particular neighborhood commercial or office use in a possible activity center.

Policy 22.8: The Board of County Commissioners may grant a waiver to the intersection criteria for the location of commercial uses outlined in Policy 22.2. The waiver would be based on the compatibility of the use with the surrounding area and would require a recommendation by the Planning Commission staff. Unique circumstances and specific findings should be identified by the staff or the Board of County Commissioners which would support granting a waiver to this section of the Plan. The Board of County Commissioners may reverse or affirm the Planning Commission staff's recommendation through their normal review of rezoning petitions. The waiver can only be related to the location of the neighborhood serving commercial or agriculturally

oriented community serving commercial zoning or development. The square footage requirement of the plan cannot be waived.

Community Design Component

5.0 Neighborhood Level Design

5.1 COMPATIBILITY

Objective 12-1: New developments should recognize the existing community and be designed in a way that is compatible (as defined in FLUE policy 1.4) with the established character of the surrounding neighborhood.

Policy 12-1.2: Walls and buffering used to separate new development from the existing, lower density community should be designed in a style compatible with the community and should allow pedestrian penetration. In rural areas, perimeter walls are discouraged and buffering with berms and landscaping are strongly encouraged.

Policy 12-1.4: Compatibility may be achieved through the utilization of site design techniques including but not limited to transitions in uses, buffering, setbacks, open space and graduated height restrictions, to affect elements such as height, scale, mass and bulk of structures, pedestrian or vehicular traffic, circulation, access and parking impacts, landscaping, lighting, noise, odor and architecture.

LIVABLE COMMUNITIES ELEMENT: RUSKIN COMMUNITY PLAN

Goal 2. Economic Development – Provide opportunities for business growth and jobs in the Ruskin community.

Strategies:

- Ensure that there are appropriate land areas zoned for office and light industrial development.
- Support eco-tourism featuring Ruskin's natural resources, such as the Little Manatee River, Tampa Bay, the Ruskin Inlet, Marsh Creek, wildlife and wildlife habitat, parks, nature preserves and greenways and blueways trails, within and around our community.
- Promote commercial development at a scale and design that reflects the character of the community. Ensure that future commercial development avoids "strip" development patterns.
- Recognize Bahia Beach as a resort area that contributes to the economy of Ruskin.

Goal 7: College Avenue – Ensure that development along College Avenue enhances the appearance of Ruskin, avoids strip commercial patterns, and is compatible with the revitalization of downtown Ruskin.

Strategies:

- Implement the College Avenue Retail Development Guidelines.
- Locate new uses along College Avenue in the following manner:
- Commercial, office and residential uses from the intersection of 21st Street and College Avenue to the eastern boundary of the Community Plan area.

- Office and professional services, and residential uses between 12th Street and 21st Street.
- Residential uses, including higher density housing will be encouraged between 12th Street and 3rd Street. Commercial and office uses should not be permitted.
- Establish a gateway to provide a sense of arrival.

LIVABLE COMMUNITIES ELEMENT: SOUTHSHORE AREAWIDE SYSTEMS COMMUNITY PLAN

Economic Development Objective

The SouthShore community encourages activities that benefits residents, employers, employees, entrepreneurs, and businesses that will enhance economic prosperity and improve quality of life.

The community desires to pursue economic development activities in the following areas:

1. Land Use/ Transportation

- a. Analyze, identify and market lands that are available for economic development, including: residential, commercial, office, industrial, agricultural (i.e., lands that already have development orders or lands that are not developable.)
- b. Recognize preferred development patterns as described in individual community plans, and implement the communities' desires to the greatest extent possible (including codification into the land development code). I.e., activity center, compatibility, design and form, pedestrian and bicycle/trail connectivity.
- c. Utilize the Hillsborough County Competitive Sites Program to identify potential competitive sites (e.g. SouthShore Park DRI).
- d. Analyze potential new economic sites, (e.g. Port Redwing) based on development
- e. Support the potential Ferry Study and auxiliary services around Port Redwing
- f. Utilize Hillsborough County Post Disaster Redevelopment Plan

Staff Analysis of Goals, Objectives, and Policies:

The subject property is composed of two parcels approximately 12.8 acres in size. It is located within the Urban Service Area (USA) and within the limits of the Ruskin Community Plan and the Southshore Areawide Systems Plan. The property has an existing Future Land Use designation of Suburban Mixed-use-6 (SMU-6). The SMU-6 Future Land Use allows consideration of a maximum density of six (6) dwelling units per gross acre or a Floor Area Ratio (FAR) of 0.25 for retail uses, a 0.35 FAR for office and residential support uses and a 0.50 FAR for industrial uses. The applicant requests a rezoning from Residential Single-family Conventional-6 (RSC-6), Agricultural Single-family-1 (AS-1) and Agricultural Single-family Conventional-1 (ASC-1) to Planned Development (PD) to allow for a mixed-use development with a total combined 105,610 square feet of non-residential uses composed of a 65,420 square foot mini warehouse, a 40,190 square foot church and a 1,840 square foot office. At the regularly scheduled Board of County Commissioners Land Use meeting on February 7, 2023, the applicant requested a remand to the April 17, 2023 Zoning Hearing Master to address Planning Commission compatibility comments.

The proposed development is within the allowable intensity that can be considered under the SMU-6 Future Land Use category. The applicant's request indicates a total combined 105,610 square feet of non-residential use. SMU-6 Future Land Use allows the property to be developed with up to 76 dwelling units or 139,392 square feet of non-residential use.

The proposed rezoning is compatible with Future Land Use Element (FLUE) Policy 1.4 which refers to compatibility with the surrounding neighborhood and uses. The policy defines compatibility as the characteristics of different uses or activities or design which allow them to be located near or adjacent to each other in harmony. Some elements affecting compatibility include the following: height, scale, mass and bulk of structures, pedestrian or vehicular traffic, circulation, access and parking impacts, landscaping, lighting, noise, odor, and architecture. Compatibility does not mean "the same as." Rather, it refers to the sensitivity of development proposals in maintaining the character of existing development.

There is an existing church on the north parcel which is considered a residential support use. The proposed mini warehouse is located on the south parcel, which abuts single-family residential homes to the southeast and east. Directly south of the property is vacant parcel designated with a Future Land Use category of SMU-6, which indicates that the property could be developed with residential as well. The site plan dated May 11, 2023 shows a 660-seat church located on the northern portion of the PD site plan. The site plan also depicts seven (7) self-storage buildings between 90-170 feet in length located north and south of the 500-foot-long self-storage building for a total of eight (8) self-storage buildings on the site. The south building has an approximate distance of 50-feet to the southern property boundary line. To the south is also a retention area that is approximately 30 feet wide and is followed by a 20-foot setback. Located to the far eastern boundary of the property is a 3,780 square foot self-storage building adjacent to single-family residential use. The building is approximately 30 feet to east property boundary. An 1,840 square foot office building is also shown on the far west property boundary.

The applicant has submitted a narrative dated March 28, 2023, with proposed mitigation techniques. The applicant is proposing to restrict the height of the commercial buildings to one story and establish the placement of the retention pond along the southern property boundary. On April 19, 2023, the applicant proposed to save the existing vegetation located to the east property boundary to help buffer and screen the non-residential use from offsite view on the adjacent single-family uses.

The applicant's site plan, as described above, and the applicant's mitigation techniques are accepted as a step in the right direction towards achieving compatibility. Therefore, the current request and the site plan's current condition is comparable or consistent with the surrounding development patterns. Further, to the east of 27th street is a commercial building approximately 250 feet in length, and to the west of 24th Street is a commercial building showing a length of 130 feet. The applicant's proposed buildings are larger than what is typically observed in the area. However, they are proposing dense vegetation to help with mitigation.

Therefore, the proposed development is compatible with the surrounding uses and meets the intent of FLUE Policy 1.4, FLUE Objective 16 or FLUE Policies 16.1, 16.2, 16.3, 16.5 and 16.10 regarding compatibility, complementary uses, and the need to protect existing neighborhoods and communities and those that will emerge in the future. The rezoning does protect existing neighborhoods as the proposed mini warehouse is at least 30 feet away with dense vegetation from single-family use.

The property is subject to Commercial Locational Criteria pursuant to FLUE Policy 22.2. The nearest qualifying intersection is 24th Street and College Avenue. For purposes of Commercial Locational Criteria, College Avenue is a 4-lane roadway and 24th Street SE is

a 2-lane roadway. The maximum building square footage permitted for neighborhood serving commercial uses per quadrant within 900 feet of a 2 and 4 lane roadway intersection is 150,000 square feet for the SMU-6 Future Land Use category. The property occupies the entire southeast quadrant of the intersection and is within the required is 900 feet of the intersection. Therefore, the subject site meets Commercial Locational Criteria.

The property is within the Ruskin Community Plan and SouthShore Areawide Systems Plan. The property is in Area 3 - Central Ruskin. Goal 2 of the Ruskin Plan states to provide opportunities for business growth and jobs and to ensure there are land areas zoned for office and light industrial development. Goal 2 also supports the promotion of commercial development at a scale and design that fits the community's character. The property is also within the SouthShore Areawide Systems Community Plan. The SouthShore Community Plan encourages recognizing and implementing preferred development patterns as identified in community plans. The proposed development is compatible with the surrounding development pattern. The proposed buildings are comparable or consistent to building mass or scale within the area. The proposed development is consistent with the Ruskin Community Plan and the SouthShore Areawide Systems Plan.

Recommendation

Based upon the above considerations, the Planning Commission staff finds the proposed Planned Development **CONSISTENT** with the *Unincorporated Hillsborough County Comprehensive Plan*.

HILLSBOROUGH COUNTY **FUTURE LAND USE**

RZ PD 22-0648

<all other values>

CONTINUED DENIED WITHDRAWN

PENDING

Tampa Service Urban Service

AGRICULTURAL/MINING-1/20 (.25 FAR) wam.NATURAL.LULC_Wet_Poly

Jurisdiction Boundary

County Boundary

AGRICULTURAL-1/10 (.25 FAR)

PEC PLANNED ENVIRONMENTAL COMMUNITY-1/2 (.25 FAR)

AGRICULTURAL ESTATE-1/2.5 (.25 FAR)

RESIDENTIAL-1 (.25 FAR) RESIDENTIAL-2 (.25 FAR)

RESIDENTIAL PLANNED-2 (.35 FAR)

RESIDENTIAL-4 (.25 FAR)

RESIDENTIAL-6 (.25 FAR)

RESIDENTIAL-9 (.35 FAR)

RESIDENTIAL-12 (.35 FAR)

RESIDENTIAL-16 (.35 FAR)

RESIDENTIAL-20 (.35 FAR)

RESIDENTIAL-35 (1.0 FAR)

NEIGHBORHOOD MIXED USE-4 (3) (.35 FAR)

COMMUNITY MIXED USE-12 (.50 FAR) SUBURBAN MIXED USE-6 (.35 FAR)

REGIONAL MIXED USE-35 (2.0 FAR) URBAN MIXED USE-20 (1.0 FAR)

RESEARCH CORPORATE PARK (1.0 FAR)

ENERGY INDUSTRIAL PARK (.50 FAR USES OTHER THAN RETAIL, .25 FAR RETAIL/COMMERCE)

LIGHT INDUSTRIAL PLANNED (.50 FAR)

LIGHT INDUSTRIAL (:50 FAR)

HEAVY INDUSTRIAL (.50 FAR) NATURAL PRESERVATION PUBLIC/QUASI-PUBLIC

WIMAUMA VILLAGE RESIDENTIAL-2 (.25 FAR)

CITRUS PARK VILLAGE



1,100

Map Printed from Rezoning System: 4/1/2022 Author: Beverly F. Daniels

Fle: G:/RezoningSystem/MapPI



< THIS PAGE WAS INTENTIONALLY LEFT BLANK >	
< THIS PAGE WAS INTENTIONALLY LEFT BLANK >	