

#### **STAFF REPORT**

SUBJECT:	PRS 21-0076	PLANNING AREA:	Thonotosassa
<b>REQUEST:</b>	Minor Modification to an Approved PD	SECTOR:	Central
<b>APPLICANT:</b>	LIV Development		
Existing Zoning: PD 20-0107		Comp Plan Categ	gory: SMU-6



-- Prepared: 12/23/2020

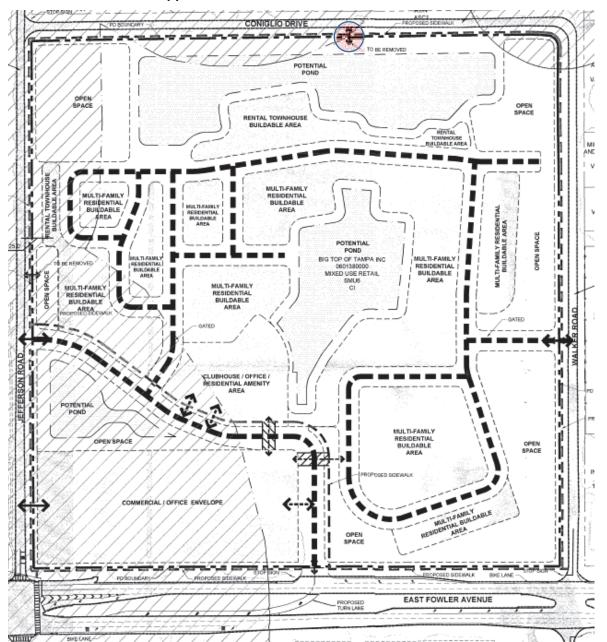
#### **Application Review Summary and Recommendation**

#### 1.0 Summary

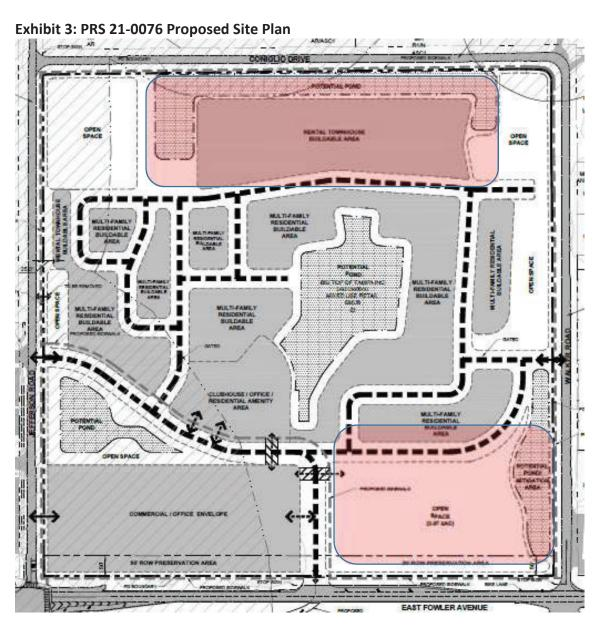
#### 1.1 Project Narrative

The applicant is requesting a Minor Modification to the approved Planned Development 20-0107 which is a mixed-use development approved for 278 Multi-Family Apartments and 14 Rental Townhomes. The project is also approved for 22,000 sf of non-residential development allowing CG and BPO uses. The applicant is proposing adjustments to the location of building envelopes and no changes to the conditions of approval.

Exhibit 2: PD 20-0107 Approved Site Plan



The applicant seeks to modify the general site plan for the project by repositioning the rental townhome buildable area closer to the northern boundary of the project. The applicant also seeks approval to remove one building envelope approved for multi-family residential uses in the southeast corner of the project adjacent to East Fowler Avenue. This change will not affect the number of residential units to be constructed for the project. The areas where changes are proposed for the site plan are shaded in red in **Exhibit 3** below. The applicant states the building layout relocation is a result of floodplain mitigation analysis, additional pond requirements and the shifting of the development 50-feet to the north due to a previously undiscovered 50-foot right of way preservation area requirement along Fowler Avenue. The applicant is also removing from the plan an existing access point on the northern boundary of the project (See **Exhibit 2**).



BOCC MEETING DATE: January 12, 2021 CASE REVIEWER: Steve Beachy, AICP

The repositioning of the residential buildable area as highlighted in red on the southeast center of the project creates an approximate 3-acre tract of land that is of sufficient size to be developable in the future. The applicant has designated this area as "Open Space" on the plan and has indicated they have no plans for development of this tract of land at this time. If the subject application is approved, the property owner would be required to seek approval to modify the tract from its proposed designation as open space.

#### 1.2 Compliance Overview with Codes and Technical Manuals

The applicant requests no new PD variations from the routine site development requirements found in LDC Part 6.07.00, Fences and Walls Requirements, LDC Part 6.05.00, Parking and Loading, or LDC Part 6.06.00, Landscaping, Irrigation and Buffering.

#### 1.3 Analysis of Recommended Conditions

The existing conditions will remain unchanged the total number of units and commercial square footage approved for the project will remain the same.

#### 1.4 Compatibility

Staff finds the proposed modifications to the approved Planned Development to be compatible with the surrounding area. The building footprint for the rental townhomes, while closer to the northern boundary of the PD, will still be separated from the single- family homes to the north by Coniglio Drive (ROW approximately 60') and a potential retention pond as shown on the plan.

The repositioning the building envelopes will not change the number of residential units proposed for the project and the impact the surrounding area will be unchanged.

#### 1.5 Agency Comments

No agencies have reviewed the request or provided comments.

#### 1.6 Exhibits

Exhibit 1: Aerial Map

Exhibit 2: PD 20-0107 Approved Site Plan Detail Exhibit 3: PRS 21-0076 Proposed Site Plan Detail

Exhibit 4: PD 20-0107 Approved Site Plan

Exhibit 5: Proposed General Development Plan

Exhibit 6: Intermediate Zoning Map

#### 2.0 Recommendation

Staff recommends is for support of the application.

BOCC MEETING DATE: January 12, 2021 CASE REVIEWER: Steve Beachy, AICP

#### **RECOMMENDED CONDITIONS**

APPROVAL - Approval of the request, subject to the conditions listed below, is based on the revised general site plan submitted January 2 December 22, 2020.

1. The project shall be developed with a mix of uses as follows:

Up to 292 Multi-Family residential comprised of: 276 multi-family residential units, and

14 rental townhomes,

Up to 22,000 square feet of Non-Residential Uses comprised of

17,000 square feet of Commercial Uses, and

5,000 square feet of Office Uses

2. The Multi-Family Uses shall be developed in accordance with RMC-20 development standards with the exception that the maximum height is limited to 60 feet for Multi-Family structures and 35 feet for Rental Townhome structures.

3. The Commercial/Office Uses shall be developed in accordance with CG development standards.

- 4. The Commercial/Office portion of this development will be required to meet the 30-foot front yard setback requirement on the eastern, southern, and western frontages.
- 5. Notwithstanding anything herein or shown on the PD site plan to the contrary, bicycle and pedestrian access may be permitted anywhere along the PD boundaries.
- 6. Notwithstanding anything shown on the site plan, the applicant is required to meet Hillsborough County Land Development Code (LDC) Section 6 "Design standards and Improvements Requirements", interconnectivity requirements and Hillsborough County Transportation Technical Manual (TTM) for all cross access, parking and driveway dimension requirements.
- 7. The applicant shall construct 5' sidewalks along all property frontages and connect such external sidewalks to the all internal buildings in addition to pedestrian and vehicular connectivity between the residential buildings to the commercial buildings.
- 8. Jefferson Road shall be restricted to southbound only from the northern access to Fowler Avenue.
- 9. The developer shall construct a northbound left turn lane on Walker Road entering the project site.
- 10. Access to the site is proposed as following:
  - Right in, Right out, Left in On Fowler Avenue subject to change by FDOT which has jurisdiction over Fowler.
  - Two access points on Jefferson Road. The southern access point will be left in and left out. The northern access point will be left in, left out and right out.
  - One Full Access to Walker Road.

BOCC MEETING DATE: January 12, 2021 CASE REVIEWER: Steve Beachy, AICP

- 11. Jefferson Road is substandard, the developer shall construct Jefferson Rd consistent with the Design Exception approved by the County Engineer (on January 9, 2020). The following deviations authorized in this design exception include:
  - Two southbound 11-foot wide travel lanes instead of 12 foot lanes;
  - No paved shoulders instead of the 8 foot shoulder with 5ft pavement. Due to the very limited ROW, the owner does not have jurisdiction to the west side of Jefferson rd and the Florida Greenbook allows the removed of full paved shoulder for local roads.
  - 5 foot sidewalk on the east side of Jefferson road
  - Type "F" curb on both sides of the road.
- 12. Walker Road is substandard, and the developer shall construct Walker Road consistent with the Design Exception approved by the County Engineer (on January 9, 2020). The following deviations authorized in this design exception include:
  - Walker Rd ROW is 60 feet wide, the developer shall convey a minimum of 18 foot of additional ROW along the west side for access improvements.
  - Two 10-foot wide travel lanes instead of 12 foot lanes;
  - A 10 foot northbound left turn lane entering the project driveway.
  - 6 foot unpaved shoulders instead of 8 foot shoulder with 5' paved shoulders
  - 5 foot sidewalk on along the west side of walker Rd connecting to sidewalk on Fowler Ave.
- 13. The planting of required trees shall be sensitive to overhead electric utility lines. Trees that exceed a mature, overall height of 20 feet shall not be planted within 30 feet of an existing or proposed overhead electric utility line.
- 14. Approval of this petition by Hillsborough County does not constitute a guarantee that Natural Resources approvals/permits necessary for the development as proposed will be issued, does not itself serve to justify any impacts to trees, natural plant communities or wildlife habitat, and does not grant any implied or vested right to environmental approvals.
- 15. The construction and location of any proposed environmental impacts are not approved by this review, but shall be considered by Natural Resources staff through the site and subdivision development plan process pursuant to the Land Development Code (LDC).
- 16. Final design of buildings, stormwater retention areas, and ingress/egresses are subject to change pending formal agency jurisdictional determinations of wetland and other surface water boundaries and approval by the appropriate regulatory agencies.
- 17. If the notes and/or graphic on the site plan are in conflict with specific zoning conditions and/or the Land Development Code (LDC) regulations, the more restrictive regulation shall apply, unless specifically conditioned otherwise. References to development standards of the LDC in the above stated conditions shall be interpreted as the regulations in effect at the time of preliminary site plan/plat approval.
- 18. The Development of the project shall proceed in strict accordance with the terms and conditions

BOCC MEETING DATE: January 12, 2021 CASE REVIEWER: Steve Beachy, AICP

contained in the Development Order, the General Site Plan, the land use conditions contained herein, and all applicable rules, regulations, and ordinances of Hillsborough County.

Staff's Recommendation: Approvable, Subject to Conditions

Zoning

Administrator

Sign-off: Wed Dec 23 2020 09:08:30

HILLSBOROLIGH COUNTY FLORIDA ZONING REQUEST: \_ PD to PD RZ-PD 20-0107 PETITION FILE NUMBER: \_ ZHM HEARING DATE: January 21, 2020 BOCC MEETING DATE: \_\_ March 10, 2020 This is to certify that this Site Development Plan has been reviewed by the Board of County Commissioners and the following action taken: X APPROVED WITH CONDITIONS AS NOTED: and attached to TO Mil CHAIRMAN, BOARD OF COUNTY COMMISSIONERS DATE Transmok Dit ATTEST: DEPUTY CLERK DATE PAT FRANK CLERK OF THE CIRCUIT COURT BOARD OF COUNTY COMMISSIONERS HILLSBOROUGH COUNTY FLORIDA DOCUMENT NO. 2001

FINAL CONDITIONS OF APPROVAL

PETITION NUMBER: MEETING DATE: DATE TYPED: RZ-PD 20-0107 March 10, 2020 March 10, 2020

- Jefferson Road is substandard, the developer shall construct Jefferson Rd consistent with the Design Exception approved by the County Engineer (on January 9, 2020). The following deviations authorized in this design ex

  - Two southbound 11-foot wide travel lanes instead of 12 foot lanes;

    No paved shoulders instead of the 8 foot shoulder with 5ft pavement. Due to the very limited ROW, the owner does not have jurisdiction to the west side of Jefferson rd and the Florida Greenbook allows the removed of full paved shoulder for local roads.

    5 foot sidewalk on the east side of Jefferson road

    Type "F" curb on both sides of the road.
- Walker Road is substandard, and the developer shall construct Walker Road consistent with the Design Exception approved by the County Engineer (on January 9, 2020). The following deviations authorized in this design exception include:
  - Walker Rd ROW is 60 feet wide, the developer shall convey a minimum of 18 foot of additional ROW along the west side for access improvements. Two 10-foot wide travel lanes instead of 12 foot lanes;
    A 10 foot northbound left turn lane entering the project driveway.
    6 foot unpraved shoulders instead of 5 foot shoulder with 5 'paved shoulders
    5 foot sidewalk on along the west side of walker Rd connecting to sidewalk on Fowler Ave.
- The planting of required trees shall be sensitive to overhead electric utility lines. Trees that exceed mature, overall height of 20 feet shall not be planted within 30 feet of an existing or proposed overhea electric utility line.
- Approval of this petition by Hillsborough County does not constitute a guarantee that Natural Resources approvals/permits necessary for the development as proposed will be issued, does not itself serve to justify any impacts to trees, natural plant communities or wildlife habitat, and does not grant any implied or vested right to environmental approvals. 14
- The construction and location of any proposed environmental impacts are not approved by this review, but shall be considered by Natural Resources staff through the site and subdivision development plan process pursuant to the Land Development Code (LDC).
- Final design of buildings, stormwater retention areas, and ingress/egresses are subject to change pending formal agency jurisdictional determinations of wetland and other surface water boundaries and approval by the appropriate regulatory agencies.
- If the notes and/or graphic on the site plan are in conflict with specific zoning conditions and/or the Land Development Code (LDC) regulations, the more restrictive regulation shall apply, unless specifically conditioned otherwise. References to development standards of the LDC in the above stated conditions shall be interpreted as the regulations in effect at the time of preliminary site plansflat
- The Development of the project shall proceed in strict accordance with the terms and conditions contained in the Development Order, the General Site Plan, the land use conditions contained herein, and all applicable rules, regulations, and ordinances of Hillsborough County.

PETITION NUMBER: RZ-PD 20-0107 March 10, 2020 March 10, 2020 FINAL CONDITIONS OF APPROVAL MEETING DATE: DATE TYPED:

Approval of the request, subject to the conditions listed, is based on the revised general site plan submitted

The project shall be developed with a mix of uses as follows:

Up to 292 Multi-Family residential comprised of: 276 multi-family residential units, and 14 rental townhomes,

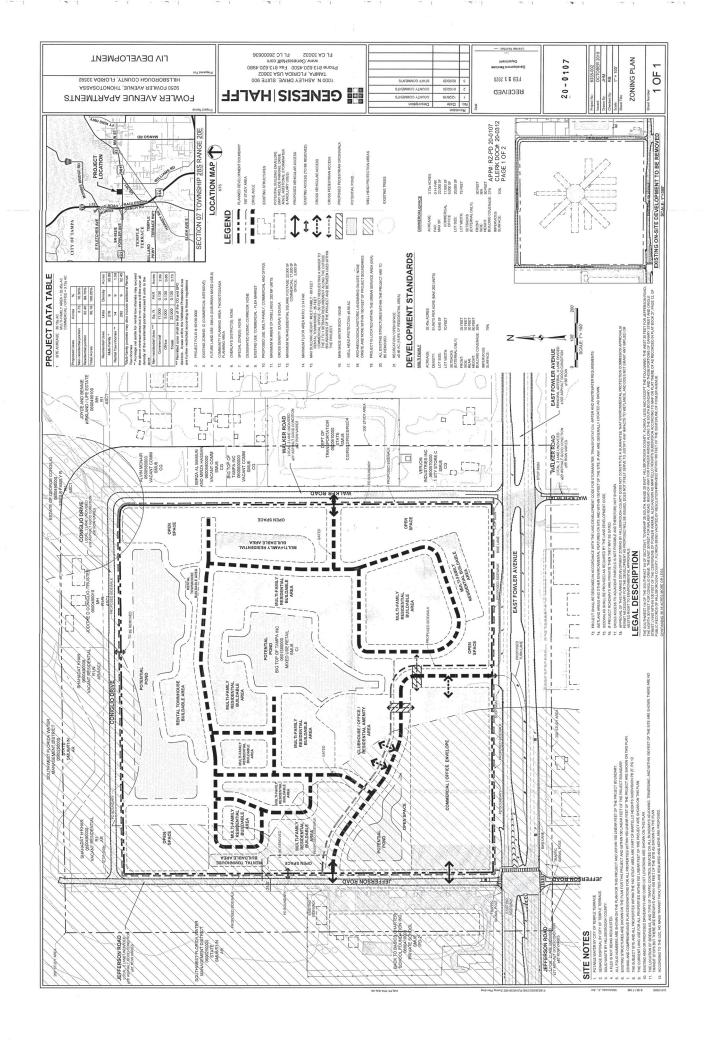
Up to 22,000 square feet of Non-Residential Uses comprised of 17,000 square feet of Commercial Uses, and 5,000 square feet of Office Uses

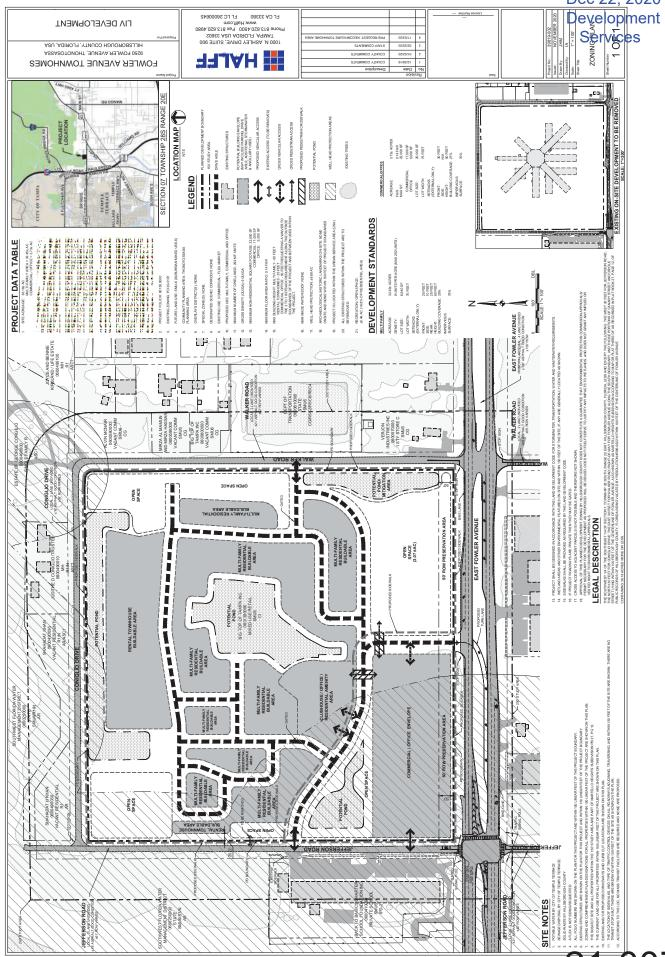
- The Multi-Family Uses shall be developed in accordance with RMC-20 development standards with the exception that the maximum height is limited to 60 feet for Multi-Family structures and 35 feet for Rental Townhome structures.
- The Commercial/Office Uses shall be developed in accordance with CG development standards.
- The Commercial/Office portion of this development will be required to meet the 30 foot front yard setback requirement on the eastern, southern, and western and northern frontages.
- Notwithstanding anything herein or shown on the PD site plan to the contrary, bicycle and pedestrian access may be permitted anywhere along the PD boundaries.
- Notwithstanding anything shown on the site plan, the applicant is required to meet Hillsborough County Land Development Code (LDC) Section 6 "Design standards and Improvements Requirements", interconnectivity requirements and Hillsborough County Transportation Technical Manual (TTM) for all cross access, parking and driveway dimension requirements.
- The applicant shall construct 5' sidewalks along all property frontages and connect such external sidewalks to the all internal buildings in addition to pedestrian and vehicular connectivity between the residential buildings to the commercial buildings.
- on Road shall be restricted to southbound only from the northern access to Fowler Avenue.
- The developer shall construct a northbound left turn lane on Walker Road entering the project site.
- Access to the site is proposed as following:
  - Right in, Right out, Left in On Fowler Avenue subject to change by FDOT which has risdiction over Fowler
  - Julianation over rowier.

    Two access points on Jefferson Road. The southern access point will be left in and left out. The northern access point will be left in, left out and right out.

    One Full Access to Walker Road.

Page 1 of 2





21-0076



# Immediate Aerial Zoning Map

Folio: 60138.0000

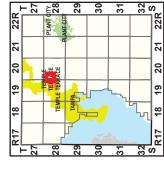
PRS 21-0076

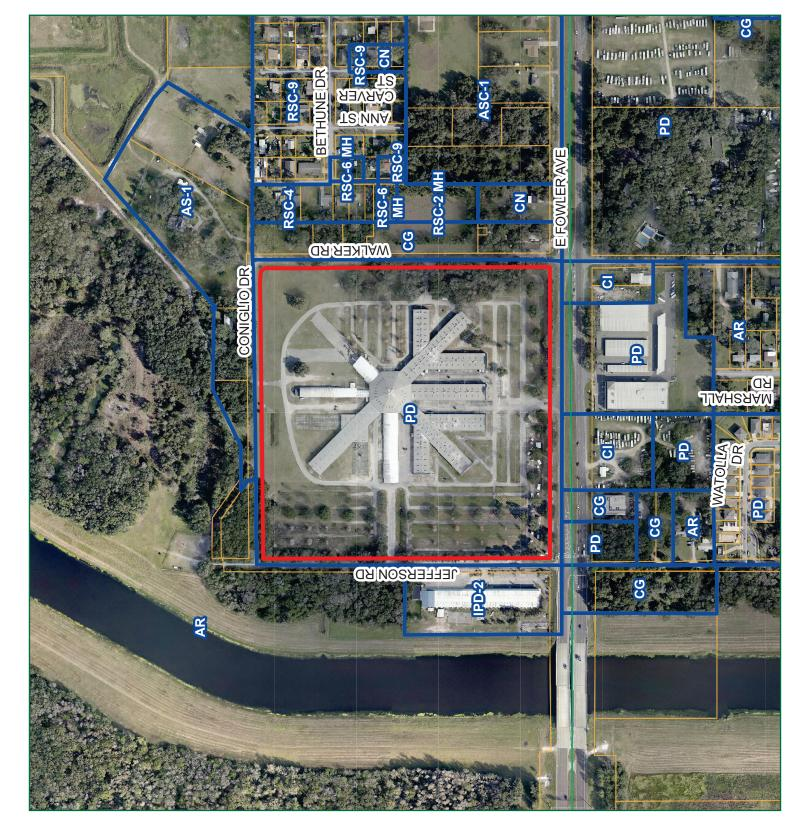
Application Site

Zoning Boundary Parcels



STR: 7-28-20





< THIS PAGE WAS INTENTIONALLY LEFT BLANK >	
< THIS PAGE WAS INTENTIONALLY LEFT BLANK >	

### CURRENTLY APPROVED

< THIS PAGE WAS INTENTIONALLY LEFT BLANK >	
< THIS PAGE WAS INTENTIONALLY LEFT BLANK >	



#### **DEVELOPMENT SERVICES**

PO Box 1110 Tampa, FL 33601-1110

March 10, 2020

BOARD OF COUNTY COMMISSIONERS

Ken Hagan Pat Kemp Lesley "Les" Miller, Jr. Sandra L. Murman Kimberly Overman Mariella Smith Stacy R. White

COUNTY ADMINISTRATOR
Michael S. Merrill

COUNTY ATTORNEY

Christine M. Beck

INTERNAL AUDITOR

Peggy Caskey

**DEPUTY COUNTY ADMINISTRATOR** 

Lucia E. Garsys

RE: RZ-PD 20-0107 LIV Development 9250 E. Fowler Ave./60138.0000

Kevin Mineer, AICP Genesis Halff 1000 N. Ashley Dr., Ste. 900 Tampa, FL 33602

Dear Applicant:

At the regularly scheduled Land Use public meeting on March 10, 2020, the Board of County Commissioners approved your request for rezoning the tract of land described in your application from CI (Commercial, Intensive) to PD (Planned Development) with the attached conditions. Please keep this letter for your records.

If you have any questions regarding your petition or the public meeting, please feel free to contact Brian Grady at 813-276-8343 or by email at GradyB@HCFLGov.net.

Sincerely,

Joseph Moreda, AICP Zoning Administrator

JM/mn Attachment

PETITION NUMBER: MEETING DATE: DATE TYPED: RZ-PD 20-0107 March 10, 2020 March 10, 2020

Approval of the request, subject to the conditions listed, is based on the revised general site plan submitted January 2, 202019.

1. The project shall be developed with a mix of uses as follows:

Up to 292 Multi-Family residential comprised of: 276 multi-family residential units, and 14 rental townhomes,

Up to 22,000 square feet of Non-Residential Uses comprised of: 17,000 square feet of Commercial Uses, and 5,000 square feet of Office Uses

- 2. The Multi-Family Uses shall be developed in accordance with RMC-20 development standards with the exception that the maximum height is limited to 60 feet for Multi-Family structures and 35 feet for Rental Townhome structures.
- 3. The Commercial/Office Uses shall be developed in accordance with CG development standards.
- 4. The Commercial/Office portion of this development will be required to meet the 30 foot front yard setback requirement on the eastern, southern, and western and northern frontages.
- 5. Notwithstanding anything herein or shown on the PD site plan to the contrary, bicycle and pedestrian access may be permitted anywhere along the PD boundaries.
- 6. Notwithstanding anything shown on the site plan, the applicant is required to meet Hillsborough County Land Development Code (LDC) Section 6 "Design standards and Improvements Requirements", interconnectivity requirements and Hillsborough County Transportation Technical Manual (TTM) for all cross access, parking and driveway dimension requirements.
- 7. The applicant shall construct 5' sidewalks along all property frontages and connect such external sidewalks to the all internal buildings in addition to pedestrian and vehicular connectivity between the residential buildings to the commercial buildings.
- 8. Jefferson Road shall be restricted to southbound only from the northern access to Fowler Avenue.
- 9. The developer shall construct a northbound left turn lane on Walker Road entering the project site.
- 10. Access to the site is proposed as following:
  - Right in, Right out, Left in On Fowler Avenue subject to change by FDOT which has jurisdiction over Fowler.
  - Two access points on Jefferson Road. The southern access point will be left in and left out. The northern access point will be left in, left out and right out.
  - One Full Access to Walker Road.

### FINAL CONDITIONS OF APPROVAL

PETITION NUMBER: MEETING DATE: DATE TYPED:

RZ-PD 20-0107 March 10, 2020 March 10, 2020

11. Jefferson Road is substandard, the developer shall construct Jefferson Rd consistent with the Design Exception approved by the County Engineer (on January 9, 2020). The following deviations authorized in this design exception include:

- Two southbound 11-foot wide travel lanes instead of 12 foot lanes;
- No paved shoulders instead of the 8 foot shoulder with 5ft pavement. Due to the very limited ROW, the owner does not have jurisdiction to the west side of Jefferson rd and the Florida Greenbook allows the removed of full paved shoulder for local roads.
- 5 foot sidewalk on the east side of Jefferson road
- Type "F" curb on both sides of the road.
- 12. Walker Road is substandard, and the developer shall construct Walker Road consistent with the Design Exception approved by the County Engineer (on January 9, 2020). The following deviations authorized in this design exception include:
  - Walker Rd ROW is 60 feet wide, the developer shall convey a minimum of 18 foot of additional ROW along the west side for access improvements.
  - Two 10-foot wide travel lanes instead of 12 foot lanes;
  - A 10 foot northbound left turn lane entering the project driveway.
  - 6 foot unpaved shoulders instead of 8 foot shoulder with 5'paved shoulders
  - 5 foot sidewalk on along the west side of walker Rd connecting to sidewalk on Fowler Ave.
- 13. The planting of required trees shall be sensitive to overhead electric utility lines. Trees that exceed a mature, overall height of 20 feet shall not be planted within 30 feet of an existing or proposed overhead electric utility line.
- 14. Approval of this petition by Hillsborough County does not constitute a guarantee that Natural Resources approvals/permits necessary for the development as proposed will be issued, does not itself serve to justify any impacts to trees, natural plant communities or wildlife habitat, and does not grant any implied or vested right to environmental approvals.
- 15. The construction and location of any proposed environmental impacts are not approved by this review, but shall be considered by Natural Resources staff through the site and subdivision development plan process pursuant to the Land Development Code (LDC).
- 16. Final design of buildings, stormwater retention areas, and ingress/egresses are subject to change pending formal agency jurisdictional determinations of wetland and other surface water boundaries and approval by the appropriate regulatory agencies.
- 17. If the notes and/or graphic on the site plan are in conflict with specific zoning conditions and/or the Land Development Code (LDC) regulations, the more restrictive regulation shall apply, unless specifically conditioned otherwise. References to development standards of the LDC in the above stated conditions shall be interpreted as the regulations in effect at the time of preliminary site plan/plat approval.
- 18. The Development of the project shall proceed in strict accordance with the terms and conditions contained in the Development Order, the General Site Plan, the land use conditions contained herein, and all applicable rules, regulations, and ordinances of Hillsborough County.

< THIS PAGE WAS INTENTIONALLY LEFT BLANK >	
< THIS PAGE WAS INTENTIONALLY LEFT BLANK >	

## AGENCY COMMNENTS

< THIS PAGE WAS INTENTIONALLY LEFT BLANK >	
< THIS PAGE WAS INTENTIONALLY LEFT BLANK >	

#### AGENCY REVIEW COMMENT SHEET

TO: Zoning Technician, Development Services Department

REVIEWER: Sofia Garantiva, AICP, Senior Planner

PLANNING AREA/SECTOR: Thonotosassa (TH)

PETITION NO: PRS 21-0076

	This agency has no comments.
X	This agency has no objection.
	This agency has no objection, subject to the listed or attached conditions.
	This agency objects for the reasons set forth below.

#### PROJECT OVERVIEW AND CONCLUSIONS

The applicant is requesting a minor modification to PD 20-0107. The site is approved for 292 dwelling units (278 multifamily, 14 townhomes), 17,000 square feet of commercial and 5,000 square feet of office uses. The applicant is proposing to modify the site layout as a result from floodplain mitigation analysis and additional pond requirements. The applicant is also proposing to preserve 50 feet of right-of-way (labeled as "50' ROW Preservation Area" on the Site Plan) along Fowler Avenue and stated that it was a requirement from FDOT.

Fowler Avenue is shown on the Hillsborough County Corridor Preservation Plan as a future 6-lane roadway. County staff has previously stated that the right-of-way width for Fowler Avenue met the requirement for a 6-lane roadway. No comments from FDOT are included in the record and no PD&E Study for Fowler Avenue (indicating additional right-of-way is required) was found on FDOT District 7's website.

No other changes to the entitlements are being requested. As these changes will have no impact on the adjacent transportation network, Transportation Review Section staff has no objection to this request.

< THIS PAGE WAS INTENTIONALLY LEFT BLANK >	
< THIS PAGE WAS INTENTIONALLY LEFT BLANK >	