PD Modification Application	PRS 21-0800
Zoning Hearing Master Date:	N/A
BOCC Land Use Meeting Date:	July 20, 2021



Development Services Department

1.0 APPLICATION SUMMARY

Applicant:	David M. Mechanik, Esq.	CAUSEWAY BLVD
FLU Category:	RES-6	
Service Area:	Urban	
Site Acreage	8.55	
Community Plan Area:	Greater Palm River	
Overlay:	None	
Request	Minor Modification to PD 19-0092	

Existing Approvals:

Currently approved for 38 single-family lots with the following development standards: Minimum lot size of 3,500 sf (6,500 sf for lots along the northern and eastern PD boundaries); minimum lot width of 40 ft; minimum front yard setback of 20 ft; minimum side yard setback of 5'; and, minimum rear yard setback of 20 ft.

Proposed Modifications:

- Reduce the maximum number of lots from 38 to 32.
- Modify the site plan to show an enlarged stormwater pond (see Figure 1, Section 7.0).
- Modify the site plan to show the location of a pump station and access to the pump station.
- Reduce the front yard functioning as a side yard setback (western yard) for lots 1 and 5 from 20' to 5' (see Figure 2, Section 7.0).
- Reduce the front yard functioning as a side yard setback (eastern yard) for lot 4 from 20' to 5' (see Figure 2, Section 7.0).
- Reduce the front yard functioning as a side yard setback (northern yard) for lots 16, 17 and 18 from 20' to 5' (see Figure 2, Section 7.0).
- Reduce the front yard functioning as a side yard setback (southern yard) for lots 31 and 32 from 20' to 5' (see Figure 2, Section 7.0).
- Increase the maximum building coverage from 55% to 65% for all lots.

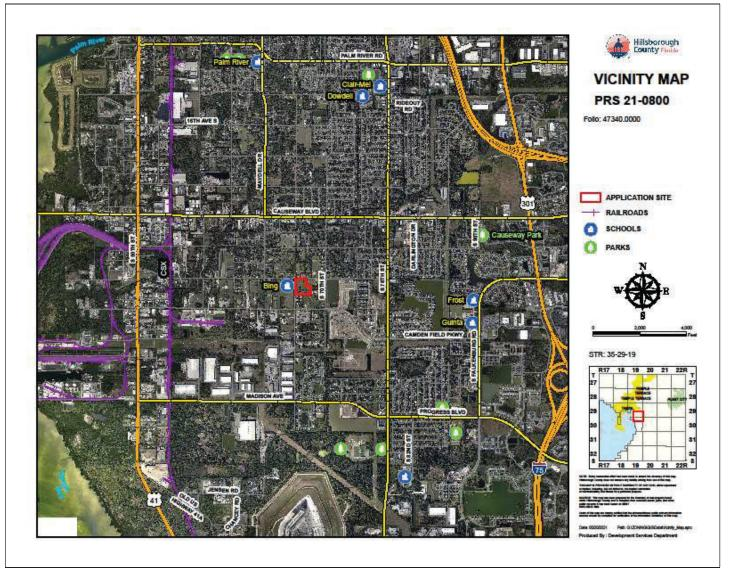
Additional Information:	
PD Variations	None
Waivers	None

Planning Commission Recommendation	Consistent
Development Services Department Recommendation	Approvable, subject to proposed conditions

APPLICATION NUMBER:	PRS 21-0800
ZHM HEARING DATE:	N/A
BOCC LUM MEETING DATE:	July 20, 2021

2.0 LAND USE MAP SET AND SUMMARY DATA

2.1 Vicinity Map



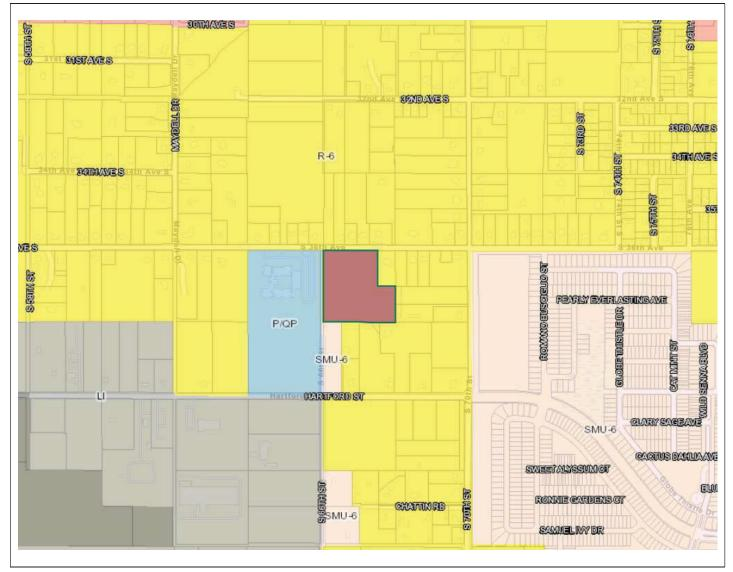
Context of Surrounding Area:

The site is located in an area developed with residential and residential support uses, south of the Causeway Boulevard corridor. Various lot sizes are present at both a suburban (RSC-6, RSC-3, RSC-9) and rural (AS-1 and ASC-1) scale. Not immediate to the site, but within the area, are manufacturing, industrial and intense commercial uses.

APPLICATION NUMBER:	PRS 21-0800
ZHM HEARING DATE:	N/A
BOCC LUM MEETING DATE:	July 20, 2021

2.0 LAND USE MAP SET AND SUMMARY DATA

2.2 Future Land Use Map



Future Land Use Category Description:

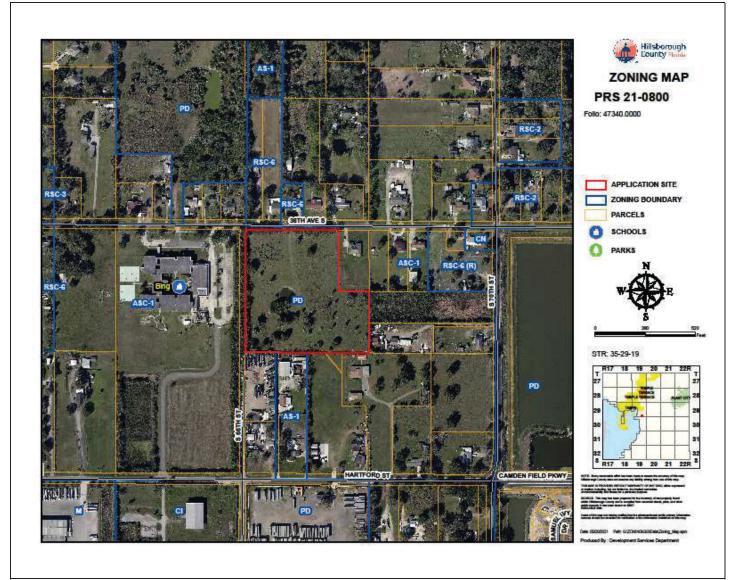
RES-6: Maximum density of 6 units per acre

Category permits for residential and suburban-scale neighborhood commercial, office uses, multi-purpose and mixed use projects. Non-residential uses are subject to locational criteria and compatibility polices of the Comprehensive Plan.

APPLICATION NUMBER:	PRS 21-0800
ZHM HEARING DATE:	N/A
BOCC LUM MEETING DATE:	July 20, 2021

2.0 LAND USE MAP SET AND SUMMARY DATA

2.3 Immediate Area Map

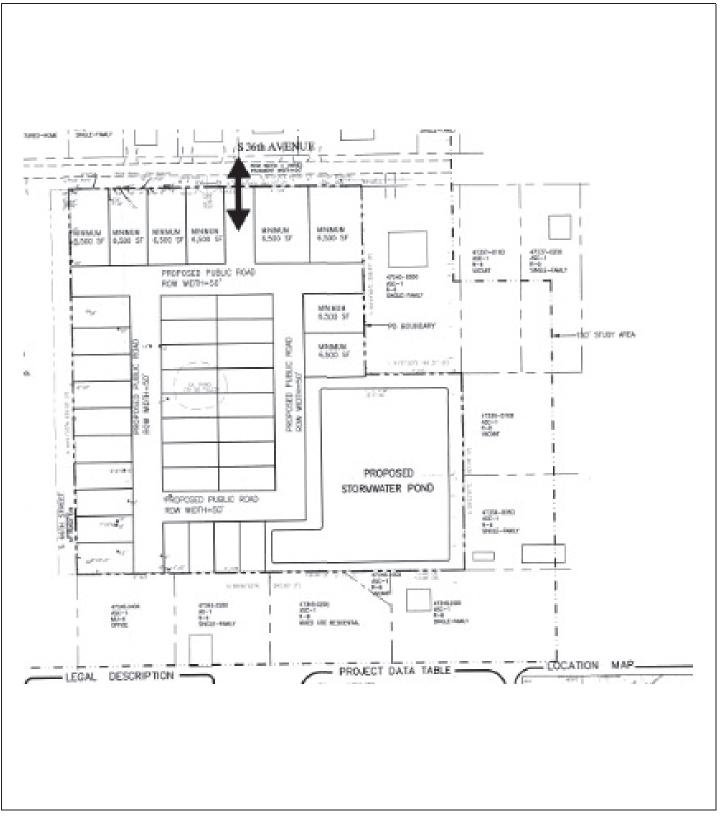


	Adjacent Zonings and Uses				
Location:	Zoning:	Future Land Use:	Density/F.A.R.	Permitted Use:	Existing Use:
North	RSC-6	RES-6	6 u/a	Single-Family residential	Single-Family residential
South	ASC-1 AS-1	SMU-6 RES-6	1 u/a	Single-Family residential	Single-Family residential
West	ASC-1	P/QP	1 u/a	Residential and public uses	Public elementary school and ROW
East	ASC-1	RES-6	1 u/a	Single-Family residential	Single-Family residential and vacant

APPLICATION NUMBER:	PRS 21-0800
ZHM HEARING DATE:	N/A
BOCC LUM MEETING DATE:	July 20, 2021

2.0 LAND USE MAP SET AND SUMMARY DATA


2.4 Existing Site Plan (Partial)



APPLICATION NUMBER:	PRS 21-0800
ZHM HEARING DATE:	N/A
BOCC LUM MEETING DATE:	July 20, 2021

2.0 LAND USE MAP SET AND SUMMARY DATA

2.5 Proposed Site Plan (Partial)



3.0 TRANSPORTATION SUMMARY (FULL TRANSPORTATION REPORT IN SECTION 9 OF STAFF REPORT)

Adjoining Roadways (check if applicable)				
Road Name Classification Current Conditions		Current Conditions	Select Future Improvements	
36 th Ave S.	County Local - Urban	2 Lanes ⊠ Substandard Road □Sufficient ROW Width	Corridor Preservation Plan Site Access Improvements Substandard Road Improvements	

Project Trip Generation 🗆 Not applicable for this request			
	Average Annual Daily Trips	A.M. Peak Hour Trips	P.M. Peak Hour Trips
Existing	359	28	38
Proposed	302	24	32
Difference (+/-)	(-) 57	(-) 4	(-) 6

*Trips reported are based on net new external trips unless otherwise noted.

Project Boundary	Primary Access	Additional Connectivity/Access	Cross Access	Finding
North	х	Vehicular & Pedestrian	None	Meets LDC
South		Vehicular & Pedestrian	None	Meets LDC
East		Vehicular & Pedestrian	None	MeetsLDC
West		Vehicular & Pedestrian	None	Meets LDC
Notes:		λ	(10

Design Exception/Administrative Variance.				
Road Name/Nature of Request	Туре	Finding		
36th Ave S./ Substandard Roadway	Design Exception	Previously Approved		
Notes:		•		

APPLICATION NUMBER:	PRS 21-0800	
ZHM HEARING DATE:	N/A	
BOCC LUM MEETING DATE:	July 20, 2021	Case Reviewer: Michelle Heinrich, AICP

4.0 ADDITIONAL SITE INFORMATION & AGENCY COMMENTS SUMMARY

INFORMATION/REVIEWING AGENCY	OBJECTIONS	CONDITIONS REQUESTED	ADDITIONAL INFORMATION/COMMENTS	
Environmental:		•		
Environmental Protection Commission	□ Yes □ N/A □ No	□ Yes □ No		
Natural Resources	□ Yes □ N/A □ No	□ Yes □ No		
Conservation & Environmental Lands Mgmt.	□ Yes □ N/A □ No	□ Yes □ No		
Check if Applicable:				
Wetlands/Other Surface Waters	Significant Wi	ldlife Habitat		
□ Use of Environmentally Sensitive Land Credit	🗆 Coastal High F	lazard Area		
Wellhead Protection Area	Urban/Suburban/Rural Scenic Corridor			
□ Surface Water Resource Protection Area	□ Adjacent to ELAPP property			
Potable Water Wellfield Protection Area	□ Other			
Public Facilities:				
 Transportation □ Design Exception Requested ⊠ Off-site Improvements Required 	□ Yes ⊠ No □ N/A	⊠ Yes □ No		
Utilities Service Area/ Water & Wastewater				
□Urban 🛛 City of Tampa	□ Yes ⊠ No	□ Yes ⊠ No		
□Rural □ City of Temple Terrace				
Hillsborough County School Board				
Adequate □ K-5 □6-8 □9-12 ⊠N/A	□ Yes	□ Yes		
Inadequate	□ No	□ No		
Impact/Mobility Fees				
Comprehensive Plan:				
Planning Commission			No objection to	
Meets Locational Criteria N/A	□ Inconsistent ⊠ Consistent	□ Yes	noncompliance with	
Locational Criteria Waiver Requested	\square N/A	🛛 No	minimum density	
□ Minimum Density Met □ N/A			Comprehensive Plan Policy.	

5.0 IMPLEMENTATION RECOMMENDATION

5.1 Compatibility

The proposed setback changes are internal to the site and do not impact external compability. The stormwater pond enlargement removes lots previously on the south and east sides of the site. Lastly, the number of units is propsed to be reduced, rather than increased, which will reduce the density of the overall project.

5.2 Recommendation

The reduced setback accommodates a corner lot, specifically the front yards functioning as side yards. The applicant has agreed to adhere to larger setbacks on said frontages for garages to avoid vehicle driveway parking over sidewalk areas.

The proposed reduction in lots to 32 will not meet the Comprehensive Plan minimum density requirement for projects in the Urban Service Area at a FLU category of 4 units/acre or greater; however, the enlarged pond is necessary to meet stormwater requirements, which is causing the unit reduction.

6.0 PROPOSED CONDITIONS

Prior to Plan Certification:

- 1. Add roadway information consistent with the Development Review Procedures Manual for S. 36th Ave., specifically: roadway functional class, number of lanes, right of way width and pavement conditions.
- 2. Add access arrows to the proposed subdivision public road stubouts to indicate future access.

Approval of the request, subject to the conditions listed below, is based on the general site plan submitted June 9, 2021.

- 1. Development of the project shall be limited to a maximum of <u>38</u> <u>36</u> single-family residential dwelling units.
- 2. Lots shall be developed according to the following development standards:

Minimum lot size:	3,500 square feet *
Minimum lot width:	40 feet *
Front Yard Setback:	20 feet
Front Yard Functioning as a Side Yard Setback (Corner Lot):	<u>5 feet**</u>
Side Yard Setback:	5 feet
Rear Yard Setback:	20 feet
Maximum Building Coverage:	55<u>65</u>% Maximum
Building Height:	35 feet, 2 stories
*Lots along the northern and eastern PD boundary shall have	ve a minimum lot size of 6,500 square feet and
minimum lot width of 65 feet.	
** Garages accessed from the Front Yard Functioning as a Side	Yard shall be set back a minimum of 15 feet.

- <u>A Public Pump Station shall be permitted on Lot 1 (as depicted on the general site plan).</u>
- <u>34</u>. Buffer and screening shall be in accordance with LDC Section 6.06.06.
- 4<u>5</u>. As 36th Ave South is a substandard collector roadway, the developer will be required to make certain improvements to 36th Ave South consistent with the Design Exception approved by the County Engineer (dated February 26, 2019), including:
 - a. The developer shall construct 6-foot wide stabilized shoulders along both sides of 36th Ave. South, along the project's frontage.
 - b. The developer shall regrade the ditches along 36th Ave south.
 - c. The developer shall construct a minimum 5-foot wide sidewalk along the south side of 36th Ave. South project frontage.
- <u>56</u>. Notwithstanding anything herein or shown on the PD site plan to the contrary, bicycle and pedestrian access may be permitted anywhere along the northern, eastern and southern PD boundaries.
- 67. Approval of this zoning petition by Hillsborough County does not constitute a guarantee that the Environmental Protection Commission of Hillsborough County (EPC) approvals/permits necessary for the development as proposed will be issued, does not itself serve to justify any impact to wetlands, and does not grant any implied or vested right to environmental approvals.

- 78. The construction and location of any proposed wetland impacts are not approved by this rezoning, but shall be reviewed by EPC staff under separate application pursuant to the EPC Wetlands rule detailed in Chapter 1-11, Rules of the EPC, (Chapter 1-11) to determine whether such impacts are necessary to accomplish reasonable use of the subject property.
- 89. Prior to the issuance of any building or land alteration permits or other development, the approved wetland/other surface water (OSW) line must be incorporated into the site plan. The wetland/OSW line must appear on all site plans, labeled as "EPC Wetland Line", and the wetland must be labeled as "Wetland Conservation Area" pursuant to the Hillsborough County Land Development Code (LDC).
- <u>910</u>. Final design of buildings, stormwater retention areas, and ingress/egresses are subject to change pending formal agency jurisdictional determinations of wetland and other surface water boundaries and approval by the appropriate regulatory agencies.
- <u>1011</u>. If the notes and/or graphics on the site plan are in conflict with specific zoning conditions and/or the Land Development Code (LDC) regulations, the more restrictive regulation shall apply, unless specifically conditioned otherwise. References to development standards of the LDC in the above stated conditions shall be interpreted as regulations in effect at the time of preliminary plan/plat approval.
- 1112. The Development of the project shall proceed in strict accordance with the terms and conditions contained in the Development Order, the General Site Plan, the land use conditions contained herein, and all applicable rules, regulations, and ordinances of Hillsborough County.

APPLICATION NUMBER:	PRS 21-0800
ZHM HEARING DATE:	N/A
BOCC LUM MEETING DATE:	July 20, 2021

1.1 SITE, SUBDIVISION AND BUILDING CONSTRUCTION IN ACCORDNACE WITH HILLSBOROGUH COUNTY SITE DEVELOPMENT PLAN & BUILDING REVIEW AND APPROVAL.

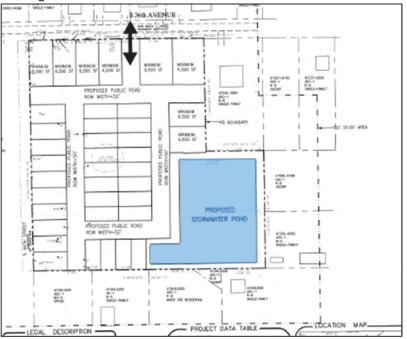
Approval of this re-zoning petition by Hillsborough County does not constitute a guarantee that the project will receive approvals/permits necessary for site development as proposed will be issued, nor does it imply that other required permits needed for site development or building construction are being waived or otherwise approved. The project will be required to comply with the Site Development Plan Review approval process in addition to obtain all necessary building permits for on-site structures.

Zoning Administrator Sign Off:	J. Brian Grady Fri Jul 2 2021 11:22:45
--------------------------------	---

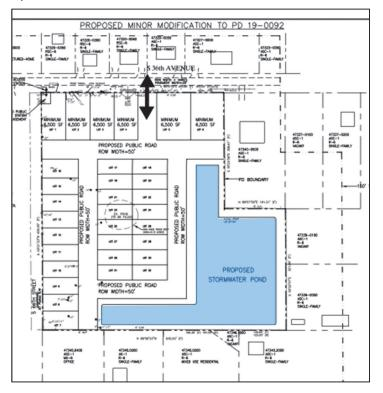
7.0 ADDITIONAL INFORMATION

Figure 1: Stormwater Pond



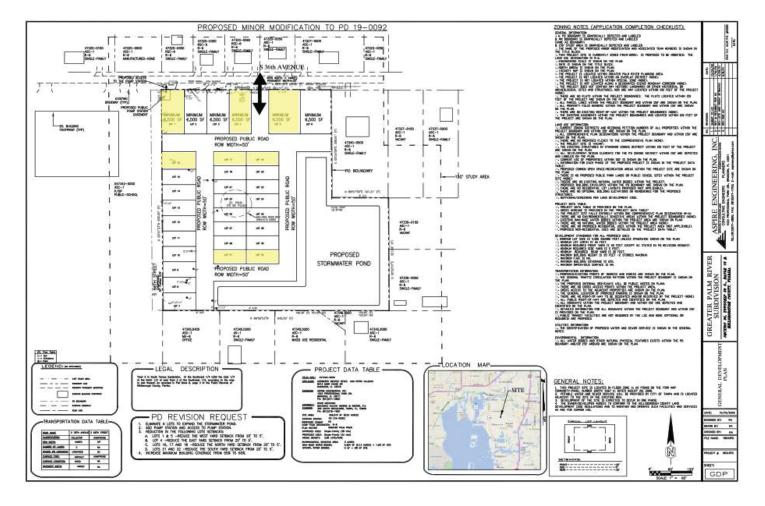


Proposed:

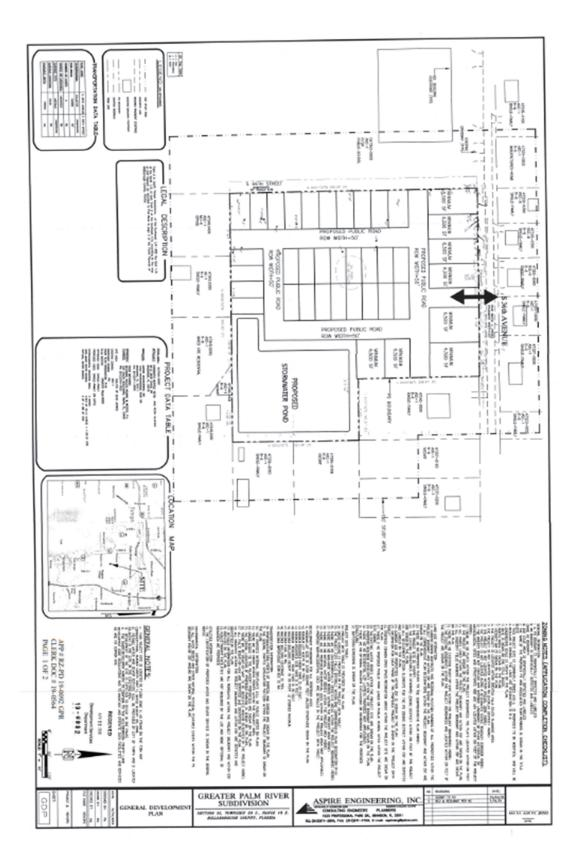


APPLICATION NUMBER:	PRS 21-0800
ZHM HEARING DATE:	N/A
BOCC LUM MEETING DATE:	July 20, 2021

Figure 2: Modified Setback Locations:

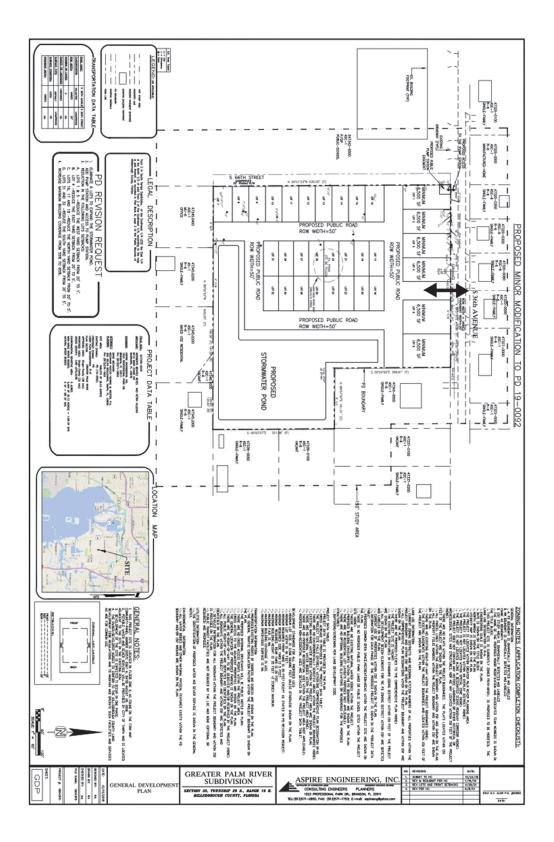


Existing Site Plan (Full)



APPLICATION NUMBER:	PRS 21-0800
ZHM HEARING DATE:	N/A
BOCC LUM MEETING DATE:	July 20, 2021

Proposed Site Plan (Full)



APPLICATION NUMBER:	PRS 21-0800
ZHM HEARING DATE:	N/A
BOCC LUM MEETING DATE:	July 20, 2021

Case Reviewer: Michelle Heinrich, AICP

8.0 FULL TRANSPORTATION REPORT

AGENCY REVIEW COMMENT SHEET

TO: Zoning Technician, Development Services Department

REVIEWER: Richard Perez, AICP

PLANNING AREA/SECTOR: GPR/Central

AGENCY/DEPT: Transportation

PETITION NO: PRS 21-0800

This agency has no comments.

This agency has no objection.

X This agency has no objection, subject to the listed or attached conditions.

This agency objects for the reasons set forth below.

REPORT SUMMARY AND CONCLUSIONS

- The proposed project will result in a decrease in the maximum trip generation potential of the subject property.
- Transportation Review Section staff has no objection to the proposed request, subject to the conditions of approval provided hereinbelow.

CONDITIONS OF APPROVAL

- Prior to PD Site Plan Certification, the applicant shall revise the PD site plan to:
 - 1. Add roadway information consistent with the Development Review Procedure Manual for S. 36th Ave., specifically: roadway functional class, number of lanes, right of way width and pavement conditions.
 - 2. Add access arrows to the proposed subdivision public road stubouts to indicate future access.

PROJECT SUMMARY AND ANALYSIS

The applicant is seeking to modify the existing Planned Development (PD 19-0092) to reduce the number of single-family dwelling units from 38 to 32 on an 8.23-Acre lot to accommodate installation of a pump station. This project is located west of intersection of 36th Ave South and 70th Street in Greater Palm Community Plan.

As provided for in the Development Review Procedures Manual (DRPM), the proposed development does not trigger the threshold whereby a transportation analysis is required to process this rezoning. Staff has prepared a comparison of the potential trips generated by development permitted, based upon the Institute of Transportation Engineer's Trip Generation Manual, 10th Edition, under the existing and proposed zoning designations utilizing a generalized worst-case scenario. Staff's analysis is summarized below.

Existing Zoning:

	24 Hour	Total	Peak
Land Use/Size	Two-Way	Hour 7	Гrips
	Volume	AM	PM
PD, 38 Single Family Units (ITE Code 210)	359	28	38
Proposed Zoning:			

DATE: 6/28/2021

Land Use/Size	24 Hour Two-Way	Total Peak Hour Trips			
	Volume	AM	PM		
PD, 32 Single Family Units (ITE Code 210)	302	24	32		
Trip Generation Difference:					
	24 Hour	Total	Peak		
Land Use/Size	Two-Way	Hour 7	Frips		
	Volume	AM	PM		
Difference	(-) 57	(-) 4	(-) 6		

TRANSPORTATION INFRASTRUCTURE SERVING THE SITE

The project is located on the south side of S. 36th Ave., west of 70th street South and east of an unimproved 66th street platted right of way.

S. 36th Ave. is a 2-lane, undivided, collector roadway characterized by +/- 10-foot travel lanes. There are no sidewalks, no paved shoulders or curb and gutter, no bike lanes on the side of the project. The pavement condition is fair. Adjacent to the project site, S. 36th Ave lies within a +/- 50-foot wide right-of-way. S. 36th Ave. is not on the Hillsborough Corridor preservation plan. No additional ROW preservation is required.

As S. 36th Ave. is a substandard collector roadway, the developer is required to make certain Improvements to S. 36th Ave. consistent with the Design Exception approved by the County Engineer (dated February 26, 2019) at the time of the approval of PD 19-0092, which include:

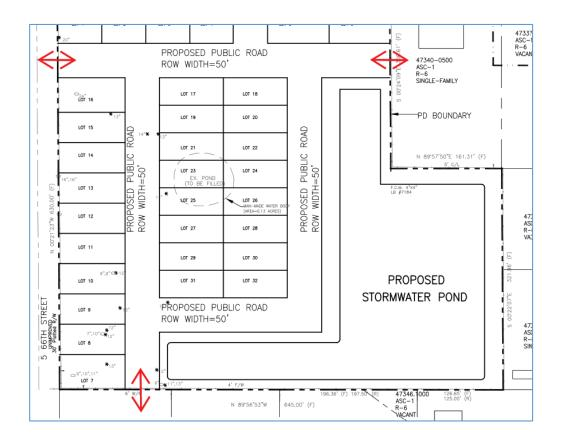
- a. Construction of 6-foot wide stabilized shoulders along both sides of S. 36th Ave., along the project's frontage.
- b. Re-grading of the ditches along S. 36th Ave.
- c. Construction of a minimum 5-foot wide sidewalk along the south side of S. 36th Ave. project frontage.

66th Street is an unimproved 30' Platted right of way. It is not on the Hillsborough county corridor preservation plan or on the Hillsborough county functional classification map. With the proposed design, no additional right of way was required to be preserved for future building of this portion of 66th street. The proposed development is designed to allow for future connectivity to the west to connect to 66th street, however, 30 feet is insufficient for a local urban roadway. Per the Transportation Technical Manual (TTM) a Local Urban Road Typical Section (TS-3) requires 50' minimum Right of Way for Residential and a 54' minimum Right of Way for non-Residential Development.

SITE ACCESS AND CONNECTIVITY

PD 19-0092 is approved to access S. 36th Ave and provide connectivity from 36th Ave south to the southern end of the site through an internal road but not along the preserved 30' ROW of 66th Street.

Consistent with the Hillsborough County Comprehensive Plan Livable Communities Element Greater Palm River Community Plan, the project is designed support Traffic/Transportation Policies 3.b. and c. to avoid cul-de-sac terminations and by providing stub connections to the south, east and west, to allow for a connected network and a grid pattern of interconnected streets in the future. To further clarify the future connectivity, staff is recommending that access arrows be added to the PD site plan prior to Certification as shown in the illustration below.



ROADWAY LEVEL OF SERVICE

S. 36th Ave. is not a regulated county roadway within the Hillsborough County 2019 Level of Service Report.

3.0 TRANSPORTATION SUMMARY (FULL TRANSPORTATION REPORT IN SECTION 9 OF STAFF REPORT)

Adjoining Roadways (check if applicable)					
Road Name	Classification	Current Conditions	Select Future Improvements		
36 th Ave S.	County Local - Urban	2 Lanes ⊠ Substandard Road □Sufficient ROW Width	 Corridor Preservation Plan Site Access Improvements Substandard Road Improvements Other 		

Project Trip Generation D Not applicable for this request					
	Average Annual Daily Trips	A.M. Peak Hour Trips	P.M. Peak Hour Trips		
Existing	359	28	38		
Proposed	302	24	32		
Difference (+/-)	(-) 57	(-) 4	(-) 6		

*Trips reported are based on net new external trips unless otherwise noted.

Connectivity and Cross Access Not applicable for this request				
Project Boundary	Primary Access	Additional Connectivity/Access	Cross Access	Finding
North	Х	Vehicular & Pedestrian	None	Meets LDC
South		Vehicular & Pedestrian	None	Meets LDC
East		Vehicular & Pedestrian	None	Meets LDC
West		Vehicular & Pedestrian	None	Meets LDC
Notes:	•	•	•	•

Design Exception/Administrative Variance ONot applicable for this request				
Road Name/Nature of Request Type Finding				
36 th Ave S./ Substandard Roadway	Design Exception	Previously Approved		
Notes:				

4.0 Additional Site Information & Agency Comments Summary					
Transportation	Conditions Requested	Additional Information/Comments			
 Design Exception Previously Requested Off-Site Improvements Provided 	□ Yes □N/A ⊠ No	⊠ Yes □ No	See Staff Report		

CURRENTLY APPROVED



DEVELOPMENT SERVICES PO Box 1110 Tampa, FL 33601-1110

May 9, 2019

Reference: RZ-PD 19-0092 GPR David M. Mechanik – Mechanik Nuccio S. 36th Ave. & 70th St., S. 47340.0000

David M. Mechanik Mechanik Nuccio Hearne & Wester 305 S. Boulevard Tampa, FL 33606

Dear Applicant:

At the regularly scheduled public meeting on May 7, 2019, the Board of County Commissioners approved your request for rezoning the tract of land described in your application from ASC-1 (Agricultural, Single-Family Conventional) to PD (Planned Development) with the attached conditions. Please keep this letter for your records.

If you have any questions regarding this, please feel free to contact Brian Grady at 813-276-8343 or by email at GradyB@HCFLGov.net.

Sincerely, un Montood

Joseph Moreda, AICP Zoning Administrator

JM/mn Attachment BOARD OF COUNTY COMMISSIONERS Ken Hagan Pat Kemp Lesley "Les" Miller, Jr. Sandra L. Murman Kimberly Overman Mariella Smith Stacy R. White COUNTY ADMINISTRATOR Michael S. Merrill COUNTY ATTORNEY Christine M. Beck INTERNAL AUDITOR Peggy Caskey

CHIEF DEVELOPMENT & INFRASTRUCTURE SERVICES ADMINISTRATOR Lucia E. Garsys

HCFLGOV.NET

FINAL CONDITIONS OF APPROVAL

Approval of the request, subject to the conditions listed, is based on the revised general site plan submitted January 17, 2019.

- 1. Development of the project shall be limited to a maximum of 38 single-family residential dwelling units.
- 2. Lots shall be developed according to the following development standards:

Minimum lot size:	3,500 square feet *
Minimum lot width:	40 feet *
Front Yard Setback:	20 feet
Side Yard Setback:	5 feet
Rear Yard Setback:	20 feet
Maximum Building Coverage:	55% Maximum
Building Height:	35 feet, 2 stories
MT and a low a disc would and an advantage	DD have down shall h

*Lots along the northern and eastern PD boundary shall have a minimum lot size of 6,500 square feet and minimum lot width of 65 feet.

- 3. Buffer and screening shall be in accordance with LDC Section 6.06.06.
- 4. As 36th Ave South is a substandard collector roadway, the developer will be required to make certain improvements to 36th Ave South consistent with the Design Exception approved by the County Engineer (dated February 26, 2019), including:
 - a. The developer shall construct 6-foot wide stabilized shoulders along both sides of 36th Ave. South, along the project's frontage.
 - b. The developer shall regrade the ditches along 36th Ave south.
 - c. The developer shall construct a minimum 5-foot wide sidewalk along the south side of 36th Ave. South project frontage.
- 5. Notwithstanding anything herein or shown on the PD site plan to the contrary, bicycle and pedestrian access may be permitted anywhere along the northern, eastern and southern PD boundaries.
- 6. Approval of this zoning petition by Hillsborough County does not constitute a guarantee that the Environmental Protection Commission of Hillsborough County (EPC) approvals/permits necessary for the development as proposed will be issued, does not itself serve to justify any impact to wetlands, and does not grant any implied or vested right to environmental approvals.
- 7. The construction and location of any proposed wetland impacts are not approved by this rezoning, but shall be reviewed by EPC staff under separate application pursuant to the EPC Wetlands rule detailed in Chapter 1-11, Rules of the EPC, (Chapter 1-11) to determine whether such impacts are necessary to accomplish reasonable use of the subject property.
- 8. Prior to the issuance of any building or land alteration permits or other development, the approved wetland/other surface water (OSW) line must be incorporated into the site plan. The wetland/OSW line must appear on all site plans, labeled as "EPC Wetland Line", and the wetland must be labeled as "Wetland Conservation Area" pursuant to the Hillsborough County Land Development Code (LDC).

FINAL CONDITIONS OF APPROVAL

- 9. Final design of buildings, stormwater retention areas, and ingress/egresses are subject to change pending formal agency jurisdictional determinations of wetland and other surface water boundaries and approval by the appropriate regulatory agencies.
- 10. If the notes and/or graphics on the site plan are in conflict with specific zoning conditions and/or the Land Development Code (LDC) regulations, the more restrictive regulation shall apply, unless specifically conditioned otherwise. References to development standards of the LDC in the above stated conditions shall be interpreted as regulations in effect at the time of preliminary plan/plat approval.
- 11. The Development of the project shall proceed in strict accordance with the terms and conditions contained in the Development Order, the General Site Plan, the land use conditions contained herein, and all applicable rules, regulations, and ordinances of Hillsborough County.

AGENCY COMMNENTS

AGENCY REVIEW COMMENT SHEET

TO: Zoning Technician, Development Services Department

REVIEWER: Richard Perez, AICP

PLANNING AREA/SECTOR: GPR/Central

AGENCY/DEPT: Transportation

PETITION NO: PRS 21-0800

This agency has no comments.

This agency has no objection.

X This agency has no objection, subject to the listed or attached conditions.

This agency objects for the reasons set forth below.

REPORT SUMMARY AND CONCLUSIONS

- The proposed project will result in a decrease in the maximum trip generation potential of the subject property.
- Transportation Review Section staff has no objection to the proposed request, subject to the conditions of approval provided hereinbelow.

CONDITIONS OF APPROVAL

- Prior to PD Site Plan Certification, the applicant shall revise the PD site plan to:
 - 1. Add roadway information consistent with the Development Review Procedure Manual for S. 36th Ave., specifically: roadway functional class, number of lanes, right of way width and pavement conditions.
 - 2. Add access arrows to the proposed subdivision public road stubouts to indicate future access.

PROJECT SUMMARY AND ANALYSIS

The applicant is seeking to modify the existing Planned Development (PD 19-0092) to reduce the number of single-family dwelling units from 38 to 32 on an 8.23-Acre lot to accommodate installation of a pump station. This project is located west of intersection of 36th Ave South and 70th Street in Greater Palm Community Plan.

As provided for in the Development Review Procedures Manual (DRPM), the proposed development does not trigger the threshold whereby a transportation analysis is required to process this rezoning. Staff has prepared a comparison of the potential trips generated by development permitted, based upon the Institute of Transportation Engineer's Trip Generation Manual, 10th Edition, under the existing and proposed zoning designations utilizing a generalized worst-case scenario. Staff's analysis is summarized below.

Existing Zoning:

	24 Hour	Total	Peak
Land Use/Size	Two-Way	Hour 7	Гrips
	Volume	AM	PM
PD, 38 Single Family Units (ITE Code 210)	359	28	38
Proposed Zoning:			

DATE: 6/28/2021

Land Use/Size	24 Hour Two-Way	Total I Hour 7	
	Volume	AM	PM
PD, 32 Single Family Units (ITE Code 210)	302	24	32
Trip Generation Difference:			
	24 Hour	Total	Peak
Land Use/Size	Two-Way	Hour 7	Frips
	Volume	AM	PM
Difference	(-) 57	(-) 4	(-) 6

TRANSPORTATION INFRASTRUCTURE SERVING THE SITE

The project is located on the south side of S. 36th Ave., west of 70th street South and east of an unimproved 66th street platted right of way.

S. 36th Ave. is a 2-lane, undivided, collector roadway characterized by +/- 10-foot travel lanes. There are no sidewalks, no paved shoulders or curb and gutter, no bike lanes on the side of the project. The pavement condition is fair. Adjacent to the project site, S. 36th Ave lies within a +/- 50-foot wide right-of-way. S. 36th Ave. is not on the Hillsborough Corridor preservation plan. No additional ROW preservation is required.

As S. 36th Ave. is a substandard collector roadway, the developer is required to make certain Improvements to S. 36th Ave. consistent with the Design Exception approved by the County Engineer (dated February 26, 2019) at the time of the approval of PD 19-0092, which include:


- a. Construction of 6-foot wide stabilized shoulders along both sides of S. 36th Ave., along the project's frontage.
- b. Re-grading of the ditches along S. 36th Ave.
- c. Construction of a minimum 5-foot wide sidewalk along the south side of S. 36th Ave. project frontage.

66th Street is an unimproved 30' Platted right of way. It is not on the Hillsborough county corridor preservation plan or on the Hillsborough county functional classification map. With the proposed design, no additional right of way was required to be preserved for future building of this portion of 66th street. The proposed development is designed to allow for future connectivity to the west to connect to 66th street, however, 30 feet is insufficient for a local urban roadway. Per the Transportation Technical Manual (TTM) a Local Urban Road Typical Section (TS-3) requires 50' minimum Right of Way for Residential and a 54' minimum Right of Way for non-Residential Development.

SITE ACCESS AND CONNECTIVITY

PD 19-0092 is approved to access S. 36th Ave and provide connectivity from 36th Ave south to the southern end of the site through an internal road but not along the preserved 30' ROW of 66th Street.

Consistent with the Hillsborough County Comprehensive Plan Livable Communities Element Greater Palm River Community Plan, the project is designed support Traffic/Transportation Policies 3.b. and c. to avoid cul-de-sac terminations and by providing stub connections to the south, east and west, to allow for a connected network and a grid pattern of interconnected streets in the future. To further clarify the future connectivity, staff is recommending that access arrows be added to the PD site plan prior to Certification as shown in the illustration below.



ROADWAY LEVEL OF SERVICE

S. 36th Ave. is not a regulated county roadway within the Hillsborough County 2019 Level of Service Report.

3.0 TRANSPORTATION SUMMARY (FULL TRANSPORTATION REPORT IN SECTION 9 OF STAFF REPORT)

Adjoining Roadways (check if applicable)					
Road Name	Classification	Current Conditions	Select Future Improvements		
36 th Ave S.	County Local - Urban	2 Lanes ⊠ Substandard Road □Sufficient ROW Width	 Corridor Preservation Plan Site Access Improvements Substandard Road Improvements Other 		

Project Trip Generation D Not applicable for this request					
	Average Annual Daily Trips	A.M. Peak Hour Trips	P.M. Peak Hour Trips		
Existing	359	28	38		
Proposed	302	24	32		
Difference (+/-)	(-) 57	(-) 4	(-) 6		

*Trips reported are based on net new external trips unless otherwise noted.

Connectivity and Cross Access Not applicable for this request				
Project Boundary	Primary Access	Additional Connectivity/Access	Cross Access	Finding
North	Х	Vehicular & Pedestrian	None	Meets LDC
South		Vehicular & Pedestrian	None	Meets LDC
East		Vehicular & Pedestrian	None	Meets LDC
West		Vehicular & Pedestrian	None	Meets LDC
Notes:	•	•	•	•

Design Exception/Administrative Variance ONot applicable for this request				
Road Name/Nature of Request Type Finding				
36 th Ave S./ Substandard Roadway	Design Exception	Previously Approved		
Notes:				

4.0 Additional Site Information & Agency Comments Summary				
Transportation	Objections	Conditions Requested	Additional Information/Comments	
 Design Exception Previously Requested Off-Site Improvements Provided 	□ Yes □N/A ⊠ No	⊠ Yes □ No	See Staff Report	

Heinrich, Michelle

From: Sent: To: Cc: Subject:	Andrea Papandrew <papandrewa@plancom.org> Friday, June 25, 2021 10:05 AM Heinrich, Michelle Melissa Lienhard RE: PID 4802 Stormwater review: Greater Palm River PD 19-00092 - THE ROADWAY DE ACTUALLY COVERS THE DITCH!!</papandrewa@plancom.org>
Categories:	Red Category

[External]

Good Morning Michelle,

It was nice to meet you in person yesterday!

Based on the verification from the County stormwater department, Planning Commission staff is finding this consistent. The request meets the exception to minimum density, per Policy 1.3 based on the criterion that the development would have an adverse impact on the required stormwater environmental features on the site.

Best,



Andrea Papandrew

Planner II Planning Commission | Comprehensive Plan Policy and Review Division papandrewa@plancom.org | Main: (813) 272-5940 or Direct: (813) 665-1331

planhillsborough.org

All incoming and outgoing messages are subject to public records inspection.

From: Hyman, Doug (Robert) <HymanD@hillsboroughcounty.org>
Sent: Thursday, June 24, 2021 1:49 PM
To: Heinrich, Michelle <HeinrichM@HillsboroughCounty.ORG>; Andrea Papandrew <papandrewa@plancom.org>
Subject: RE: PID 4802 Stormwater review: Greater Palm River PD 19-00092 - THE ROADWAY DE ACTUALLY COVERS THE DITCH!!

Importance: High

Hi Michelle and Andrea.

I apologize for the delay in getting back in touch with you.

Yes I am confirming that the pond size is necessary and not beyond stormwater minimum requirements. Also I am presently working with the design engineer to meet said minimum requirement, which is specifically:

The stored water shall be drawn down by a system within a 72-hour period. 5.1.3.2, b,2.E. Stormwater Tech Manual, 2017

Thank you.

Heinrich, Michelle

From: Sent: To: Subject:	Hyman, Doug (Robert) Thursday, June 24, 2021 1:49 PM Heinrich, Michelle; Andrea Papandrew RE: PID 4802 Stormwater review: Greater Palm River PD 19-00092 - THE ROADWAY DE ACTUALLY COVERS THE DITCH!!
Importance:	High

Hi Michelle and Andrea.

I apologize for the delay in getting back in touch with you.

Yes I am confirming that the pond size is necessary and not beyond stormwater minimum requirements. Also I am presently working with the design engineer to meet said minimum requirement, which is specifically:

The stored water shall be drawn down by a system within a 72-hour period. 5.1.3.2, b,2.E. Stormwater Tech Manual, 2017

Thank you.

Best regards, Doug Hyman

R. Douglas Hyman, P.E., C.F.M.

Engineer Development Services Department

P: (813) 274-6746 E: <u>hymand@HCFLGov.net</u> W: <u>HCFLGov.net</u>

Hillsborough County 601 E. Kennedy Blvd., Tampa, FL 33602

Facebook | Twitter | YouTube | LinkedIn | HCFL Stay Safe



Please note: All correspondence to or from this office is subject to Florida's Public Records law.

From: Heinrich, Michelle <HeinrichM@HillsboroughCounty.ORG>
Sent: Wednesday, June 23, 2021 9:58 AM
To: Hyman, Doug (Robert) <HymanD@hillsboroughcounty.org>
Cc: Andrea Papandrew <papandrewa@plancom.org>

WATER RESOURCE SERVICES REZONING REVIEW COMMENT SHEET: WATER & WASTEWATER

PETI	FION NO.: PD21-0800REVIEWED BY: Randy RochelleDATE: 5/21/2021	
FOLI	O NO.:47340.0000	
	This agency would \boxtimes (support), \square (conditionally support) the proposal.	
WATER		
\square	The property lies within the <u>City of Tampa</u> Water Service Area. The applicant should contact the provider to determine the availability of water service.	
	No Hillsborough County water line of adequate capacity is presently available.	
	A inch water main exists [] (adjacent to the site), [] (approximately feet from the site)	
	Water distribution improvements may be needed prior to connection to the County's water system.	
	No CIP water line is planned that may provide service to the proposed development.	
	The nearest CIP water main (inches), will be located 🗌 (adjacent to the site), 🗌 (feet from the site at). Expected completion date is	
	WASTEWATER	
\square	The property lies within the <u>City of Tampa</u> Wastewater Service Area. The applicant should contact the provider to determine the availability of wastewater service.	
	No Hillsborough County wastewater line of adequate capacity is presently available.	
	A inch wastewater main exists 🗌 (adjacent to the site), 🗌 (approximately feet from the site)	
	Wastewater distribution improvements may be needed prior to connection to the County's wastewater system.	
	No CIP wastewater line is planned that may provide service to the proposed development.	
	The nearest CIP wastewater main (inches), will be located 🗌 (adjacent to the site), 🔲 (feet from the site at). Expected completion date is	
COM	MENTS: This site is located within the City of Tampa Water and Wastewater Service Area. The applicant should contact the City of Tampa's Water and Wastewater Departments to determine the availability of Water and/or Wastewater Serivce and for their Comments.	