PD Modification Application: 21-0696

Zoning Hearing Master Date:

N/A

BOCC Land Use Meeting Date: November 9, 2021



Development Services Department

1.0 APPLICATION SUMMARY

Applicant: WRA Engineering

FLU Category: R-1, A/R

Service Area: Rural

Site Acreage: 53

Community Plan Area: None

Overlay: None



Introduction:

PD 86-0113 is approved for a commercial ranch/event center/recreational facility with a restaurant and shop. The site has a dining pavilion with a kitchen and playground area. The ranch is not operational today and the restaurant facility was never built. The PD today is 54 acres in size. The request of this Minor Modification is to remove 53 acres of land from the PD. A companion rezoning application 21-0422 has been filed for the subject area being removed to rezone it to a new PD to develop a campsite. As a result of this Minor Modification, the only remaining parcel in PD 86-0113 would consist of a 1 acre property, which is developed with a Public Wellsite, owned by Tampa Bay Water. The rezoning application and this minor modification are being heard concurrently by the Board of County Commissioners.

Existing Approval(s):	Proposed Modification(s):
Overall PD size is approximately 54 acres.	Remove acreage (53 acres) from the PD. The overall PD size will be 1.02 acre.

Additional Information:				
PD Variation(s):	None Requested as part of this application			
Waiver(s) to the Land Development Code:	None Requested as part of this application			

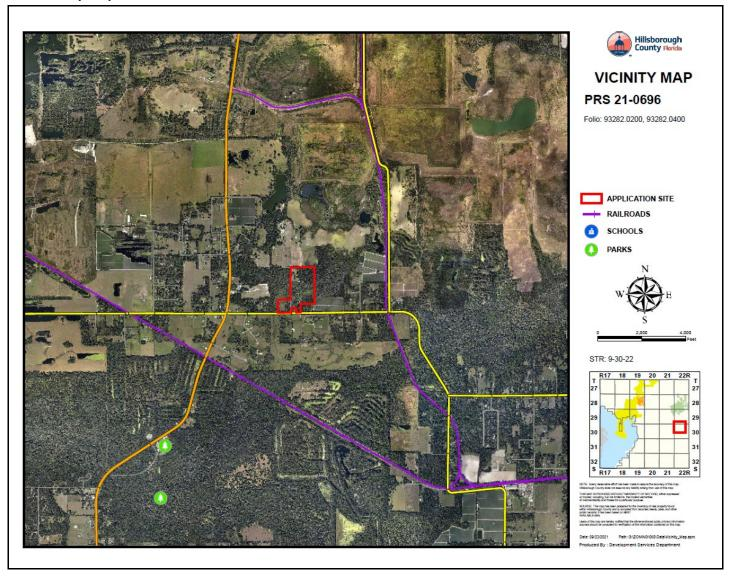
Planning Commission Recommendation:	Development Services Recommendation:
Consistent	Approvable, subject to proposed conditions

ZHM HEARING DATE: N/A

BOCC LUM MEETING DATE: November 9, 2021 Case Reviewer: Israel Monsanto

2.0 LAND USE MAP SET AND SUMMARY DATA

2.1 Vicinity Map



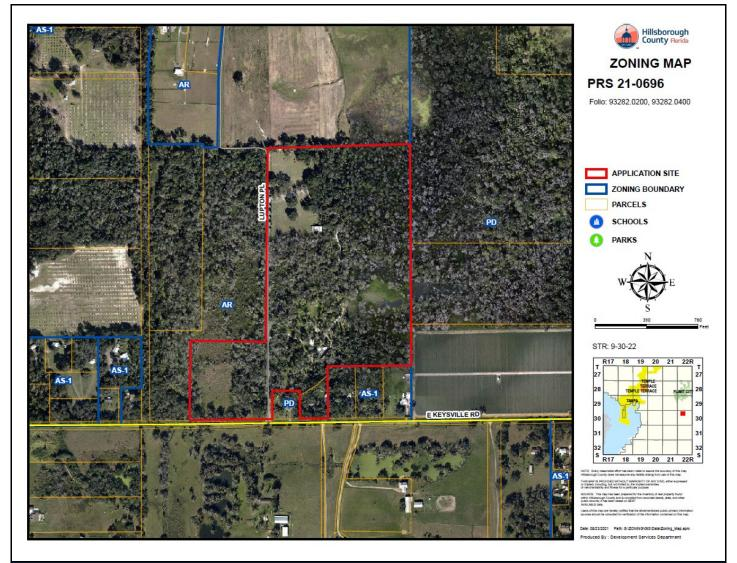
Context of Surrounding Area:

The area mostly consists of large parcels zoned agricultural and developed with farms and residential uses. Forested lands surround the site to the east and west.

BOCC LUM MEETING DATE: November 9, 2021 Case Reviewer: Israel Monsanto

2.0 LAND USE MAP SET AND SUMMARY DATA

2.2 Immediate Area Map

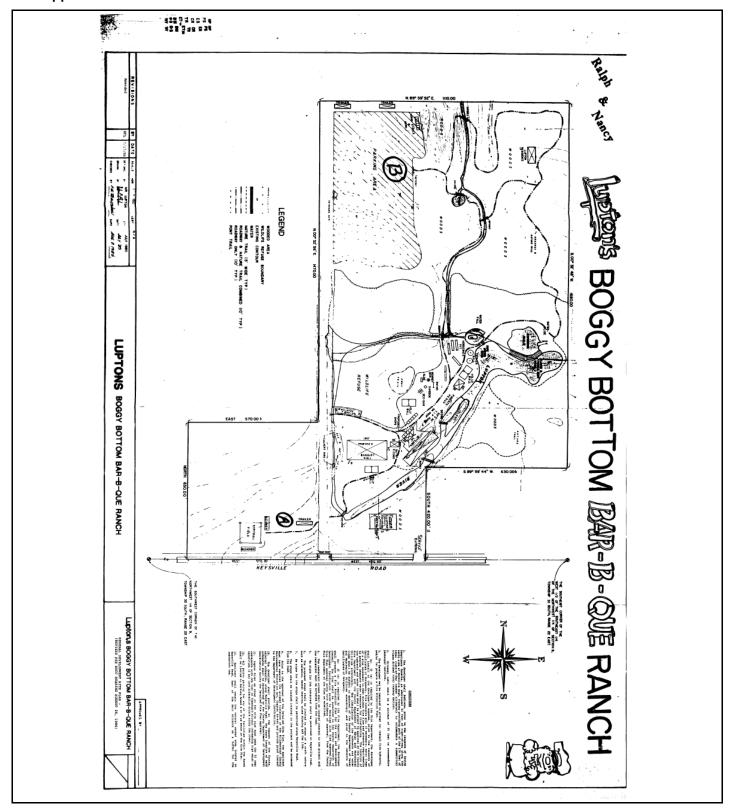


	Adjacent Zonings and Uses						
Location:	Zoning:	Maximum Density/F.A.R. Permitted by Zoning District:	Allowable Use:	Existing Use:			
North	AR	0.25 FAR 1 Du/ 5 Ac	Agricultural, Residential	Farm/Residential			
South	AR AS-1	0.25 FAR 1 Du/ 5 Ac 1 Du/Ac	Agricultural, Residential	Farm/Residential			
East	PD 82-0223	140 Resid. Units 28,553 sq. ft.	Agricultural, Residential	Forest/Residential/ Farm			
West	AR	0.25 FAR 1 Du/ 5 Ac	Agricultural, Residential	Farm/Residential			

November 9, 2021 Case Reviewer: Israel Monsanto

2.0 LAND USE MAP SET AND SUMMARY DATA

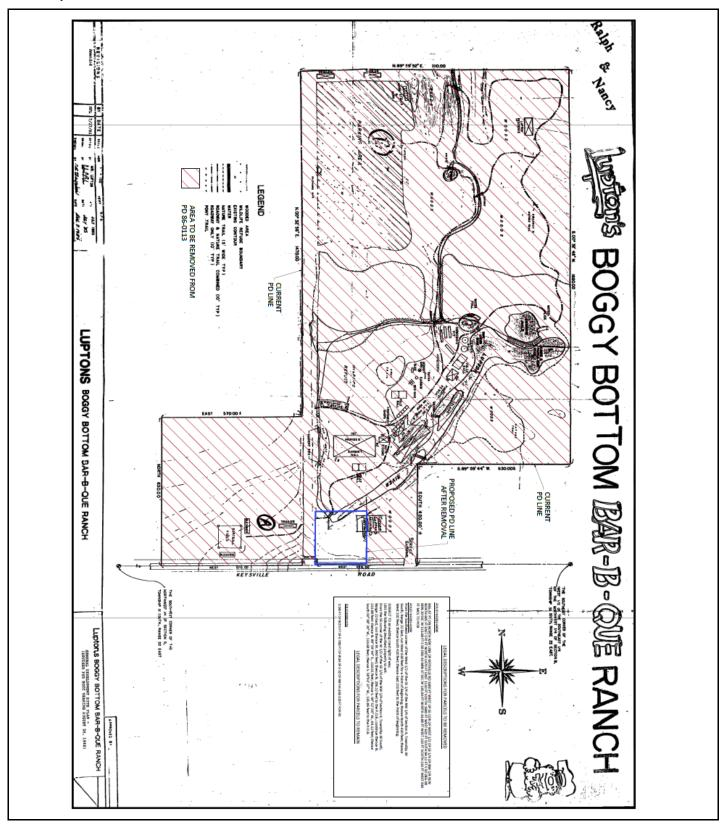
2.3 Approved Site Plan



BOCC LUM MEETING DATE: November 9, 2021 Case Reviewer: Israel Monsanto

2.0 LAND USE MAP SET AND SUMMARY DATA

2.5 Proposed Site Plan



APPLICATION NUMBER: PRS 21-0696 ZHM HEARING DATE: N/A BOCC LUM MEETING DATE: November 9, 2021 Case Reviewer: Israel Monsanto 3.0 TRANSPORTATION SUMMARY (FULL TRANSPORTATION REPORT IN SECTION 9 OF STAFF REPORT) Adjoining Roadways (check if applicable) Classification **Road Name Current Conditions** Select Future Improvements ☐ Corridor Preservation Plan 2 Lanes Private Local -☐ Site Access Improvements Substandard Road Lupton Pl. Rural ☐ Substandard Road Improvements □Sufficient ROW Width □ Other ☐ Corridor Preservation Plan 2 Lanes ☐ Site Access Improvements County Collector Keysville Rd. Substandard Road - Rural ☐ Substandard Road Improvements □ Sufficient ROW Width □ Other ☐ Corridor Preservation Plan Choose an item. Lanes ☐ Site Access Improvements ☐ Substandard Road Choose an item. ☐ Substandard Road Improvements ☐ Sufficient ROW Width □ Other ☐ Corridor Preservation Plan Choose an item. Lanes ☐ Site Access Improvements ☐Substandard Road Choose an item. ☐ Substandard Road Improvements ☐Sufficient ROW Width □ Other **Project Trip Generation** ⊠ Not applicable for this request Average Annual Daily Trips A.M. Peak Hour Trips P.M. Peak Hour Trips Existing Proposed Difference (+/-) *Trips reported are based on net new external trips unless otherwise noted.

Connectivity and Cross Access Not applicable for this request						
Due in at Danie dam.	Duimon Manage	Additional	Cross Access	Fin din a		
Project Boundary	Primary Access	Connectivity/Access	Cross Access	Finding		
North		None	None	Meets LDC		
South	X	Vehicular & Pedestrian	None	Meets LDC		
East		None	None	Meets LDC		
West		Vehicular & Pedestrian	None	Meets LDC		
Notes: Lupton Pl. is a Shared Access Facility.						

Design Exception/Administrative Variance ⊠ Not applicable for this request

Road Name/Nature of Request	Type		Finding
Notes:			
4.0 Additional Site Information & Agency Comme	ents Summary		
Transportation	Objections	Conditions	Additional
Transportation	Objections	Requested	Information/Comments
☐ Design Exception/Adm. Variance Requested	☐ Yes ☐N/A	⊠ Yes	
☐ Off-Site Improvements Provided	⊠ No	□ No	
	•		

APPLICATION NUMBER: PRS 21-0696

ZHM HEARING DATE: N/A

BOCC LUM MEETING DATE: November 9, 2021 Case Reviewer: Israel Monsanto

4.0 ADDITIONAL SITE INFORMATION & AGENCY COMMENTS SUMMARY

INFORMATION/REVIEWING AGENCY					
Environmental:	Comments Received	Objections	Conditions Requested	Additional	
	⊠ Yes	☐ Yes	☐ Yes	Information/Comments	
Environmental Protection Commission	□ No	⊠ No	□ No		
Natural Resources	☐ Yes ⊠ No	☐ Yes ☐ No	☐ Yes ☐ No		
Conservation & Environ. Lands Mgmt.	☐ Yes ⊠ No	☐ Yes ☐ No	☐ Yes ☐ No		
Check if Applicable:	☐ Potable W	☐ Potable Water Wellfield Protection Area			
	⊠ Significan	t Wildlife Habitat			
\square Use of Environmentally Sensitive Land	☐ Coastal H	igh Hazard Area			
Credit	☐ Urban/Sul	ourban/Rural Scen	ic Corridor		
	☐ Adjacent	to ELAPP property			
\square Surface Water Resource Protection Area	☐ Other				
Public Facilities:	Comments Received	Objections	Conditions Requested	Additional Information/Comments	
Transportation	⊠ Yes	□ Yes	⊠ Yes		
☐ Design Exc./Adm. Variance Requested	□ No	□ Yes ⊠ No	□ No		
☐ Off-site Improvements Provided					
Service Area/Water & Wastewater	⊠ Yes	□Yes	□Vaa		
□Urban □ City of Tampa	□ No	⊠ No	□ Yes ⊠ No		
□ Rural □ City of Temple Terrace					
Hillsborough County School Board					
Adequate □ K-5 □6-8 □9-12 ⊠N/A	☐ Yes	□Yes	☐ Yes		
Inadequate ☐ K-5 ☐ 6-8 ☐ 9-12 ☒ N/A	⊠ No	□ No	□ No		
Impact/Mobility Fees					
,					
Comprehensive Plan:	Comments Received	Findings	Conditions Requested	Additional Information/Comments	
Planning Commission					
☐ Meets Locational Criteria ☐ N/A	□ Yes	☐ Inconsistent	□ Yes		
\square Locational Criteria Waiver Requested	□ No	⊠ Consistent	□ No		
☐ Minimum Density Met ☐ N/A					

ZHM HEARING DATE: N/A

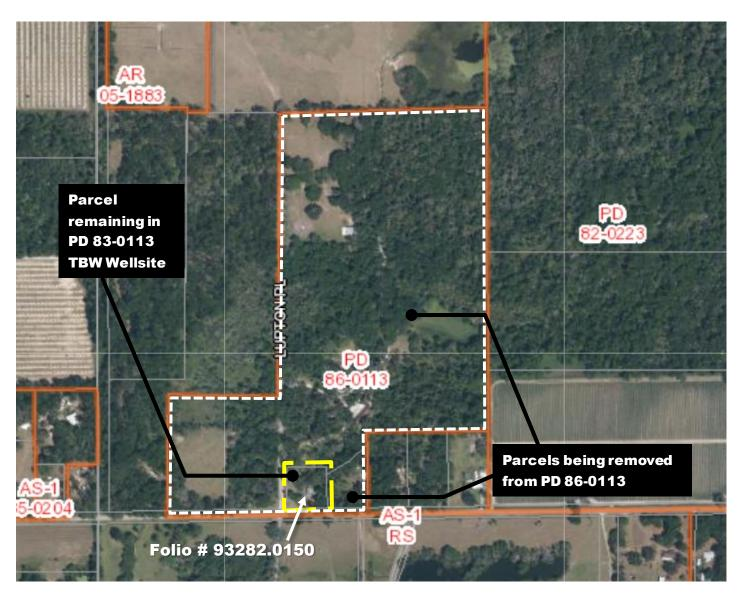
BOCC LUM MEETING DATE: November 9, 2021 Case Reviewer: Israel Monsanto

5.0 IMPLEMENTATION RECOMMENDATIONS

5.1 Summary and Compatibility

The two parcels being removed will be rezoned (RZ petition #PD 21-0422) and be part of a low impact campground site (former Lupton's Boggy Bottom Ranch) project.

PD 86-0113 was approved in August 26, 1986 for an event center, ranch with a restaurant. The remnant parcel of PD 86-0113 (identified with folio number 93282.0150) is being shown as open space in the 1986 PD plan. Today, this parcel consists of a Public Wellsite, owned and operated by Tampa Bay Water. This parcel was acquired by West Coast Regional Water Supply Authority (interlocal Governmental Agency) thru eminent domain, with a court order on November 6, 1986.



Access to the public well parcel is provided from Lupton Place, which is being designated as a shared access facility per RZ PD 21-0422 (proposed condition #12). The well site, however, also has an access driveway off E Keysville Rd. Transportation staff has proposed conditions for this PRS to correspond with the shared access facility from PD 21-0422.

The site plan is being amended depicting the area being removed from the PD, leaving the parcel of the well site as developed today.

APPLICATION NUMBER:	PRS 21-0696	
ZHM HEARING DATE:	N/A	
BOCC LUM MEETING DATE:	November 9, 2021	Case Reviewer: Israel Monsanto

5.2 Recommendation

Based on the above, stafffinds the proposed PRS application removing 53 acres from the PD approvable with the amended General Site Plan.

APPLICATION NUMBER: PRS 21-0696

ZHM HEARING DATE: N/A

BOCC LUM MEETING DATE: November 9, 2021 Case Reviewer: Israel Monsanto

6.0 PROPOSED CONDITIONS

Approval - Approval is based on the General Development Site plan received April 28, 1986 on October 22, 2021. and al 1 data shown, defined, described, noted, referenced, and listed thereon.

- 1. The developer shall dedicate, prior to the issuance of Zoning Compliance Permits, an additional 63 feet of right-of-way along the north side of Keysville Road, thereby providing part of the 176 feet of total right-of-way needed ultimately to accommodate a symmetrical 4-lane divided rural roadway section.
- 2. Driveway radii shall be a minimum of 25 feet to accommodate passenger vehicles.
- 3. The developer may be required to either (a) install fire hydrants, and/or (b) prepare a Fire Protection Plan.
 - (a) If (a) is required by the Fire Department, the developer shall install at the developer's expense, prior to the issuance of Certificates of Occupancy, fire hydrants and, if necessary, water lines of a size necessary to meet minimum fire flow and pressure requirements to provide adequate water resources for firefighting. The location of the hydrants and water lines shall be subject to approval of the County Fire Department and the County Department of Water and Wastewater Utilities accordingly. The installation of the hydrants and water lines shall be subject to approval of the County Department of Water and Wastewater Utilities accordingly and prior to the issuance of Certificates of Occupancy.
 - (b) If (b) is required by the Fire Department, the developer shall prepare a Fire Protection Plan for the site and development thereof. The Plan shall be submitted to the County Department of Development Coordination prior to Detailed Site Plan approval/Final Site Plan approval along with evidence of approval, from the County Fire Department, of the Plan as submitted.
- 4. The restaurant hours of operation shall be limited to the hours the Ranch's recreational facilities are in use, or to those times when bona fide reservations for the use of the Ranch's recreational facilities have been made.
- 5. The restaurant access shall be located internal to the project and the restaurant must be screened from the road.
- 6. No signs for the restaurant shall be permitted on Keysville Road.
- 7. The proposed shops shall be limited to shops of a craft nature such as ceramics, basket weaving, glass blowing and the like. The shops's hours of operation shall be limited to the hours the Ranch's recreational facilities are in use, or to those times when bona fide reservations for the use of the Ranch Is recrea-tional facilities have been made.
- 8. No signs for the shops shall be permitted along Keysville Road.
- 9. The shops shall be located internal to the project and be screened from the road.
- 10. Prior to the approval of the Detailed Site Plan, the applicant must have resolved the alleged violation of the Hillsborough County Environmental Protection Act, Chapter 84-446 and provide proof thereof to the Department of Development Coordination.

APPLICATION NUMBER: PRS 21-0696

ZHM HEARING DATE: N/A

BOCC LUM MEETING DATE: November 9, 2021 Case Reviewer: Israel Monsanto

11. The developer shall provide, at the request of the County, external sidewalks along Keysville Road. The exact location of said sidewalks shall be determined by the County Department of Development Coordination during the Detailed Site Plan approval.

- 12. Up to sixty days subsequent to rezoning approval by the Hillsborough County Board of County Commissioners, the developer shall submit to the County Department of Development Coordination a revised General Development Site Plan for certification which shall reflect all the conditions outlined above.
- 13. Lupton River as shown on the site plan must pass the 50-year conveyance with one foot of freeboard without increasing high water or velocities if any land alteration occurs along the river.
- 14. All parking for any of the facilities within the Ranch shall be limited to Parking Areas A or Bas shown on the Site Plan.
- 15. Applicant shall retain the natural wooded area located on Keysville road, east of the main entrance as a buffer for the restaurant use.
- 16. Access from folio 93282.0150 to Lupton Pl. may be permitted (as further described in the zoning conditions for PD 21-0422, as may be amended).
- 17. Within 90 days of approval by the Hillsborough County Board of County Commissioners, the applicant shall submit to the Development Services Department a revised General Development Plan for certification which conforms to the notes and graphic of the plan to the conditions outlined above and the Land Development Code (LDC). Subsequent to certification of the plan, if it is determined the certified plan does not accurately reflect the conditions of approval or requirements of the LDC, said plan will be deemed invalid and certification of the revised plan will be required.

Zoning Administrator Sign Off:

J. Brian Grady Fri Oct 22 2021 13:48:12

SITE, SUBDIVISION AND BUILDING CONSTRUCTION IN ACCORDANCE WITH HILLSBOROUGH COUNTY SITE DEVELOPMENT PLAN & BUILDING REVIEW AND APPROVAL.

Approval of this re-zoning petition by Hillsborough County does not constitute a guarantee that the project will receive approvals/permits necessary for site development as proposed will be issued, nor does it imply that other required permits needed for site development or building construction are being waived or otherwise approved. The project will be required to comply with the Site Development Plan Review approval process in addition to obtain all necessary building permits for on-site structures.

APPLICATION NUMBER: PRS 21-0696

ZHM HEARING DATE: N/A

BOCC LUM MEETING DATE: November 9, 2021 Case Reviewer: Israel Monsanto

7.0 ADDITIONAL INFORMATION AND/OR GRAPHICS

Subject Site Aerial. Parcel remaining in PD 86-0113 (93282.0150)






ZHM HEARING DATE: N/A

BOCC LUM MEETING DATE: November 9, 2021 Case Reviewer: Israel Monsanto

8.0 SITE PLANS (FULL)

8.1 Approved Site Plan (Full)




November 9, 2021 Case Reviewer: Israel Monsanto

8.0 SITE PLANS (FULL)

BOCC LUM MEETING DATE:

8.2 Proposed Site Plan (Full)



APPLICATION NUMBER: PRS 21-0696

ZHM HEARING DATE: N/A

BOCC LUM MEETING DATE: November 9, 2021 Case Reviewer: Israel Monsanto

${\bf 9.0\,FULL\,TRANSPORTATION\,REPORT\,(see\,following\,pages)}$

AGENCY REVIEW COMMENT SHEET

TO: Zoning Technician, Development Services Department REVIEWER: James Ratliff, AICP, PTP PLANNING AREA: ER DATE: 8/22/2021 AGENCY/DEPT: Transpor PETITION NO.: PD 21-06	
This agency has no comments.	
This agency has no objection.	
X This agency has no objection, subject to the listed or attached conditions.	
This agency objects for the reasons set forth below.	

CONDITIONS OF APPROVAL

1. Notwithstanding anything shown on the PD site plan or herein these conditions to the contrary, access from folio 93282.0150 to Lupton Pl. may be permitted (as further described in the zoning conditions for PD 21-0422, as may be amended).

PROJECT SUMMARY AND ANALYSIS

The applicant is requesting a Minor Modification (PRS) to rezone a +/- 1.02 ac. parcel, in order to remove the parcel from proposed Planned Development (PD) #21-0422 and leave it within the current PD 86-0113. It is unclear to staff why a zoning is necessary to "leave the parcel's zoning as it currently stands"; however, is appears that the is to reflect removal of the portions of much larger portions of the existing PD which are being added to new PD 21-0422. Entitlements and project impacts were analyzed as a part of the original rezoning for this PD 86-0113, as well as the new proposed PD 21-0422. As this request will have no impact on the remaining project entitlements, Transportation Review Section staff has no objection to this request subject to the new condition proposed hereinabove.

TRANSPORTATION INFRASTRUCTURE SERVING THE SITE

Lupton Pl. is a 2-lane, undivided, privately maintained, substandard, local roadway characterized by 10-foot wide travel lanes. The road does not lie within a defined right-of-way per say, and there are multiple properties which have easement access over the roadway. There are no sidewalks or bicycle facilities along Lupton Pl.

Keysville Rd. is a 2-lane, undivided, publicly maintained, substandard, collector roadway characterized by +/- 22 feet of pavement in average condition. Along the project frontage, the roadway lies within a +/- 52-foot wide right-of-way. There are no sidewalks or bicycle facilities along Keysville Rd. in the vicinity of the proposed project.

SITE ACCESS AND CONNECTIVITY

Access to the remnant parcel (folio 93282.0150 which is the subject of this PD) will remain from Keysville Rd. in the near term. PD 21-0422 has provisions for connections from the subject parcel to Lupton Pl. (a private roadway traversing the PD), which itself connects to Keysville Rd. Cross-access is not required, consistent with Section 6.04.03.Q. of the LDC; however, Transportation Review Section staff is requiring Lupton Pl. roadway be designated as a Shared Access Facility in order to allow the subject folio, currently owned by Tampa Bay Water, to connect to Lupton Pl. in the event the utility uses are discontinued and the

site redevelops. This is due to the fact that Lupton Pl. and the driveway serving that site do not meet minimum spacing standards.

ROADWAY LEVEL OF SERVICE (LOS) INFORMATION

Data from the Hillsborough County 2020 Level of Service (LOS) Report for the adjacent roadway segment is reported below. Lupton Pl. is not a regulated roadway. As such, LOS information for that facility cannot be provided.

Roadway	From	То	LOS Standard	Peak Hour Directional LOS
Keysville Rd.	CR 39	Lithia Pinecrest Rd.	С	С

Source: Hillsborough County 2020 Level of Service Report.

Transportation Comment Sheet

3.0 TRANSPORTATION SUMMARY (FULL TRANSPORTATION REPORT IN SECTION 9 OF STAFF REPORT)

					·	
Adjoining Roadways (check if applicable)						
Road Name	Classification	Current Condit	ions	Select Fut	ure Improvements	
Lupton Pl.	Private Local - Rural	2 Lanes ⊠ Substandard □Sufficient RO		☐ Corridor Preservation Plan☐ Site Access Improvements☐ Substandard Road Improveme☐ Other		
Keysville Rd.	County Collector - Rural	2 Lanes ⊠ Substandard Road □ Sufficient ROW Width		☐ Site Acc	r Preservation Plan ess Improvements ndard Road Improvements	
	Choose an item.	Choose an item. Lanes ☐ Substandard Road ☐ Sufficient ROW Width		 □ Corridor Preservation Plan □ Site Access Improvements □ Substandard Road Improvements □ Other 		
	Choose an item.	Choose an item. Lanes □Substandard Road □Sufficient ROW Width		☐ Site Acc	r Preservation Plan ess Improvements ndard Road Improvements	
Project Trip Generation	Not applicable	for this request				
Project Trip Generation		· ·				
	Average Annu	al Daily Trips	A.M. Peak Ho	ur Trips	P.M. Peak Hour Trips	
Existing						
Proposed						
Difference (+/-)						
***************************************			ام محمد ما في الحم	•		

^{*}Trips reported are based on net new external trips unless otherwise noted.

Connectivity and Cross Access ☐ Not applicable for this request					
Project Boundary	Primary Access	Additional Connectivity/Access	Cross Access	Finding	
North		None	None	Meets LDC	
South	Х	Vehicular & Pedestrian	None	Meets LDC	
East		None	None	Meets LDC	
West Vehicular & Pedestrian None Meets LDC					
Notes: Lupton Pl. is a Shared Access Facility.					

Design Exception/Administrative Variance ⊠ N	lot applicable for this request	
Road Name/Nature of Request	Туре	Finding
Notes:		

Transportation Comment Sheet

4.0 Additional Site Information & Agency Comme	nts Summary		
Transportation	Objections	Conditions Requested	Additional Information/Comments
☐ Design Exception/Adm. Variance Requested☐ Off-Site Improvements Provided	☐ Yes ☐N/A ⊠ No	⊠ Yes □ No	

CURRENTLY APPROVED

OF

MEETING OF: Board of County Commissioners

MEETING DATE: August 26, 1986 PETITION NUMBER: RZ 86-0113 PD-MU

APPROVAL

DATE TYPED: October 18, 1989

- The developer shall dedicate, prior to the issuance of Zoning Compliance Permits, an additional 63 feet of right-of-way along the north side of Keysville Road, thereby providing part of the 176 feet of total rightof-way needed ultimately to accommodate a symmetrical 4-lane divided rural roadway section.
- Driveway radii shall be a minimum of 25 feet to accommodate passenger vehicles.
- The developer may be required to either (a) install fire hydrants, and/or (b) prepare a Fire Protection Plan.
 - a. If (a) is required by the Fire Department, the developer shall install at the developer's expense, prior to issuance of Certificates of Occupancy, fire hydrants and, if necessary, water lines of a size necessary to meet minimum fire flow and pressure requirements to provide adequate water resources for firefighting. The location of the hydrants and water lines shall be subject to approval of the County Fire Department and the County Water and Wastewater Utilities accordingly. The installation of the hydrants and water lines shall be subject to approval of the County Department of Water and Wastewater Utilities accordingly and prior to the issuance of Certificates of Occupancy.
 - o. If (b) is required by the Fire Department, the developer shall prepare a Fire Protection Plan for the site and development thereof. The Plan shall be submitted to the County Development Review Department prior to Detailed Site Plan approval/Final Site Plan approval along with evidence of approval, from the County Fire Department of the Plan as submitted.
- The restaurant access shall be located internal to the project and the restaurant must be screened from the road.
- No signs for the restaurant shall be permitted on Keysville Road.
- 6. The proposed shops shall be limited to shops of a craft nature such as ceramics, basket weaving, glass blowing and the like. The shops hours of operation shall be limited to the hours the Ranch's recreational facilities are in use or to those times when bona fide reservations for the use of the Ranch's recreational facilities have been made.
- No signs for the shops shall be permitted along Keysville Road.
- The shops shall be located internal to the project and be screened from the road.
- 9. Prior to the approval of the Detailed Site Plan, the applicant must have resolved the alleged violation of the Hillsborough County Environmental Protection Act, Chapter 84-446 and provide proof thereof to the Department of Development Review.

OF

MEETING OF: Board of County Commissioners MEETING DATE: August 26, 1986

MEETING DATE: August 26, 1986
PETITION NUMBER: RZ 86-0113 PD-MU
DATE TYPED: October 18, 1989

.

APPROVAL

- 10. The developer shall provide, at the request of the County, external sidewalks, along Keysville Road. The exact location of said sidewalks shall be determined by the County Department of Development Review during the Detailed Site Plan approval.
- 11. Lupton River as shown on the site plan must pass the 50 year conveyance with one foot of freeboard without increasing high water or velocities if any land alteration occurs along the river.
- 12. All parking for any of the facilities within the Ranch shall be limited to Parking Areas A or B as shown on the Site Plan.
- 13. Applicant shall retain the natural wooded area located on Keysville Road, East of the main entrance as a buffer for the restaurant use.

HILLSBOROUGH COUNTY. FLORIDA
ZONING REQUEST: PD-MU
PETITION FILE NUMBER: 86-113
ZHM HEARING DATE: June 26, 1986 & July 17,1986
BOCC MEETING DATE: August 26, 1986
This is to certify that this Site Development Plan has been reviewed by the Board of County Commissioners and the following action taken:
X APPROVED WITH CONDITIONS AS NOTED: and attached to certified site plan. (typed 10-18-1989)
DATE CHARMAN, ADAAD OF COUNTY. CHARMAN, ADAAD OF COUNTY. CLERKON CHARMAN.
1-8-90 Judith M. Michols ATTESTED TO BY: DEPUTY CLERK,

NOTE: CORRECTIONS TO CONDITIONS TYPED NOVEMBER 26, 1986 AND CERTIFIED 12-1-86.

Braso of county commissioners Helderelli County, Robeda Docoment No. 22-362

BOARD OF COUNTY COMMISSIONERS HILLSBOROUGH COUNTY, FLORIDA

Office of the County Administrator

Larry J. Brown County Administrator



P.O. Box 1110 Tampa, Florida 33601

Revised General Site Plan Review Form Subject: Review of Revised General Site Plan for compliance with final conditions of approval. 86-113 Petition No. Approval Date: Applicant: 🗷 Conditions to be reviewed at Detailed Site Plan stage: 2) Conditions to be reviewed at Preliminary Plat stage: 3) Conditions to be reviewed at Construction/Site Development Review stage: 4) Conditions to be reviewed at Final Plat stage: 5) Conditions to be reviewed prior to the issuance of Building/ Zoning Compliance Permits: Conditions to be reviewed prior to the issuance of Certificates of Occupancy/Zoning Compliance: 6) Note(s): (110

An Affirmative Action/Equal Opportunity Employer

AGENCY COMMNENTS

AGENCY REVIEW COMMENT SHEET

REVIE	ning Technician, Development Services Department WER: James Ratliff, AICP, PTP NING AREA: ER	DATE: 8/22/2021 AGENCY/DEPT: Transportation PETITION NO.: PD 21-0696
	This agency has no comments.	
	This agency has no objection.	
X	This agency has no objection, subject to the listed or attached	conditions.
	This agency objects for the reasons set forth below.	

CONDITIONS OF APPROVAL

1. Notwithstanding anything shown on the PD site plan or herein these conditions to the contrary, access from folio 93282.0150 to Lupton Pl. may be permitted (as further described in the zoning conditions for PD 21-0422, as may be amended).

PROJECT SUMMARY AND ANALYSIS

The applicant is requesting a Minor Modification (PRS) to rezone a +/- 1.02 ac. parcel, in order to remove the parcel from proposed Planned Development (PD) #21-0422 and leave it within the current PD 86-0113. It is unclear to staff why a zoning is necessary to "leave the parcel's zoning as it currently stands"; however, is appears that the is to reflect removal of the portions of much larger portions of the existing PD which are being added to new PD 21-0422. Entitlements and project impacts were analyzed as a part of the original rezoning for this PD 86-0113, as well as the new proposed PD 21-0422. As this request will have no impact on the remaining project entitlements, Transportation Review Section staff has no objection to this request subject to the new condition proposed hereinabove.

TRANSPORTATION INFRASTRUCTURE SERVING THE SITE

Lupton Pl. is a 2-lane, undivided, privately maintained, substandard, local roadway characterized by 10-foot wide travel lanes. The road does not lie within a defined right-of-way per say, and there are multiple properties which have easement access over the roadway. There are no sidewalks or bicycle facilities along Lupton Pl.

Keysville Rd. is a 2-lane, undivided, publicly maintained, substandard, collector roadway characterized by +/- 22 feet of pavement in average condition. Along the project frontage, the roadway lies within a +/- 52-foot wide right-of-way. There are no sidewalks or bicycle facilities along Keysville Rd. in the vicinity of the proposed project.

SITE ACCESS AND CONNECTIVITY

Access to the remnant parcel (folio 93282.0150 which is the subject of this PD) will remain from Keysville Rd. in the near term. PD 21-0422 has provisions for connections from the subject parcel to Lupton Pl. (a private roadway traversing the PD), which itself connects to Keysville Rd. Cross-access is not required, consistent with Section 6.04.03.Q. of the LDC; however, Transportation Review Section staff is requiring Lupton Pl. roadway be designated as a Shared Access Facility in order to allow the subject folio, currently owned by Tampa Bay Water, to connect to Lupton Pl. in the event the utility uses are discontinued and the

site redevelops. This is due to the fact that Lupton Pl. and the driveway serving that site do not meet minimum spacing standards.

ROADWAY LEVEL OF SERVICE (LOS) INFORMATION

Data from the Hillsborough County 2020 Level of Service (LOS) Report for the adjacent roadway segment is reported below. Lupton Pl. is not a regulated roadway. As such, LOS information for that facility cannot be provided.

Roadway	From	То	LOS Standard	Peak Hour Directional LOS
Keysville Rd.	CR 39	Lithia Pinecrest Rd.	С	С

Source: Hillsborough County 2020 Level of Service Report.

Transportation Comment Sheet

3.0 TRANSPORTATION SUMMARY (FULL TRANSPORTATION REPORT IN SECTION 9 OF STAFF REPORT)

					<u>-</u>
Adjoining Roadways (c	• • • •				
Road Name	Classification	Current Condit	ions	Select Fut	ure Improvements
Lupton Pl.	Private Local - Rural	2 Lanes ⊠ Substandard □Sufficient RO		 □ Corridor Preservation Plan □ Site Access Improvements □ Substandard Road Improvements □ Other 	
Keysville Rd.	County Collector - Rural	2 Lanes ⊠ Substandard Road □ Sufficient ROW Width		☐ Site Acc	r Preservation Plan ess Improvements ndard Road Improvements
	Choose an item.	Choose an item. Lanes ☐ Substandard Road ☐ Sufficient ROW Width		 □ Corridor Preservation Plan □ Site Access Improvements □ Substandard Road Improvements □ Other 	
	Choose an item.	Choose an item. □Substandard □Sufficient RO	Road	☐ Site Acc	r Preservation Plan ess Improvements ndard Road Improvements
Project Trip Generation	Not applicable	for this request			
Project Trip Generation		· ·	A 44 D 1 11		
	Average Annu	ai Daily Trips	A.M. Peak Ho	ur Trips	P.M. Peak Hour Trips
Existing					
Proposed					
Difference (+/-)					
*************************			المصادمين والمائين بيناه والموا		<u> </u>

^{*}Trips reported are based on net new external trips unless otherwise noted.

Connectivity and Cross Access ☐ Not applicable for this request				
Project Boundary	Primary Access	Additional Connectivity/Access	Cross Access	Finding
North		None	None	Meets LDC
South	Х	Vehicular & Pedestrian	None	Meets LDC
East		None	None	Meets LDC
West		Vehicular & Pedestrian	None	Meets LDC
Notes: Lupton Pl. is a Shared Access Facility.				

Design Exception/Administrative Variance ⊠ N	lot applicable for this request	
Road Name/Nature of Request	Туре	Finding
Notes:		

Transportation Comment Sheet

4.0 Additional Site Information & Agency Comme	nts Summary		
Transportation	Objections	Conditions Requested	Additional Information/Comments
☐ Design Exception/Adm. Variance Requested☐ Off-Site Improvements Provided	☐ Yes ☐N/A ⊠ No	⊠ Yes □ No	

COMMISSION

Mariella Smith CHAIR
Pat Kemp VICE-CHAIR
Harry Cohen
Ken Hagan
Gwendolyn "Gwen" W. Myers
Kimberly Overman
Stacy White

WETLANDS PRESENT

SITE INSPECTION DATE

WETLAND LINE VALIDITY

WETLANDS VERIFICATION (AERIAL PHOTO,



DIRECTORS

Janet L. Dougherty EXECUTIVE DIRECTOR Elaine S. DeLeeuw ADMIN DIVISION
Sam Elrabi, P.E. WATER DIVISION
Rick Muratti, Esq. LEGAL DEPT
Andy Schipfer, P.E. WETLANDS DIVISION
Steffanie L. Wickham WASTE DIVISION
Sterlin Woodard, P.E. AIR DIVISION

AGENCY COMMENT SHEET

REZONING		
HEARING DATE: July 20, 2021 PETITION NO.: PRS 21-0696 EPC REVIEWER: Kelly M. Holland CONTACT INFORMATION: (813) 627-2600 X 1222 EMAIL: hollandk@epchc.org	COMMENT DATE: July 15, 2021 PROPERTY ADDRESS: 610 East Keysville Road, Plant City FOLIO #: 0932820150 STR: 09-30S-22E	
REQUESTED ZONING:		
FINDINGS		

SOILS SURVEY, EPC FILES)

The EPC Wetlands Division has reviewed the proposed rezoning. In the site plan's current configuration, a resubmittal is not necessary. If the zoning proposal changes and/or the site plans are altered, EPC staff will need to review the zoning again. This project as submitted is conceptually justified to move forward through the zoning review process as long as the following conditions are included:

YES

July 15, 2021

Along the northern edge of the property

- Approval of this zoning petition by Hillsborough County does not constitute a guarantee that the
 Environmental Protection Commission of Hillsborough County (EPC) approvals/permits
 necessary for the development as proposed will be issued, does not itself serve to justify any
 impact to wetlands, and does not grant any implied or vested right to environmental approvals.
- The construction and location of any proposed wetland impacts are not approved by this correspondence, but shall be reviewed by EPC staff under separate application pursuant to the EPC Wetlands rule detailed in Chapter 1-11, Rules of the EPC, (Chapter 1-11) to determine whether such impacts are necessary to accomplish reasonable use of the subject property.
- Prior to the issuance of any building or land alteration permits or other development, the approved wetland / other surface water (OSW) line must be incorporated into the site plan. The wetland/ OSW line must appear on all site plans, labeled as "EPC Wetland Line", and the wetland

must be labeled as "Wetland Conservation Area" pursuant to the Hillsborough County Land Development Code (LDC).

• Final design of buildings, stormwater retention areas, and ingress/egresses are subject to change pending formal agency jurisdictional determinations of wetland and other surface water boundaries and approval by the appropriate regulatory agencies.

INFORMATIONAL COMMENTS:

The following specific comments are made for informational purposes only and to provide guidance as to the EPC review process. However, future EPC staff review is not limited to the following, regardless of the obviousness of the concern as raised by the general site plan and EPC staff may identify other legitimate concerns at any time prior to final project approval.

- The subject property contains wetland/OSW areas, which have not been delineated. Knowledge of the actual extent of the wetland and OSW are necessary in order to verify the avoidance of wetland impacts pursuant to Chapter 1-11. Prior to the issuance of any building or land alteration permits or other development, the wetlands/OSWs must be field delineated in their entirety by EPC staff or Southwest Florida Water Management District staff (SWFWMD) and the wetland line surveyed. Once delineated, surveys must be submitted for review and formal approval by EPC staff.
- Chapter 1-11, prohibits wetland impacts unless they are necessary for reasonable use of the property. Staff of the EPC recommends that this requirement be taken into account during the earliest stages of site design so that wetland impacts are avoided or minimized to the greatest extent possible. The size, location, and configuration of the wetlands may result in requirements to reduce or reconfigure the improvements depicted on the plan.
- The Hillsborough County Land Development Code (LDC) defines wetlands and other surface
 waters as Environmentally Sensitive Areas. Pursuant to the LDC, wetlands and other surface waters
 are further defined as Conservation Areas or Preservation Areas and these areas must be designated
 as such on all development plans and plats. A minimum setback must be maintained around the
 Conservation/Preservation Area and the setback line must also be shown on all future plan
 submittals.
- Any activity interfering with the integrity of wetland(s) or other surface water(s), such as clearing, excavating, draining or filling, without written authorization from the Executive Director of the EPC or authorized agent, pursuant to Section 1-11.07, would be a violation of Section 17 of the Environmental Protection Act of Hillsborough County, Chapter 84-446, and of Chapter 1-11.

kmh / app

ec: File 72502

WATER RESOURCE SERVICES REZONING REVIEW COMMENT SHEET: WATER & WASTEWATER

PETIT	TION NO.: PD21-0696 REVIEWED BY: Randy Rochelle DATE: 5/21/2021
FOLIC	O NO.: 93282.0150
\boxtimes	This agency would ☐ (support), ☒ (conditionally support) the proposal. WATER
	WATER
	The property lies within theWater Service Area. The applicant should contact the provider to determine the availability of water service.
	No Hillsborough County water line of adequate capacity is presently available.
	A inch water main exists (adjacent to the site), (approximately feet from the site)
	Water distribution improvements may be needed prior to connection to the County's water system.
	No CIP water line is planned that may provide service to the proposed development.
	The nearest CIP water main (inches), will be located [(adjacent to the site), [(feet from the site at). Expected completion date is
	WASTEWATER
	The property lies within the Wastewater Service Area. The applicant should contact the provider to determine the availability of wastewater service.
	No Hillsborough County wastewater line of adequate capacity is presently available.
	A inch wastewater force main exists (adjacent to the site), (approximately feet from the site)
	Wastewater distribution improvements may be needed prior to connection to the County's wastewater system.
	No CIP wastewater line is planned that may provide service to the proposed development.
	The nearest CIP wastewater main (inches), will be located \square (adjacent to the site), \square (feet from the site at). Expected completion date is
COMM	Area, therefore no County water and/or wastewater service lines are avalilabe to serve the subject property. This comment sheet does not guarantee water service or a point of connection. Developer is responsible for submitting a utility service request at the time of development plan review and will be responsible for any on-site improvements as well as possible off-site improvements.